

INTER-OFFICE MEMO

Regular Council - Land Use B.5 7922-0238-00 Monday, May 6, 2024 Replacement Page

TO:

City Clerk, Legislative Services Division

FROM:

Chief Development Approvals Officer, Planning & Development Department

DATE:

May 6, 2024

FILE:

7922-0238-00

RE:

Agenda Item B.5 May 6, 2024 Regular Council - (Land Use)

Development Application No. 7922-0238-00 Replacement Pages for the Planning Report

Development Application No. 7922-0238-00 is on the agenda for consideration by Council at May 6, 2024 Regular Council – Land Use Meeting under Item B.5.

After finalizing the Planning Report for the May 6, 2024 Regular Council – Land Use Agenda, an error was noticed in the Trees section that references requirements for trees in streamside protection areas. There are no trees in streamside protection areas in this application. References to these requirements have been removed for clarity.

Page 12 of the Planning Report has been updated to reflect this change.

The replacement page for the Planning Report is attached to this memorandum.

Ron Gill

Chief Development Approvals Officer Planning & Development Department

Attachment - 7922-0238-00- Page 12 Replacement Page

c.c. - City Manager

Page 12

- The Arborist Assessment states that there are a total of 18 mature trees on the site, excluding Alder and Cottonwood trees. Seven (7) existing trees, approximately 28% of the total trees on the site, are Alder and Cottonwood trees.
- The applicant proposes to retain 9 trees as part of this development proposal. The proposed tree retention was assessed taking into consideration the location of services, building footprints, road dedication and proposed lot grading.
- For those trees that cannot be retained, the applicant will be required to plant trees on a 1 to 1 replacement ratio for Alder and Cottonwood trees that are outside the streamside protection area, and a 2 to 1 replacement ratio for all other trees, including Alder and Cottonwood that are within a streamside protection area. This will require a proposed total of 25 replacement trees on the site. The applicant is proposing 28 replacement trees, exceeding City requirements.
- The new trees on the site will consist of a variety of trees including Red Rocket Maple, Incense Cedar, Rising Sun Redbud, Weeping Nootka Cypress, Cornelian Cherry, Presidential Gold Gingko, Royal Star Magnolia, Vanessa Persian Ironwood, Shore Pine, Trembling Aspen.
- In summary, a total of 37 trees are proposed to be retained or replaced on the site.
- The proposed tree retention and replacement strategy will be refined as the applicant works through the detailed design process.

INFORMATION ATTACHED TO THIS REPORT

The following information is attached to this Report:

Appendix I. Survey Plan, Proposed Subdivision Layout, Site Plan, Building Elevations,

Landscape Plans and Perspective

Appendix II. Engineering Summary

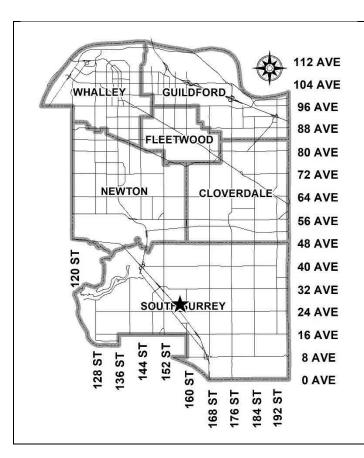
Appendix III. School District Comments

Appendix IV. Summary of Tree Survey, Tree Preservation and Tree Plans

Appendix V. Development Variance Permit No. 7922-0238-00

approved by Shawn Low

Don Luymes General Manager Planning and Development



City of Surrey PLANNING & DEVELOPMENT REPORT Application No.: 7922-0238-00

Planning Report Date: May 6, 2024

PROPOSAL:

• **Rezoning** from RH to RM-30

• Development Permit

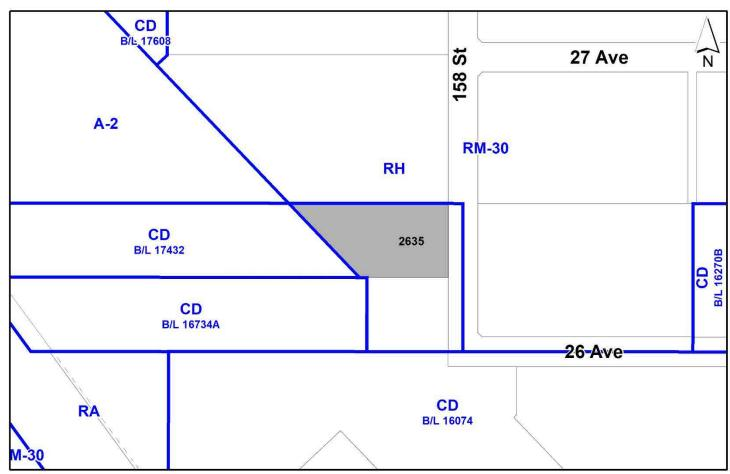
• Development Variance Permit

to permit the development of 21 townhouse units.

LOCATION: 2635 - 158 Street

ZONING: RH
OCP DESIGNATION: Urban

NCP DESIGNATION: 20-30 upa Medium-High Density



RECOMMENDATION SUMMARY

- Rezoning By-law to proceed to Public Notification. If supported the By-law will be brought forward for First, Second and Third Reading.
- Approval to draft Development Permit for Form and Character.
- Approval for Development Variance Permit to proceed to Public Notification.

DEVIATION FROM PLANS, POLICIES OR REGULATIONS

• Seeking variances to the setbacks of the Multiple Residential 30 Zone (RM-30).

RATIONALE OF RECOMMENDATION

- The proposal complies with the Urban designation in the Official Community Plan (OCP).
- In accordance with changes to the Local Government Act, Section 464, under Bill 44 (2023) a Public Hearing is not required for the subject rezoning application as the proposed rezoning is consistent with the Official Community Plan (OCP). As such, Council is requested to endorse the Public Notification to proceed for the proposed Rezoning By-law. The Rezoning By-law will be presented to Council for consideration of First, Second, and Third Reading, after the required Public Notification is complete, with all comments received from the Public Notification presented to Council prior to consideration of the By-law readings.
- The proposal complies with the 20-30 upa Medium-High Density designation in the Morgan Heights Neighbourhood Concept Plan (NCP)
- The proposal complies with the General Urban designation in the Metro Vancouver Regional Growth Strategy (RGS).
- The proposed density and building form are appropriate for this part of Morgan Heights.
- The proposed setbacks achieve a more urban, pedestrian streetscape in compliance with the Morgan Heights Neighbourhood Concept Plan (NCP) and in accordance with the Development Permit (Form and Character) design guidelines in the OCP. The application proposes reduced side yard setbacks at the north and south property lines, which are appropriate given the context adjacent to a driveway on the site to the north and to an anticipated future townhouse development to the south. The proposed 3 metre setbacks allow sufficient space for pedestrian pathways between the property line and building face along both the north and south property lines.
- The proposed development achieves an attractive architectural built form, which utilizes high quality, natural materials and contemporary lines. The street interface has been designed to a high quality to achieve a positive urban experience between the proposed buildings and the public realm.

RECOMMENDATION

The Planning & Development Department recommends that:

- 1. Council endorse the Public Notification to proceed for a By-law to rezone the subject site from "Half-Acre Residential Zone (RH)" to "Multiple Residential 30 Zone (RM-30)".
- 2. Council authorize staff to draft Development Permit No. 7922-0238-00 generally in accordance with the attached drawings (Appendix I).
- 3. Council approve Development Variance Permit No. 7922-0238-00 (Appendix IV) varying the following, to proceed to Public Notification:
 - (a) to reduce the minimum north side yard setback of the RM-30 Zone for Building 1 from 6.0 metres to 3.0 metres to building face at the ground floor level and from 6.0 metres to 2.24 metres to building face at the 2nd and 3rd floor levels;
 - (b) to reduce the minimum east front yard setback of the RM-30 Zone for Building 1 at 2nd and 3rd floor levels from 4.5 metres to 3.59 metres to building face and to 3.43 metres for the canopy; and
 - (c) to reduce the minimum south side yard setback of the RM-30 Zone for Building 2 from 6.0 metres to 3.0 metres to building face at the ground floor level and from 6.0 metres to 2.39 metres to building face at the 2nd and 3rd floor levels.
- 4. Council instruct staff to resolve the following issues prior to final adoption:
 - (a) ensure that all engineering requirements and issues including restrictive covenants, dedications, and rights-of-way where necessary, are addressed to the satisfaction of the General Manager, Engineering;
 - (b) Approval from the Ministry of Transportation & Infrastructure;
 - (c) Confirmation that the proposed development will fall outside electromagnetic field impacts from the adjacent BC Hydro transmission tower Right-of-Way, to the satisfaction of BC Hydro;
 - (d) resolution of all urban design issues to the satisfaction of the Planning and Development Department;
 - (e) submission of a finalized landscaping plan and landscaping cost estimate to the specifications and satisfaction of the Planning and Development Department;
 - (f) submission of a finalized tree survey and a statement regarding tree preservation to the satisfaction of the City Landscape Architect;
 - (g) the applicant satisfy the deficiency in tree replacement on the site, to the satisfaction of the Planning and Development Department;
 - (h) demolition of existing buildings and structures to the satisfaction of the Planning and Development Department;

- (i) registration of a Section 219 Restrictive Covenant to specifically identify the allowable tandem parking arrangement and to prohibit the conversion of the tandem parking spaces into livable space; and
- (j) Registration of a Section 219 Restrictive Covenant to adequately address the City's needs with respect to public art, to the satisfaction of the General Manager Parks, Recreation and Culture and with respect to the City's Affordable Housing Strategy and Tier 1 Capital Project CACs, to the satisfaction of the General Manager, Planning & Development Services.

SITE CONTEXT & BACKGROUND

Direction	Existing Use	OCP/NCP Designation	Existing Zone
Subject Site	Single Family Residence	Urban/20-30 upa Medium-High Density	RH
North:	Townhouse	Urban/20-30 upa Medium-High Density	RM-30
East (Across 158 Street):	Townhouse	Urban/20-30 upa Medium-High Density	RM-30
South:	Single Family Residence	Urban/20-30 upa Medium-High Density	RH
West (Across BC	Office	Mixed Employment/ Business Park/Light	CD Bylaw No.
Hydro ROW):	Building	Industrial (Highway 99 Corridor LAP)	17432

Context & Background

- The 4,287 square metre site is zoned "Half-Acre Residential (RH) Zone", designated Urban in the OCP, and designated "20-30 u.p.a Medium-High Density" in the Morgan Heights Neighbourhood Concept Plan.
- The subject property was created as a remnant lot and rezoned from "One-Acre Residential (RA) Zone" to "Half-Acre Residential (RH) Zone" under Development Application No. 7911-0051-00, which subdivided the parent parcel to redevelop the portion to the west of the BC Hydro Right of Way as an office building under the Business Park/Light Industrial designation in the Highway 99 Corridor Local Area Plan.

DEVELOPMENT PROPOSAL

Planning Considerations

• The applicant is proposing to rezone the site from "Half-Acre Residential (RH) Zone" to the "Multiple Residential 30 Zone (RM-30)" to accommodate the proposed 21-unit townhouse development. A Development Permit for Form & Character is also required for the development.

• The proposal complies with the "20-30 u.p.a Medium-High Density" designation in the Morgan Heights Neighbourhood Concept Plan".

	Proposed
Lot Area	
Gross Site Area:	o.43 hectares
Road Dedication:	n/a
Net Site Area:	o.43 hectares
Number of Lots:	1
Building Height:	3 storeys
Unit Density:	49 uph (20 upa)
Floor Area Ratio (FAR):	0.73
Floor Area	
Residential:	3,139 square metres
Residential Units:	
3-Bedroom:	2
4-Bedroom:	19
Total:	21

Referrals

Engineering: The Engineering Department has no objection to the project subject

to the completion of Engineering servicing requirements as outlined

in Appendix II.

School District: The School District has advised that there will be approximately 18

school-age children generated by this development, of which the School District has provided the following expected student

enrollment.

10 students at Sunnyside Elementary School

5 students at Grandview Heights Secondary School

(Appendix III)

Note that the number of school-age children is greater than the expected enrollment due to students attending private schools,

home school or different school districts.

The applicant has advised that the dwelling units in this project are

expected to be constructed and ready for occupancy by late 2025.

Parks, Recreation &

Culture:

No concerns.

The closest active park with playground and natural area is Oliver

Park and is approximately 330 metres away.

Ministry of Transportation & Infrastructure (MOTI):

Preliminary Approval is granted for the rezoning for one year

pursuant to section 52(3)(a) of the *Transportation Act*.

Surrey Fire Department: No concerns.

BC Hydro: BC Hydro has no objection in principle to the proposed

development. The applicant will be required to submit detailed

drawings to the satisfaction of BC Hydro confirming no

electromagnetic field impacts on the proposed development. This will be required prior to the application being considered for Final

Adoption of the associated Rezoning By-law.

Additional changes to the applicant's proposal may be required should BC Hydro provide any comment that necessitates a change

to the proposal.

Transportation Considerations

- Vehicular access to the site will be from a driveway on 158 Street to the east located near the south property line. In order to minimize driveways onto 158 Street, and due to the proximity to the intersection with 26 Avenue, a shared access easement will be registered granting shared access to the abutting parcel to the south (2609 158 Street) when it redevelops.
- There are no road dedication requirements associated with this development application. Road dedication requirements were satisfied under Development Application No. 7911-0051-00, which previously subdivided the parent parcel to redevelop the western portion of the site (west side of the BC Hydro Right of Way) as an office building under the Business Park/Light Industrial designation in the Highway 99 Corridor Local Area Plan.
- The closest bus stop is on 160 Street, approximately 450 metres walking distance from the subject site, which is served by the 363 Southpoint/Peace Arch Hospital and 354 White Rock South/Bridgeport Station routes.
- The development will provide an extension of the existing multi-use pathway, to be located within the BC Hydro right-of-way along the west side of the site, and future residents of the townhouse site will have direct access to the pathway. The existing constructed portions of the pathway extend north beyond 28 Avenue.

Sustainability Considerations

• The applicant has met all of the typical sustainable development criteria, as indicated in the Sustainable Development Checklist.

POLICY & BY-LAW CONSIDERATIONS

Regional Growth Strategy

• The proposal complies with the General Urban designation in the Metro Vancouver Regional Growth Strategy (RGS).

Official Community Plan

Land Use Designation

• The proposal complies with the Urban designation in the Official Community Plan (OCP).

Secondary Plans

Land Use Designation

• The proposal complies with the 20-30 upa Medium-High Density designation in the Morgan Heights Neighbourhood Concept Plan (NCP)

Zoning By-law

- The applicant proposes to rezone the subject site from "Half-Acre Residential Zone (RH)" to "Multiple Residential 30 Zone (RM-30)".
- The table below provides an analysis of the development proposal in relation to the requirements of the Zoning By-law, including the "Multiple Residential 30 Zone (RM-30)" and parking requirements.

RM-30 Zone (Part 22)	Permitted and/or Required	Proposed
Unit Density:	75 UPH	49 UPH
Floor Area Ratio:	1.00 FAR	o.73 FAR
Lot Coverage:	45%	32%
Yards and Setbacks		
Front:	4.5 metres	4.5 metres
Rear:	6.0 metres	6.0 metres
Side Yard:	6.0 metres	3.0 metres (DVP)
Street Side Yard/Side Yard on Flanking Lane:	4.5 metres	6.0 metres
Height of Buildings		
Principal buildings:	13 metres	13 metres
Accessory buildings:	4.5 metres	4.5 metres
Indoor Amenity buildings:	11 metres	11 metres
Amenity Space		
Indoor Amenity:	63 m²	The proposed 63 m ² meets the Zoning By-law requirement.
Outdoor Amenity:	90 m²	The proposed 90 m ² meets the Zoning By-law requirement.
Parking (Part 5)	Required	Proposed
Number of Stalls		
Residential:	42	42
Residential Visitor:	4	4
Total:	6	6
Tandem (%):	Max 50%	19%

RM-30 Zone (Part 22)	Permitted and/or Required	Proposed
Bicycle Spaces		
Residential Visitor:	6	6

Setback Variances

- The applicant is requesting the following variances:
 - (a) to reduce the minimum north side yard setback of the RM-30 Zone for Building 1 from 6.0 metres to 3.0 metres to building face at the ground floor level and from 6.0 metres to 2.24 metres to building face at the 2nd and 3rd floor levels;
 - (b) to reduce the minimum east front yard setback of the RM-30 Zone for Building 1 at 2nd and 3rd floor levels from 4.5 metres to 3.59 metres to building face and to 3.43 metres for the canopy; and
 - (c) to reduce the minimum south side yard setback of the RM-30 Zone for Building 2 from 6.0 metres to 3.0 metres to building face at the ground floor level and from 6.0 metres to 2.39 metres to building face at the 2nd and 3rd floor levels.
- The proposed setbacks achieve a more urban, pedestrian streetscape in compliance with the Morgan Heights Neighbourhood Concept Plan (NCP) and in accordance with the Development Permit (Form and Character) design guidelines in the OCP.
- The reduced side yard setbacks at the north and south property lines are appropriate given the context adjacent to a driveway on the site to the north and to an anticipated future townhouse development to the south.
- The additional setbacks at the 2nd and 3rd floor levels achieve a more contemporary design with enhanced articulation of the exterior façade, adding visual interest to the buildings, and achieve more efficient floor plans.
- The proposed setbacks allow sufficient space for pedestrian pathways between the property line and building face along both the north and south property lines.
- Staff support the requested variances to proceed for consideration.

Capital Projects Community Amenity Contributions (CACs)

• On December 16, 2019, Council approved the City's Community Amenity Contribution and Density Bonus Program Update (Corporate Report No. R224; 2019). The intent of that report was to introduce a new City-wide Community Amenity Contribution (CAC) and updated Density Bonus Policy to offset the impacts of growth from development and to provide additional funding for community capital projects identified in the City's Annual Five-Year Capital Financial Plan. A fee update has been approved in April 2023, under Corporate Report No.R037;2023.

- The proposed development will be subject to the Tier 1 Capital Plan Project CACs. The contribution will be payable at the rate applicable at the time of Building Permit issuance. The current rate is \$2,227.85 per new unit.
- The proposed development will not be subject to the Tier 2 Capital Plan Project CACs as the proposal complies with the densities in the OCP and Secondary Plan designations.

Affordable Housing Strategy

- On April 9, 2018, Council approved the City's Affordable Housing Strategy (Corporate Report No. Ro66; 2018) requiring that all new rezoning applications for residential development contribute \$1,113.92 per new unit to support the development of new affordable housing. The funds collected through the Affordable Housing Contribution will be used to purchase land for new affordable rental housing projects.
- The applicant will be required to register a Section 219 Restrictive Covenant to address the City's needs with respect to the City's Affordable Housing Strategy.

Public Art Policy

- The applicant will be required to provide public art or register a Restrictive Covenant agreeing to provide cash-in-lieu, at a rate of 0.5% of construction value, to adequately address the City's needs with respect to public art, in accordance with the City's Public Art Policy requirements.
- A cash-in-lieu payment, at a rate of 0.5% of construction value, would be applicable at the time of Building Permit issuance.

PUBLIC ENGAGEMENT

 Pre-notification letters were sent on March 23, 2023, and the Development Proposal Signs were installed on November 29, 2022. Staff received no responses concerned with the proposed development.

DEVELOPMENT PERMITS

Form and Character Development Permit Requirement

- The proposed development generally complies with the Form and Character Development Permit guidelines in the OCP and the urban design guidelines in the Morgan Heights Neighbourhood Concept Plan (NCP).
- The application proposes 21 townhouse units in 4 buildings with a mix of three- and fourbedroom unit types plus a separate amenity building. Each building contains between 4 to 7 dwelling units.
- The total building floor area proposed is 3,139 square metres representing a net FAR of 0.73. and a unit density of 49 units per hectare (20 units per acre). Both the FAR and the unit density comply with the provisions identified in the RM-30 Zone.

- Most units contain 2-car side-by-side garages, except for Building 3, which includes 4 units with tandem parking garages. The proposed parking arrangement is within the allowable limit of up to 50% tandem parking units under the provisions of the RM-30 Zone.
- A total of 4 visitor parking spaces are provided, which meets the requirements of Part 5 Off-Street Parking and Loading/Unloading of the Zoning By-law.
- A reciprocal access agreement will be registered to allow for future shared driveway access for the abutting lot to the south at 2609 158 Street.
- Pedestrian connections are proposed along the north and south property lines. Units in Building 4 along the north walkway are proposed to have front yards onto the walkway and habitable ground floor rooms to address CPTED concerns and provide surveillance of the walkway. The shorter walkway along the south property line connects from the driveway entrance to the future multi-use pathway within the BC Hydro right-of-way.
- Building materials consist of aluminum composite panel, hardie panel siding and hardie board and batten siding in white, grey and brown tones.

Landscaping

- The street fronting units along 158 Street will have front yard landscaping and patios, with trees planted at each unit, to provide an attractive public realm interface.
- Decorative paving is proposed as well as additional landscaping at the driveway entrance to the site.
- All non-hard surfaces are proposed to be covered by vegetation to maximize biodiversity, and substantial landscaping will be planted along the front yard patios of Buildings 1 and 4, and around the rear yards of Buildings 2 and 3. A 1.0 metre wide landscape buffer will be planted along the north and south property lines.
- The planting design includes a large variety of trees and shrubs. Tree species include: Red Rocket Maple, Incense Cedar, Rising Sun Redbud, Weeping Nootka Cypress, Cornelian Cherry, Presidential Gold Gingko, Royal Star Magnolia, Vanessa Persian Ironwood, Shore Pine, Trembling Aspen.
- There are 9 existing trees that are proposed for retention, which includes two on-site and one off-site tree along the south property line and all City trees along 158 Street.

Amenity Space

• Based on Zoning By-law requirements for amenity space, a minimum of 63 square metres of indoor amenity space and 90 square metres of outdoor amenity spaces are required to be provided for the proposed development. The applicant has provided these requirements.

Indoor Amenity

- The indoor amenity space will be located in the northwest corner in a separate building located at the rear of the property, between Building 4 and the BC Hydro right-of-way adjacent to the proposed multi-use pathway.
- The indoor amenity building will be accessible from the main drive aisle and from a pathway running along the north property line adjacent to Buildings 1 and 4.

Outdoor Amenity

• The outdoor amenity space will be located in the north-west corner of the site, adjacent to the indoor amenity building. The amenity area will include planted trees, paved surfaces, a picnic table and benches, bike racks adjacent to the multi-use pathway, and a children's play area with a wood fibre play surface and playground equipment.

TREES

• Francis Klimo, ISA Certified Arborist of Klimo & Associates Ltd. prepared an Arborist Assessment for the subject property. The table below provides a summary of the proposed tree retention and removal by tree species:

Table 1: Summary of Proposed Tree Preservation by Tree Species:

Table 1: Summary of Proposed Tree Preservation by Tree Species:						
Tree Species	Ex	isting	Remove	Retain		
Alder and Cottonwood Trees						
Alder		4	4	0		
Cottonwood		3	3	0		
Deciduous Trees (excluding Alder and Cottonwood Trees)						
Honey locust		2	0	2		
Katsura		2	0	2		
Red maple		2	2	0		
Bigleaf Maple		1	1	0		
Common cherry		1	0	1		
	Coniferous Trees					
Douglas fir		6	6	0		
Western red cedar		2	0	2		
Western hemlock		1	0	1		
Emerald cedar		1	0	1		
Total (excluding Alder and Cottonwood Trees)		18	9	9		
Total Replacement Trees Proposed (excluding Boulevard Street Trees)		28				
Total Retained and Replacement T Proposed		37				

- The Arborist Assessment states that there are a total of 18 mature trees on the site, excluding Alder and Cottonwood trees. Seven (7) existing trees, approximately 28% of the total trees on the site, are Alder and Cottonwood trees.
- The applicant proposes to retain 9 trees as part of this development proposal. The proposed tree retention was assessed taking into consideration the location of services, building footprints, road dedication and proposed lot grading.
- For those trees that cannot be retained, the applicant will be required to plant trees on a 1 to 1 replacement ratio for Alder and Cottonwood trees that are outside the streamside protection area, and a 2 to 1 replacement ratio for all other trees, including Alder and Cottonwood that are within a streamside protection area. This will require a proposed total of 25 replacement trees on the site. The applicant is proposing 28 replacement trees, exceeding City requirements.
- The new trees on the site will consist of a variety of trees including Red Rocket Maple, Incense Cedar, Rising Sun Redbud, Weeping Nootka Cypress, Cornelian Cherry, Presidential Gold Gingko, Royal Star Magnolia, Vanessa Persian Ironwood, Shore Pine, Trembling Aspen.
- In summary, a total of 37 trees are proposed to be retained or replaced on the site.
- The proposed tree retention and replacement strategy will be refined as the applicant works through the detailed design process.

INFORMATION ATTACHED TO THIS REPORT

The following information is attached to this Report:

Appendix I. Survey Plan, Proposed Subdivision Layout, Site Plan, Building Elevations,

Landscape Plans and Perspective

Appendix II. Engineering Summary
Appendix III. School District Comments

Appendix IV. Summary of Tree Survey, Tree Preservation and Tree Plans

Appendix V. Development Variance Permit No. 7922-0238-00

approved by Shawn Low

Don Luymes General Manager Planning and Development

EM/ar



DEVELOPMENT PERMIT APPLICATION

TOWNHOUSE DEVELOPMENT 2635 158 STREET SURREY, BC



DRAWING LIST

COVER PAGE	A-0.1
PROJECT SUMMARY	A-0.2
CONTEXT PLAN	A-0.3
SURVEY	A-0.4
BLOCK CONECPT PLAN	A-0.5
BASE PLAN	A-0.6
SITE PLAN	A-1.0
FIRE ACCESS PLAN	A-1.1
FLOOR PLANS	A-2.0 to A-2.8
PERSPECTIVES	A-3.0 to A-3.4
ELEVATIONS	A-3.5 to A-3.11
SECTIONS	A-4.0 to A-4.3
UNIT PLANS	A-5.0 to A-5.12

PROJECT TEAM

ARCHITECT - ParaMorph Architecture INC.

1690 West 2nd Avenue Vancouver, BC V6J 1H4 (604) 608-0161 david@eatonarchitect.ca

SURVEYOR - CAMERON LAND SURVEYING LTD.

B.C. LAND SURVEYORS Unit 234 - 18525-53rd Avenue

Surrey, BC V3S 7A4 (604) 597-3777

sean@cameronlandsurveying.com

LANDSCAPE - PMG LANDSCAPE ARCHITECTS.

Suite C100 - 1485 Still Creek Drive Burnaby, BC V5C 6G9 (604) 294-0011 mary@pmglandscape.com

CIVIL -**HUB ENGINEERING INC.**

Suite 212, 12992 - 76 Ave, Surrey, BC V3V 7Y3 (604) 572-4328 mail@hub-inc.com

ARBORIST - KLIMO & ASSOCIATES LTD.

5565 15B Ave Delta BC, V4M 2H2 (604) 358-5562 klimofrancis@gmail.com

		PROJECT S	SUMMARY						
	ADDRESS	2635 158 STREE	T.Surrey, BC			1			
	LEGAL DESCRIPTION	-		LAN BCP50475 NWD					
LOTINFO	SITE AREA	(Sqft)	(Sqm)	(Acre)	(Há)				
	GROSS AREA DEDICATION	46,026	4,276	1.06	0.43				
	NET AREA (AFTER DEDICATION)	46,026	4,276	1.06	0.43				
	ZONING	CUR	RENT	PROP	OSED				
	BEATHERS.	,	tA .	RM	30				
	FAR	PERN	MITTED	PROP	OSED				
	FAR	1	00	0.7	3				
	AREA			33189 sq ft	3083 sq m.	4			
ZONING	SETBACKS	PERN	MITTED	PROP	OSED				
COMMAG	NORTH - BLDG 1 (SIDE YARD))m	3.0	m				
	NORTH - BLDG 4 (REAR YARD)		0m	6.0					
	SOUTH (SIDE YARD)		0m	3.0					
	EAST - ALONG 158 STREET (FRONT YARD) WEST - ALONG MUP ROW (SIDE YARD)		5m Om	4.5					
	WEST - ALONG MUP ROW (SIDE TARD)	6.1	am .	10.0	ım				
			America II	14000000	neen				
	BLDG HEIGHT	PERM	MICIED	PROP		=0			
	BLDG HEIGHT	PERM	MITEO	PROP 3 STC					
	BLDG HEIGHT SITE COVERAGE (NET)	PERM (Sqft)	(Sgm)	0.00					
		50.500	anara	3 STC	REY				
	SITE COVERAGE (NET)	(Sqft)	(Sqm)	3 STC (%age)	REY				
	SITE COVERAGE (NET) PROPOSED FAR CALCULATION GROSS AREA	(Sqft) 14634 GARAGE	(Sgm) 1,359 LVL-1	3 STC (%age)	REMARKS LVL-2	LVL-3	TOTAL	NO. OF	TOTAL FLOOR AR
	SITE COVERAGE (NET) PROPOSED FAR CALCULATION GROSS AREA (EXCLUDING GARAGE & AMENITY)	(Sqft) 14634 GARAGE (Sqft)	(Sqm) 1,359 LVL-1 (Sqft)	3 STC (%age) 31.80% TOTAL LVL-1 (Sqft)	REMARKS LV1-2 (Sqft)	(Sqft)	(Sqft)	UNITS	(Sqft)
	SITE COVERAGE (NET) PROPOSED FAR CALCULATION GROSS AREA (EXCLUDING GARAGE & AMENITY) UNIT-A	(Sqft) 14634 GARAGE (Sqft) 416	(Sqm) 1,359 LVL-1 (Sqft) 234	3 STC (%age) 31.80% TOTAL LVL-1 (Sqft) 650	REMARKS LV1-2 (Sqft) 679	(Sqft) 705	(5qft) 1618	UNITS 4	(Sqft) 6472
	SITE COVERAGE (NET) PROPOSED FAR CALCULATION GROSS AREA (EXCLUDING GARAGE & AMENITY) UNIT-A UNIT-A UNIT-A	(Sqft) 14634 GARAGE (Sqft) 416 416	(Sqm) 1,359 LVI-1 (Sqft) 234 234	3 STC (%age) 31.80% TOTAL LVL-1 (Sqft) 650 650	REMARKS LVL-2 (Sqft) 679 749	(Sqft) 705 760	(5qft) 1618 1743	UNITS 4 1	(Sqft) 6472 1743
	SITE COVERAGE (NET) PROPOSED FAR CALCULATION GROSS AREA (EXCLUDING GARAGE & AMENITY) UNIT-A UNIT-A UNIT-A2	(Sqft) 14634 GARAGE (Sqft) 416 416 416	(Sqm) 1,359 LVL-1 (Sqft) 234 234 214	3 STC (%inge) 31.80% TOTAL LVL-1 (Sqft) 650 650 650 630	REMARKS LVL-2 (Sqft) 679 749 697	(Sqft) 705 760 702	(5qft) 1618 1743 1,613	UNITS 4 1 1	(Sqft) 6472 1743 1613
OPOSED FLOOR	SITE COVERAGE (NET) PROPOSED FAR CALCULATION GROSS AREA (EXCLUDING GARAGE & AMENITY) UNIT-A1 UNIT-A2 UNIT-A3	(Sqft) 14634 GARAGE (Sqft) 416 416 416 416	(Sqm) 1,359 LVL-1 (Sqft) 234 234 214 214	3 STC (%age) 31.80% TOTAL LVL-1 (Sqft) 650 650 630	REMARKS LVL-2 [Sqft] 679 749 697 681	(Sqft) 705 760 702 702	(5qft) 1618 1743 1,613 1,597	UNITS 4 1 1 1	(Sqft) 6472 1743 1613 1597
	SITE COVERAGE (NET) PROPOSED FAR CALCULATION GROSS AREA (EXCLUDING GARAGE & AMENITY) UNIT-A UNIT-A1 UNIT-A2 UNIT-A3 UNIT-B	(Sqft) 14634 GARAGE (Sqft) 416 416 416	(Sqm) 1,359 LVI-1 (Sqft) 234 234 214 214 254	3 STC (%agé) 31.80% TOTAL LVL-1 (Sqft) 650 650 630 630 670	REMARKS LVL-2 [Sqft] 679 749 697 681 699	(5qft) 705 760 702 702 725	(5qft) 1618 1743 1,613 1,597 1678	UNITS 4 1 1	(Sqft) 6472 1743 1613 1597 8390
	SITE COVERAGE (NET) PROPOSED FAR CALCULATION GROSS AREA (EXCLUDING GARAGE & AMENITY) UNIT-A UNIT-A UNIT-A2 UNIT-A2 UNIT-A3 UNIT-B UNIT-B	(Sqft) 14634 GARAGE (Sqft) 416 416 416 416 416 416	(Sqm) 1,359 LVL-1 (Sqft) 234 234 214 214 254 254	3 STC (%agé) 31.80% TOTAL LVL-1 (Sqft) 650 650 630 630 670 670	REMARKS LVL-2 (Sqit) 679 749 697 681 699 771	(5qft) 705 760 702 702 725 781	(5qft) 1618 1743 1,613 1,597 1678 1806	1 1 1 5	(Sqft) 6472 1743 1613 1597 8390 1806
	SITE COVERAGE (NET) PROPOSED FAR CALCULATION GROSS AREA (EXCLUDING GARAGE & AMENITY) UNIT-A UNIT-A1 UNIT-A2 UNIT-A3 UNIT-B	(Sqft) 14634 GARAGE (Sqft) 416 416 416 416 416	(Sqm) 1,359 LVI-1 (Sqft) 234 234 214 214 254	3 STC (%agé) 31.80% TOTAL LVL-1 (Sqft) 650 650 630 630 670	REMARKS LVL-2 [Sqft] 679 749 697 681 699	(5qft) 705 760 702 702 725	(5qft) 1618 1743 1,613 1,597 1678	1 1 1 5	(Sqft) 6472 1743 1613 1597 8390
	SITE COVERAGE (NET) PROPOSED FAR CALCULATION GROSS AREA (EXCLUDING GARAGE & AMENITY) UNIT-A UNIT-A UNIT-A2 UNIT-A2 UNIT-A3 UNIT-B UNIT-B	(Sqft) 14634 GARAGE (Sqft) 416 416 416 416 416 416	(Sqm) 1,359 LVL-1 (Sqft) 234 234 214 214 254 254	3 STC (%agé) 31.80% TOTAL LVL-1 (Sqft) 650 650 630 630 670 670	REMARKS LVL-2 (Sqit) 679 749 697 681 699 771	(5qft) 705 760 702 702 725 781	(5qft) 1618 1743 1,613 1,597 1678 1806	1 1 1 5	(Sqft) 6472 1743 1613 1597 8390 1806
	SITE COVERAGE (NET) PROPOSED FAR CALCULATION GROSS AREA (EXCLUDING GARAGE & AMENITY) UNIT-A UNIT-A UNIT-A2 UNIT-A3 UNIT-B1 UNIT-B1 UNIT-B1	(Sqft) 14634 GARAGE (Sqft) 416 416 416 416 416 416 416	(\$qm] 1,359 LVL-1 (\$qtt) 234 234 214 214 254 254	3 STC (%age) 31.80% TOTAL LVL-1 (Sqft) 650 650 630 670 670 670	REMARKS LVL-2 (Sqft) 679 749 697 681 699 771 725	(Sqft) 705 760 702 702 702 725 781 743	(Sqft) 1618 1743 1,613 1,597 1678 1806 1722	UNITS 4 1 1 1 5 1	(Sqft) 6472 1743 1613 1597 8390 1806 1722
oposed Floor Rea Summary	SITE COVERAGE (NET) PROPOSED FAR CALCULATION GROSS AREA (EXCLUDING GARAGE & AMENITY) UNIT-A1 UNIT-A2 UNIT-A3 UNIT-B1 UNIT-B1 UNIT-B2 UNIT-B2 UNIT-C	(Sqft) 14634 GARAGE (Sqft) 416 416 416 416 416 416 416	(Sqm) 1,359 LVL-1 (Sqft) 234 234 214 214 254 254 254 97	3 STC (%agé) 31.80% 31.	REMARKS LVL-2 [Sqth] 697 681 699 771 725 593	(Sqft) 705 760 702 702 725 781 743 618	(5qft) 1618 1743 1,613 1,597 1678 1806 1722 1308	UNITS 4 1 1 1 5 1 1 1 1 1 1 1 1 1 1 1 1 1 1 1	(Sqft) 6472 1743 1613 1597 8390 1806 1722 1308

OUTDOOR		OUTDOO!	R AMENITY Sq.ft.	1000	IARKS	
TOTAL	TOTAL			46	46	
PARKING	DWELLING UITS VISITOR'S	21	2 CAR / UNIT 0.20	42 4.2 SAY 4	42	
OFF STREET	RESIDENTIAL	NO. OF UNITS	PERMITTED	REQUIRED STALLS	PROVIDED STALL	
	PARKING REQUIREMENTS BREAKDOWN					

423

218

678

969

641

696

3 Sq.m. or 32.30 Sq.ft/ UNIT

1538

21

TOTAL FAR INET

624

UNIT-E

REQUIRED

PROVIDED

AMENITY:

		INDOOR	AMENITY	
INDOOR		Sq.m.	Sq.ft.	REMARKS
MENITY	REQUIRED	63	678	3 Sq.m. or 32.30 Sq.ft/ UNIT
	PROVIDED	63	678	

63



Notes
This drawing, as an instrument of service, is the property of the Architect and may not be reproduced without their permission and unless the reproduced curies that name. All design and other information shown on this drawing are for the use on the specified project only and shall not be used otherwised without without permission of the Architect. Without dimensions and formation with the permission of the Architect. Without dimensions and formations.

Issues / Revisions

Date

Seal

1538

33782

0.734

2024-02-14 Revised / Comments 2023-12-20 Revised / Comments 2023-08-31 Revised / Comments 2022-12-23 Revised / Comments

2022-07-20 Development Permit 2022-05-19 Revised / Comments 2022-02-25 Preliminary Submission

Description

Project Title

TOWNHOUSE DEVELOPMENT

Proiect Address 2635 158 STREET SURREY

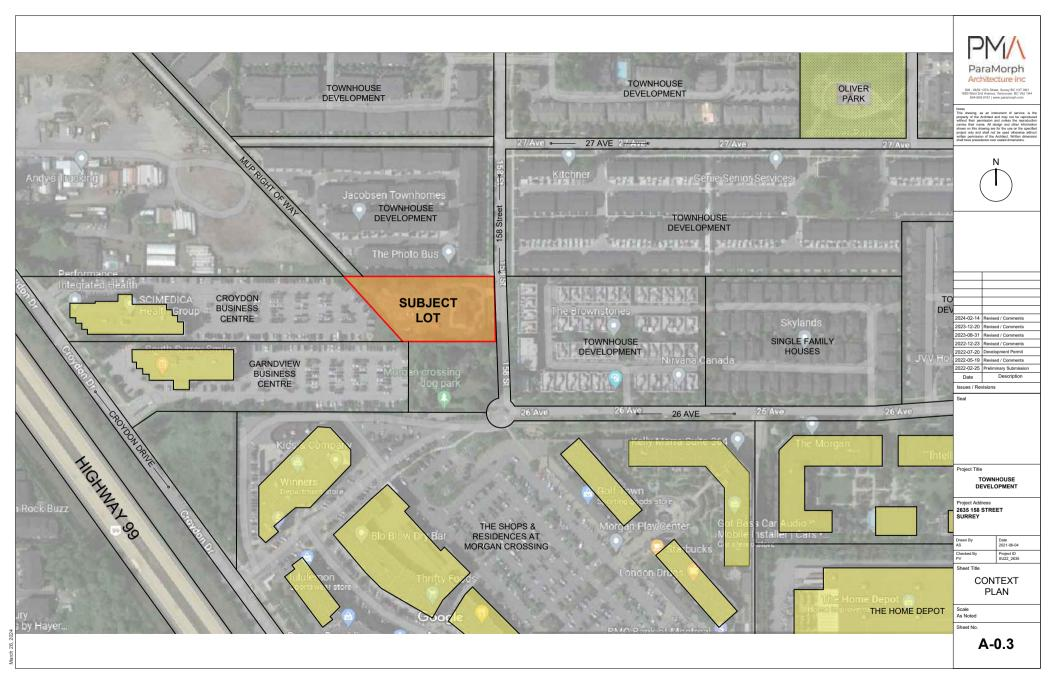
Drawn By	Date
AS	2021-06-04
Checked By	Project ID
PV	SU22_2635

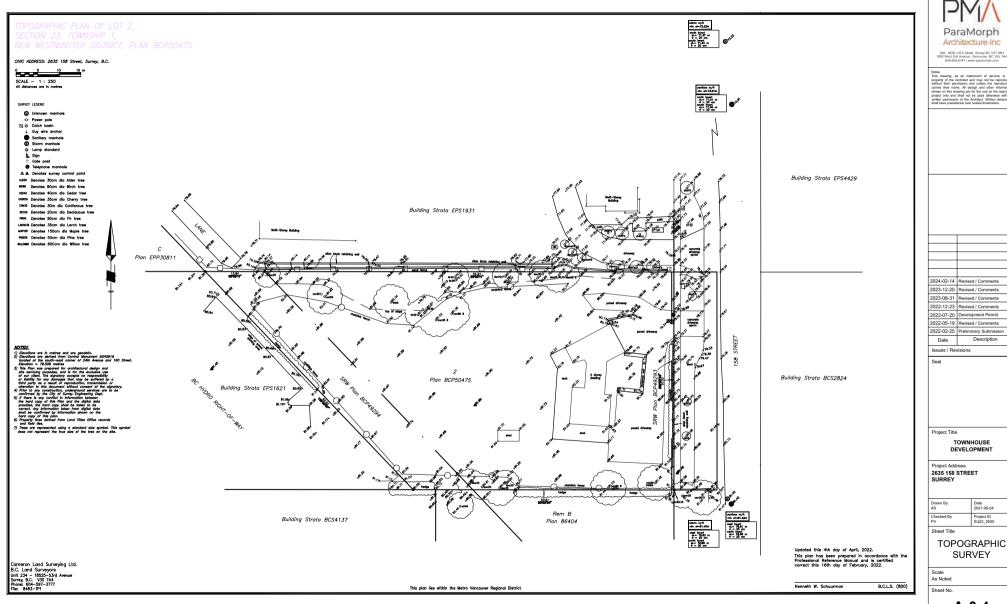
Sheet Title

PROJECT SUMMARY

As Noted Sheet No.

A-0.2





ParaMorph Architecture inc

Notes
This drawing, as an instrument of service, is the property of the Architect and may not be reproduced without their permission and unless the reproduced carries their amers. All design and other information are marked to the property of the propert

2024-02-14 Revised / Comments 2023-12-20 Revised / Comments

Description

2023-08-31 Revised / Comments 2022-12-23 Revised / Comments

Date Issues / Revisions Seal

Project Title

TOWNHOUSE DEVELOPMENT

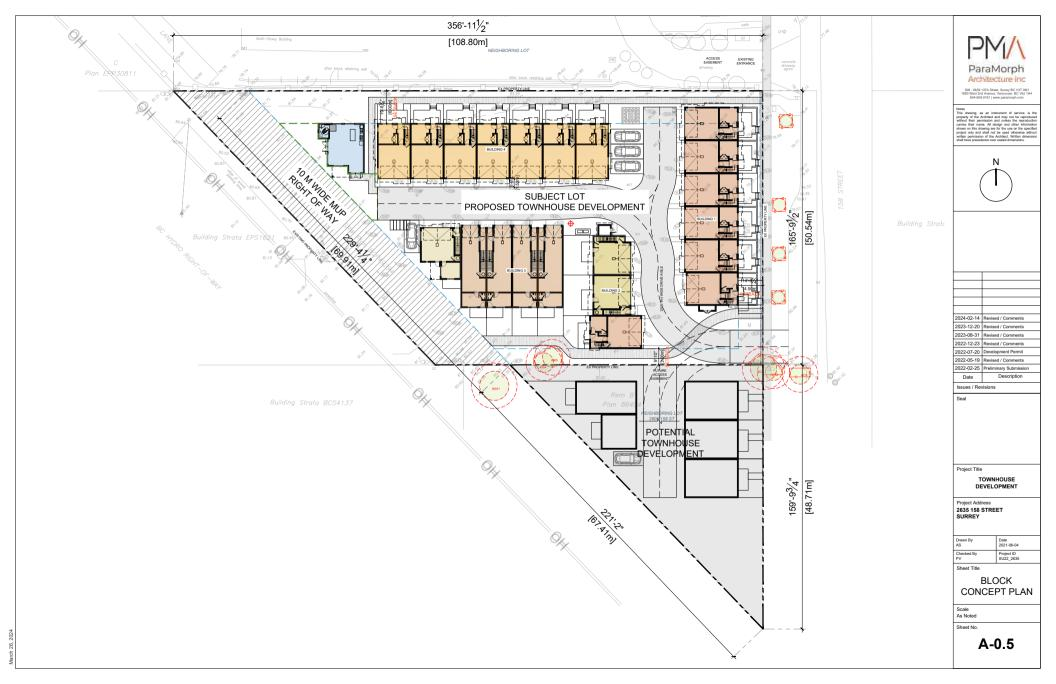
Project Address 2635 158 STREET SURREY

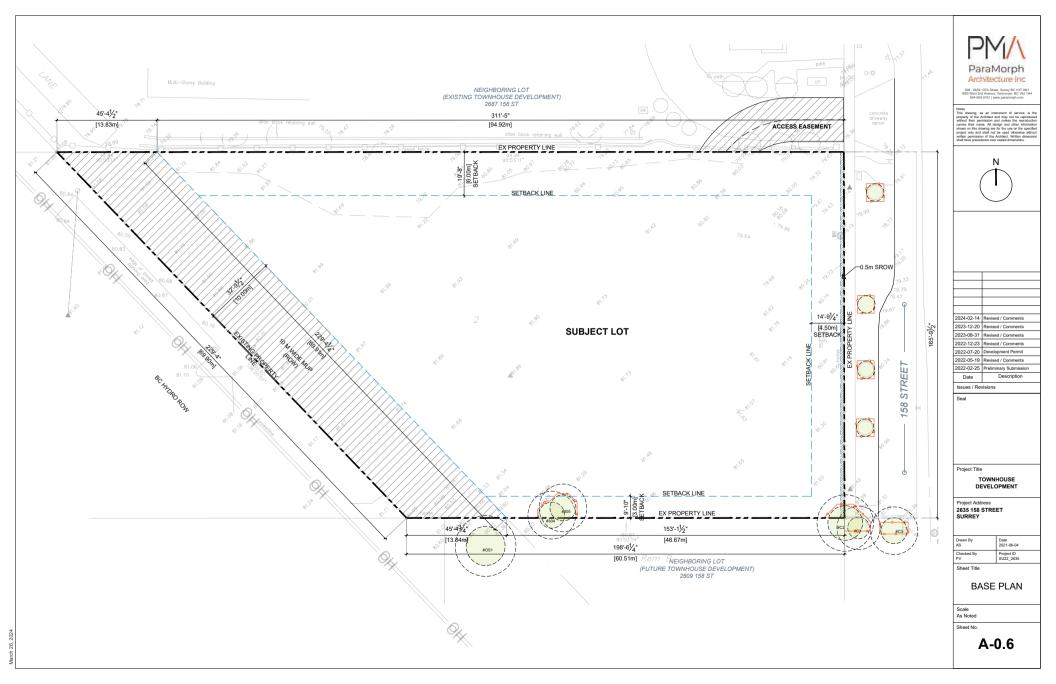
Drawn By AS

TOPOGRAPHIC SURVEY

As Noted

A-0.4

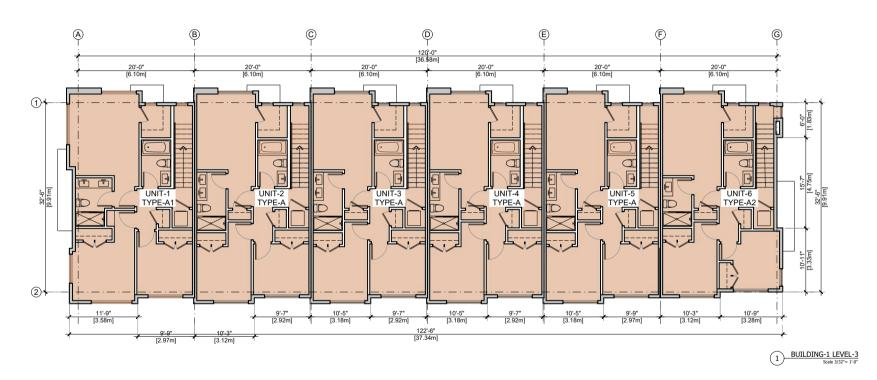












PM/\
ParaMorph
Architecture-inc

368-9699-137A Street, Surrey GD V3T OM

lobbs
finis drawing, as an instrument of service, is the
property of the Architect and may not be reproduced
without their permission and unless the reproduction
saries their name. All design and other information
hown on this drawing are for the use on the specified
reject only and shall not be used otherwise without
without permission of the Architect. Without dimension
half have precedenne over scaled demensions.



2024-02-14 Revised / Comments
2023-12-20 Revised / Comments
2023-08-31 Revised / Comments
2022-12-23 Revised / Comments
2022-12-20 Development Permit
2022-05-19 Revised / Comments

2022-02-25 Preliminary Submission

Description

Date Issues / Revisions Seal

000

Project Title

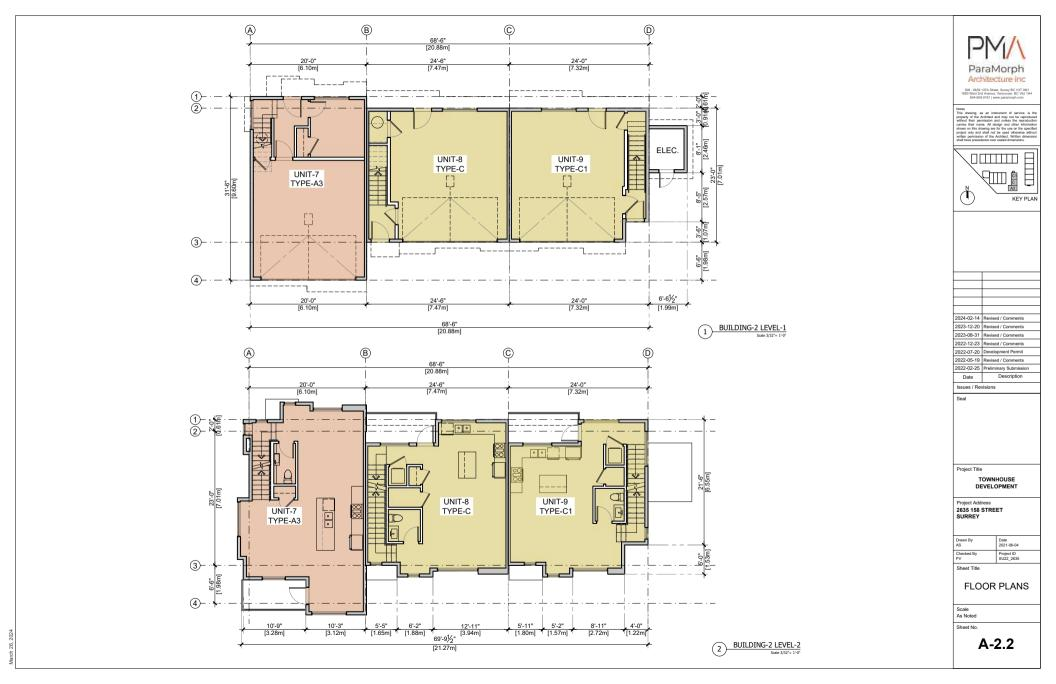
TOWNHOUSE DEVELOPMENT

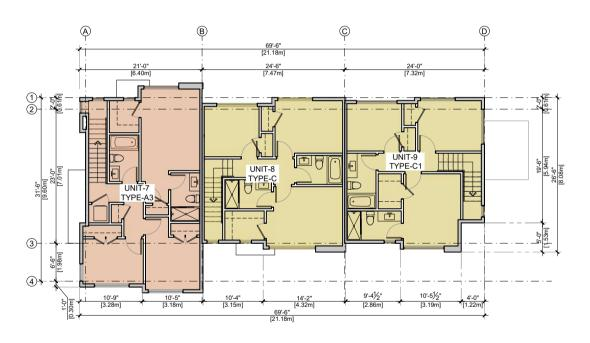
Project Address 2635 158 STREET SURREY

Sheet Title

FLOOR PLANS

As Noted
Sheet No.





BUILDING-2 LEVEL-3 Scale 3/32"= 1'-0"





2024-02-14	Revised / Comments
2023-12-20	Revised / Comments
2023-08-31	Revised / Comments
2022-12-23	Revised / Comments
2022-07-20	Development Permit

2022-05-19 Revised / Comments

2022-02-25 Preliminary Submission

Description

Date Issues / Revisions

Seal

Project Title

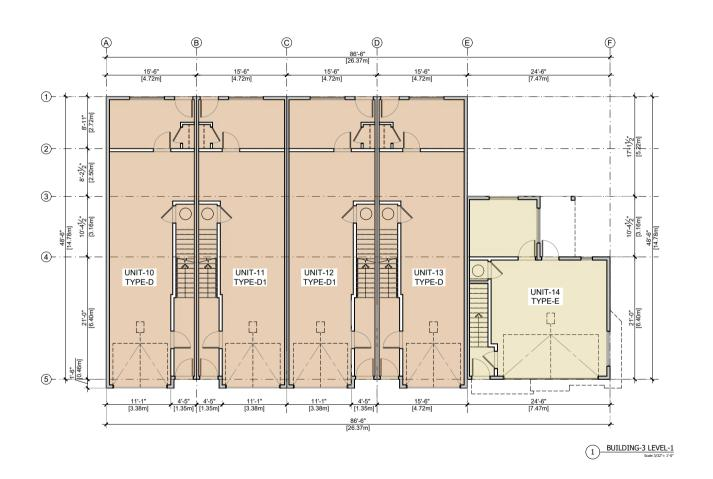
TOWNHOUSE DEVELOPMENT

Project Address 2635 158 STREET SURREY

Drawn By AS	Date 2021-06-0
Checked By PV	Project ID SU22_26

FLOOR PLANS

Scale As Noted Sheet No.





steas iss drawing, as an instrument of service, is the oparty of the Architect and may not be reproduced thout their parmission and unless the reproduction finds their name. All design and other information cown on this drawing are for the use on the specified joint original shall not be used otherwise without parmission of the Architect. Written dimensional at have precedented over scaled dimensions.



24-02-14	Revised / Comments
23-12-20	Revised / Comments
23-08-31	Revised / Comments
22-12-23	Revised / Comments
22.07.20	Development Permit

2022-05-19 Revised / Comments

2022-02-25 Preliminary Submission

Description

Date Issues / Revisions

Seal

Project Title

TOWNHOUSE DEVELOPMENT

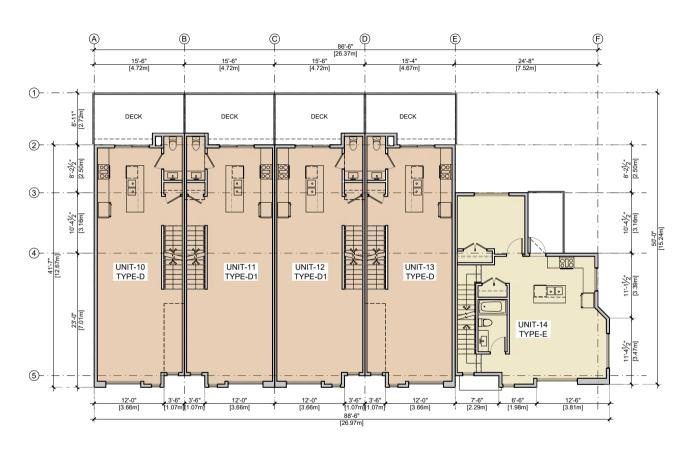
Project Address 2635 158 STREET SURREY

Drawn By AS	Date 2021-06-
Checked By PV	Project IE SU22_26

Sheet Tr

FLOOR PLANS

Scale As Noted Sheet No.



1 BUILDING-3 LEVEL-2
Scale 3/32"= 1'-0"



otes iss drawing, as an instrument of service, is the operty of the Architect and may not be reproduced through the presidence and the produced through the presidence and the produced instrument of the companies of the produced open on the drawing are for the use or the specified open only and shall not be used otherwise without than paramission of the Architect. Withan dimension tall have procedence over scaled dimensions.



2024-02-14	Revised / Comments
2023-12-20	Revised / Comments
2023-08-31	Revised / Comments
2022-12-23	Revised / Comments
2022-07-20	Development Permit
2022-05-19	Revised / Comments
2022-02-25	Preliminary Submission

Description

Date Issues / Revisions Seal

Sea

Project Title

TOWNHOUSE DEVELOPMENT

Project Address 2635 158 STREET SURREY

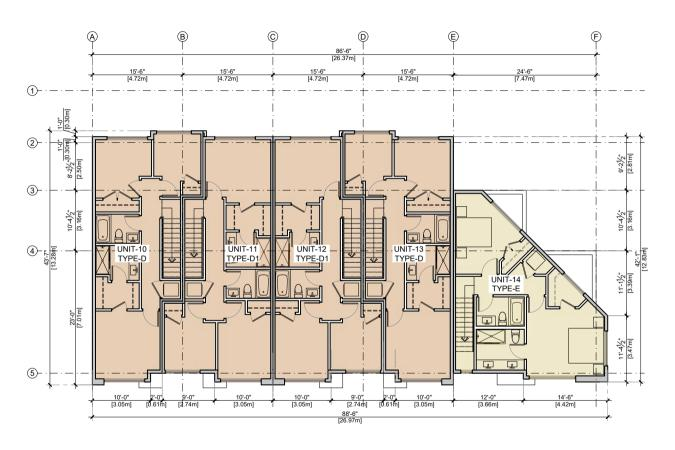
AS 2021	-06-0
	ct ID 2_263

Sheet Title

FLOOR PLANS

As Noted

Sheet No.



1 BUILDING-3 LEVEL-3
Scale 3/32*= 1'-0*



604-608-0161 | www.paramorph.com

his drawing, as an instrument of service, is the roperty of the Architect and may not be reproduced effects of their permission and unless the reproduced infect their permission and unless the reproduced mires their name. All design and other information howen on this drawing are for the use on the specified ropic only and shall not be used otherwise which will be a support to the produced their permission of the Architect. Written dimension hall have precedence over scaled dimensions.



2024-02-14 Revised / Comments
2023-12-20 Revised / Comments
2023-08-31 Revised / Comments

 2022-12-23
 Revised / Comments

 2022-07-20
 Development Permit

 2022-05-19
 Revised / Comments

 2022-02-25
 Preliminary Submission

 Date
 Description

Issues / Revisions

Seal

Project Title

TOWNHOUSE DEVELOPMENT

Project Address 2635 158 STREET SURREY

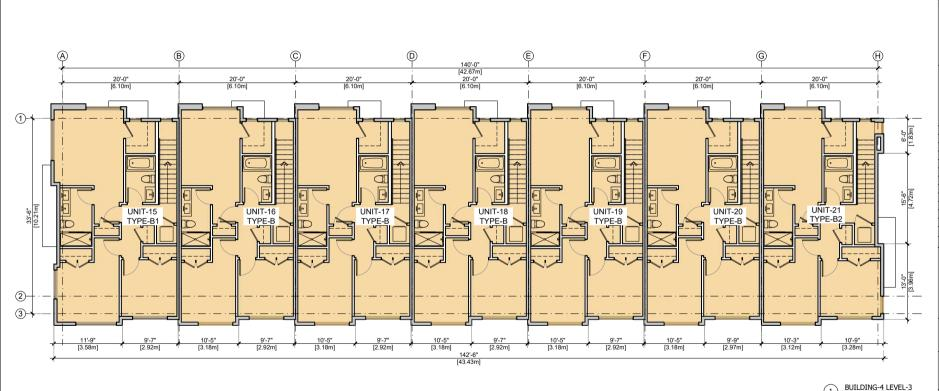
Drawn By AS	Date 2021-06-0	
Checked By PV	Project ID SU22_263	

Sheet Ti

FLOOR PLANS

As Noted
Sheet No.





ParaMorph
Architecture Inc.
308-9090 1973-81wst, Surry SC V9T OM1

Notes
This drawing, as an instrument of service, is the property of the Architect and may not be reproduce without their permission and unless the reproduction carries their name. All design and other information activation on this drawing are for the use on the specifies without the drawing are for the use on the specifies without permission of the Architect. Written dismostors shall have precedence over sound dimensions.



2024-02-14 Revised / Comments
2023-12-20 Revised / Comments
2023-12-20 Revised / Comments
2022-12-23 Revised / Comments
2022-12-20 Development Permit
2022-05-19 Revised / Comments
2022-05-19 Revised / Comments
2022-05-25 Preliminary Submission
Date Description

Project Title

Seal

TOWNHOUSE DEVELOPMENT

Project Address 2635 158 STREET SURREY

Sheet Title

FLOOR PLANS

As Noted
Sheet No.

A-2.8

Aarch 28, 2024



ParaMorph Architecture inc



2024-02-14 Revised / Comments

2023-12-20 Revised / Comments 2023-08-31 Revised / Comments 2022-12-23 Revised / Comments

2022-07-20 Development Permit 2022-05-19 Revised / Comments 2022-02-25 Preliminary Submission

TOWNHOUSE DEVELOPMENT

Date 2021-06-04

PERSPECTIVES

A-3.0



PERSPECTIVE 2 FROM 158 ST LOOKING SOUTH WEST

A-3.1

Date 2021-06-04




PERSPECTIVE 3

FROM 158 ST LOOKING WEST

A-3.2

Date 2021-06-04





2024-02-14 Revised / Comments 2023-12-20 Revised / Comments 2023-08-31 Revised / Comments

2022-12-23 Revised / Comments 2022-07-20 Development Permit 2022-05-19 Revised / Comments

TOWNHOUSE DEVELOPMENT

Date 2021-06-04

A-3.4



arch 28, 2024

Scale 1/16"= 1'-0"



BUILDING-1 SOUTH ELEVATION Scale 1/16"= 1'-0"



AL13 ALUMINUM COMPOSITE PANEL HARVARD MAPLE: WD316

SMOOTH FINISH HARDIE PANEL SIDING WITH REVEAL HARDIE & REVEAL COLOR: BM 1603 GRAPHITE

3. SMOOTH FINISH HARDIE PANEL SIDING WITH REVEAL HARDIE & REVEAL COLOR: PRIMARY WHITE

4. HARDIE BOARD AND BATTEN SIDING COLOR: PRIMARY WHITE

VINYL WINDOWS COLOR : BM 1603 GRAPHITE

PAINTED GARAGE DOOR COLOR: BM 1601 HEARTHSTONE

POWDER COATED ALUMINUM RAILING COLOR: BM 1603 GRAPHITE WITH SAFETY GLASS (TRANSPARENT)

12" FASCIA BOARD COLOR: BM 1603 GRAPHITE

SOFFIT COLOR: TO MATCH HARDIE COLOR

10. MAIN DOOR- VENEER FINISH

Project Title TOWNHOUSE

DEVELOPMENT

2024-02-14 Revised / Comments

2023-12-20 Revised / Comments 2023-08-31 Revised / Comments

2022-12-23 Revised / Comments

2022-07-20 Development Permit 2022-05-19 Revised / Comments

Date

Issues / Revisions

Seal

2022-02-25 Preliminary Submission

Description

ParaMorph Architecture inc

A1 A A A A A A A A

Project Address 2635 158 STREET SURREY

Date 2021-06-04 Project ID SU22_2635

Sheet Title

ELEVATIONS

As Noted

Sheet No.

A-3.6

BUILDING-1 NORTH ELEVATION











KEY PLAN

Description



MATERIAL LIST

AL13 ALUMINUM COMPOSITE PANEL

HARDIE BOARD AND BATTEN SIDING COLOR: PRIMARY WHITE VINYL WINDOWS COLOR: BM 1603 GRAPHITE

POWDER COATED ALUMINUM RAILING COLOR: BM 1603 GRAPHITE WITH SAFETY GLASS (TRANSPARENT)

HARVARD MAPLE: WD316

3. SMOOTH FINISH HARDIE PANEL SIDING WITH REVEAL

> PAINTED GARAGE DOOR COLOR: BM 1601 HEARTHSTONE

12" FASCIA BOARD COLOR: BM 1603 GRAPHITE SOFFIT COLOR: TO MATCH HARDIE COLOR

10. MAIN DOOR- VENEER FINISH

SMOOTH FINISH HARDIE PANEL

Project Title TOWNHOUSE DEVELOPMENT

Project Address 2635 158 STREET SURREY

Drawn By AS	Date 2021-06-04
Checked By PV	Project ID SU22_2635

Sheet Title

ELEVATIONS

As Noted Sheet No.

A-3.9





MATERIAL LIST

HARVARD MAPLE: WD316

SMOOTH FINISH HARDIE PANEL SIDING WITH REVEAL

3. SMOOTH FINISH HARDIE PANEL

VINYL WINDOWS COLOR: BM 1603 GRAPHITE

PAINTED GARAGE DOOR

8. 12" FASCIA BOARD COLOR: BM 1603 GRAPHITE

10. MAIN DOOR- VENEER FINISH

COLOR: BM 1601 HEARTHSTONE





Drawn By AS	Date 2021-06-04
Checked By PV	Project ID SU22_2635

Sheet Title

ELEVATIONS

As Noted

Sheet No.

A-3.10







E	RIAL LIST		
	AL13 ALUMINUM COMPOSITE PANEL HARVARD MAPLE: WD316		
	SMOOTH FINISH HARDIE PANEL SIDING WITH REVEAL HARDIE & REVEAL COLOR: BM 1603 GRAPHITE		
	SMOOTH FINISH HARDIE PANEL SIDING WITH REVEAL HARDIE & REVEAL COLOR: PRIMARY WHITE		
	HARDIE BOARD AND BATTEN SIDING COLOR: PRIMARY WHITE		
	VINYL WINDOWS COLOR: BM 1603 GRAPHITE		Revised / Comments Revised / Comments
	PAINTED GARAGE DOOR COLOR: BM 1601 HEARTHSTONE		Revised / Comments
	POWDER COATED ALUMINUM RAILING COLOR: BM 1603 GRAPHITE	2022-07-20	Development Permit
	WITH SAFETY GLASS (TRANSPARENT)		Revised / Comments Preliminary Submission
	12" FASCIA BOARD COLOR: BM 1603 GRAPHITE	Date	Description
	SOFFIT COLOR: TO MATCH HARDIE COLOR	Issues / Re	visions
		Jeai	

MATERIAL LIST

10. MAIN DOOR- VENEER FINISH

Project Title

TOWNHOUSE DEVELOPMENT

Project Address 2635 158 STREET SURREY

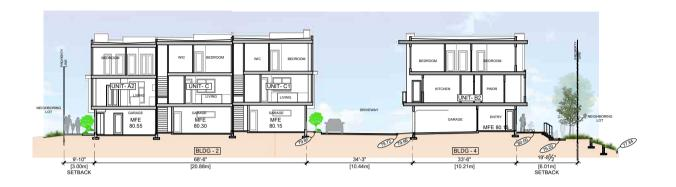
Drawn By AS	Date 2021-06
Checked By	Project

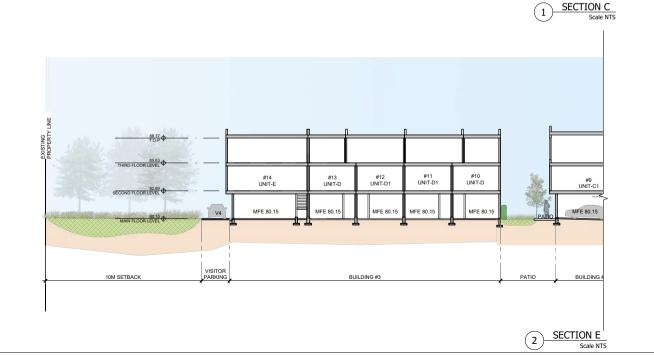
ELEVATIONS

As Noted Sheet No.

A-3.11









308 - 9639 137A Street, Surrey BC V3T 0M1 1690 West 2nd Avenue, Vancouver, BC V6J 1H 604-608-0161 | www.paramorph.com

tosis is drawing, as an instrument of service, is the party of the Architect and may not be reproduce hout their permission and unless the reproductor tries their name. All design and other information raw on this drawing are for the use on the specifie ject only and shall not be used otherwise without ten permission of the Architect. Written dimension!



2024-02-14 Revised / Comments 2023-12-20 Revised / Comments 2023-08-31 Revised / Comments 2022-12-23 Revised / Comments

Description

Date Issues / Revisions

 2022-07-20
 Development Permit

 2022-05-19
 Revised / Comments

 2022-02-25
 Preliminary Submission

Seal

Project Title

TOWNHOUSE DEVELOPMENT

Project Address 2635 158 STREET SURREY

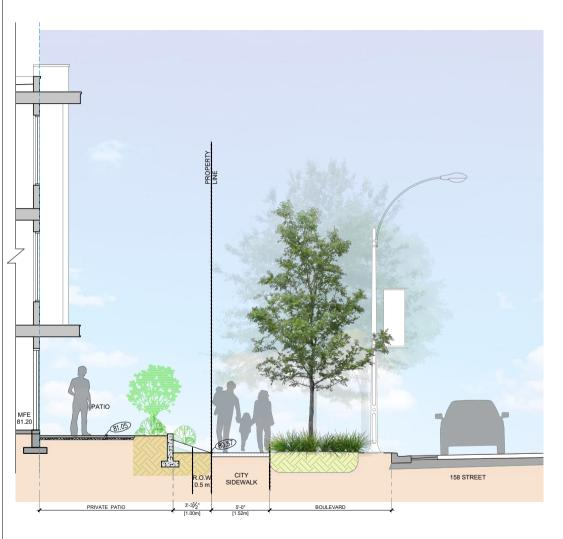
Drawn By AS	Date 2021-06-04
Checked By PV	Project ID SU22_2635

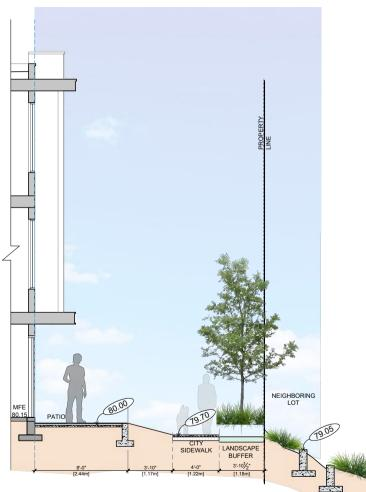
Sheet Title

SECTIONS

As Noted

Sheet No. **A-4.1**





ParaMorph Architecture inc

604-608-0161 | www.paramorph.com otes his drawing, as an instrument of service, is

This drawing, as an instrument of service, is property of the Architect and may not be reproduwithout their permission and unless the reproduccarries their name. All design and other intensishows on this drawing are for the use on the spacishows on this drawing are for the use on the space project only and shall not be used otherwise with written permission of the Architect. Written dismashall have precedence over scaled drimensions.



 2024-02-14
 Revised / Comments

 2023-12-20
 Revised / Comments

 2023-08-31
 Revised / Comments

 2022-12-23
 Revised / Comments

 2022-07-20
 Development Permit

 2022-05-19
 Revised / Comments

2022-05-19 Revised / Comments
2022-02-25 Preliminary Submission
Date Description

Issues / Revisions

Seal

Project Title

TOWNHOUSE DEVELOPMENT

Project Address 2635 158 STREET SURREY

 Drawn By
 Date

 AS
 2021-06-04

 Checked By
 Project ID

 PV
 SU22_2635

SECTIONS

Scale As Noted

Sheet No.

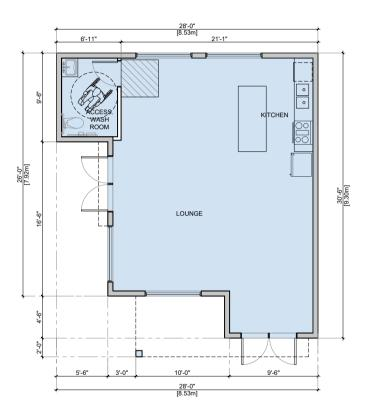
Sheet Title

A-4.2

1 PART SECTION B
Scale NTS

PART SECTION D
Scale NTS





1 INDOOR AMENITY- LEVEL-1



604-808-0161 | www.paramorph.com

Notes
This drawing, as an instrument of service, is the property of the Architect and may not respreadure without their permission and unless the reproduce carries their name. All design and other informatic about no this deaming are for the use on the specific project only and shall not be used otherwise without without permission of the Architect. Written elimenaic shall have precedence over scaled dimensions.



2024-02-14 Revised / Comments

2023-12-20 Revised / Comments 2023-08-31 Revised / Comments 2022-12-23 Revised / Comments

2022-07-20 Development Permit
2022-05-19 Revised / Comments
2022-02-25 Preliminary Submission
Date Description

Issues / Revisions

Seal

Project Title

TOWNHOUSE DEVELOPMENT

Project Address 2635 158 STREET SURREY

Sheet Title

UNIT PLANS

Scale As Noted

Sheet No.

A-5.13

Copyright reserved. This drawing and design is the property of PMG Landscape Architects and may not be reproduced or used for other projects without their



NEW ARCH SITE PLAN

CLIENT

WOODHILL DEVELOPMENTS

PROJECT:

20 UNIT TOWNHOUSE

2635 -- 158 STREET SURREY, BC

LANDSCAPE PLAN

22.MAY.18 1/16" = 1'-0" DESIGN:

THAT SIZES IN THIS LIST ARE SPECIFIED ACCORDING TO THE BC LANDSCAPE STANDARD AND CANADIAN LANDSCAPE STANDARD. LATEST EDITION. CONTAINER SIZES SPECIFIED AS ERR COLLA STRANDARD. BOTH PLANT SIZE AND CONTAINER SIZES. FREER TO SPECIFICATIONS FOR DEFINED CONTAINER SIZES SPECIFIED AS ERR COLLA STRANDARD. BOTH PLANT SIZE AND CONTAINER SIZES SPECIFIED AS ERROR TO SPECIFICATIONS FOR DEFINED CONTAINER. AND SPECIFICATION FOR DEFINED CONTAINER. AND SPECIFICATION FOR LOCATION FOR DEFINED CONTAINER. AND SPECIFIED AND SPECIFIED ASSOCIATION FOR THE SPECIFIED ASSOCIATION SPECIFIED ASSOCIATION FOR ADMINISTRATION AND SPECIFIED ASSOCIATION AND SPECIFIED ASSOCIATION SPECIFIED ASSOCIATION SPECIFIED ASSOCIATION SPECIFIED ASSOCIATION AND SPECIFIED ASSOCIATION A

2.5M HT; B&B;

5CM CAL: 1.8M STD: B&B

SHORE PINE

TREMBI ING ASDEN

CHK'D:

Copyright reserved. This drawing and design is the property of PMG Landscape Architects and may not be reproduced or used for other projects without their





4	24.FEB.21	NIEW SITE PLAN, CITY COMMENTS	-
3	11.55.22	NEW ARCH SITE PLAN	
2	05.JUL.22	NEW ARCH SITE PLAN	
1	05.JUL.22	SHRUB PLAN, CITY COMMENTS	
NO.	DATE	REVISION DESCRIPTION	

CLIENT:

WOODHILL DEVELOPMENTS

PROJECT:

20 UNIT TOWNHOUSE

2635 -- 158 STREET SURREY, BC

DRAWING TITLE:

SHRUB PLAN

DATE:	22.MAY.18	DRAWING NUM
SCALE:	1/8" = 1'-0"	
DRAWN:	SA	
DESIGN:	SA	
CHK'D:	CLG	

22-091





4	24.FEB.21	NIEW SITE PLAN, CITY COMMENTS	N
3	11.JUL.22	NEW ARCH SITE PLAN	
2	06.JUL.22	NEW ARCH SITE PLAN	
1	05.JUL.22	SHRUB PLAN, CITY COMMENTS	
NO.	DATE	REVISION DESCRIPTION	D

CLIENT:

WOODHILL DEVELOPMENTS

PROJECT:

20 UNIT TOWNHOUSE

2635 -- 158 STREET SURREY, BC

DRAWING TITLE:

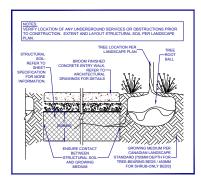
SHRUB PLAN

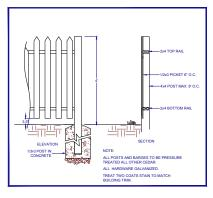
DATE:	22.MAY.18	DRAWING NUMBER:
SCALE:	1/8" = 1'-0"	
DRAWN:	SA	13
DESIGN:	SA	
CHK'D:	CLG	OF 4

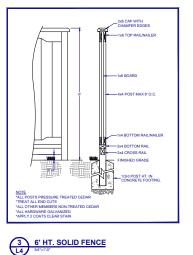
ning wall	18.7	16.57
		78.49
290	000	3 D \
	80 STATE OF THE ST	79.00 78.9
	\>9.96	1 00.0
		79.35
467	8	
2 5 6 7 5 5 5 5 5 5 5 5 5 5 5 5 5 5 5 5 5	67	79.85
	8.76	80.00
	N. N.	80.30
		80.70
		81.10
	R R R R R R R R R	
	M M	
	3 3 3 3 5 5 5 5 5 5 5 5 5 5 5 5 5 5 5 5	(B.1)
		1 6
#305	81.42	61.72
#304		

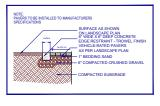
PLA	NT S	CHEDULE	•		PMG PROJECT NUMBER: 22-091
KEY	QTY	BOTANICAL NAME	COMMON NAME		PLANTED SIZE / REMARKS
SHRUB					
	2	CAMELLIA JAPONICA MAGNOLIFLORA!	CAMELLIA: PINK	2	#2 POT: 40CM
300803532286	7	CEANOTHUS VICTORIA'	CALIFORNIA LILAC	7	#3 POT: 50CM
1 8	19	CISTUS 'GRAYSWOOD PINK'	PINK ROCK ROSE	19	
1 2	40	CORNUS ALBA 'SIBIRICA'	SIBERIAN DOGWOOD	40	
1 👑	12	COTINUS COGGYGRIA WINECRAFT GOLD	SMOKE BLISH	12	
1 2	24	HYDRANGEA PANICULATA 'LIMELIGHT'	LIMELIGHT HYDRANGEA: LIMEGREEN-PINK	24	
	9	KALMIA LATIFOLIA 'BULLSEYE'	MOUNTAIN LAUREL	9	#2 POT: 30CM
	202	NANDINA DOMESTICA 'GULF STREAM'	HEAVENLY BAMBOO: DWARF	202	#2 POT: 40CM
	51	RHODODENDRON 'P.J.M.'	RHODODENDRON: LIGHT PURPLE: E. MAY	51	#2 POT: 30CM
1 22	43	RIBES SANGUINEUM	RED FLOWERING CURRANT	43	#2 POT: 60CM
1 🔀	180	SARCOCOCCA HOOKERANA 'RUSCIFOLIA'	FRAGRANT SWEETBOX	180	#1 POT:
1 8	96	TAXUS X MEDIA 'HICKSII'	HICK'S YEW	96	1.5M B&B
1 🗵	216	THUJA OCCIDENTALIS 'SMARAGD'	EMERALD GREEN CEDAR	216	2M HT: B&B
GRASS					
	39	CALAMAGROSTIS ACUTIFLORA 'KARL FOERSTER'	FEATHER REED GRASS	39	#1 POT
@0000@	402	CAREX OSHIMENSIS 'EVERGOLD'	EVERGOLD JAPANESE SEDGE	402	#1 POT
1 ×	36	HAKONECHLOA MACRA 'AUREOLA'	GOLD VARIEGATED JAPANESE FOREST GRASS	36	#1 POT
1 8	49	LUZULA SYLVATICA 'SELECT'	GREATER WOOD RUSH	49	#1 POT
1 ×	158	STIPA TENUISSIMA	MEXICAN FEATHER GRASS	158	#1 POT
PEREN	NIAL				
(P)	9	ASTER WOODS PINK'	NEW YORK ASTER	9	15CM POT
(A)	18	ASTRANTIA MAJOR 'ROMA'	GREAT MASTERWORT	18	#1 POT
(a)	76	BERGENIA 'BRESSINGHAM RUBY'	HEARTLEAF BERGENIA	76	15CM POT
(a)	26	ECHINACEA PURPUREA	PURPLE CONEFLOWER	26	15CM POT
1 X	39	GAURA LINDHEIMERI 'SPARKLE WHITE'	BEEBLOSSOM	39	#1 POT
(a)	6	GERANIUM SANGUINEUM 'ALBUM'	HARDY GERANIUM	6	15CM POT
(A)	47	HELLEBORUS 'IVORY PRINCE'	LENTEN ROSE	47	15CM POT
l 🛎	54	LAVENDULA X INTERMEDIA 'PHENOMENAL'	FRENCH LAVENDER	54	#1 POT
(iii)	7	LEUCANTHEMUM X SUPERBUM	SHASTA DAISY	7	15CM POT
(m)	6	RUDBECKIA FULGIDA VAR SULLIVANTII 'GOLDSTUR	RMRUDBECKIA; YELLOW	6	15CM POT
(a)	24	SALVIA X SYLVESTRIS 'MAINACHT'	WOOD SAGE	24	15CM POT
(a)	39	SANTOLINA CHAMAECYPARISSUS	LAVENDER COTTON	39	15CM POT
CORPECERRODOR.	5	VERBENA BONARIENSIS	TALL VERBENA	5	#1 POT
2	8 54	EPIMEDIUM X VERSICOLOR 'SUPLHUREUM' POLYSTICHUM MUNITUM	BARRENWORT WESTERN SWORD FERN	8 54	#1 POT; 25CM #1 POT: 20CM
(PO)	04	POLYSTICHUM MUNITUM	WESTERN SWURD FERN	54	#1 PU1; 20CM

DIE ST PLANT SIZES IN THIS LIST ARE SPECIFIED ACCORDING TO THE BIC LANDSCAPE STANDARD AND CANADIAN I LANDSCAPE STANDARD LATEST EDITION. CONTAINER SIZES SPECIFIED AS FER CINALS TANDARD, BOTH PLANT SIZE AND CONTAINER SIZE ARE THE MINIMAL ACCEPTABLE SIZES. "REFER TO SPECIFICATIONS FOR DEPINED CONTAINER SIZES SECRETARY AND CHEER AND CHEER

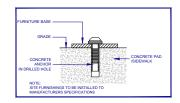


















NATURAL PLAY LOGS

MAGLIN ICONIC BIKE RACK FINISH: TBD



1 STRUCTURAL SOIL UNDER WALK

KOMPAN ROBINIA WATERLILLIES



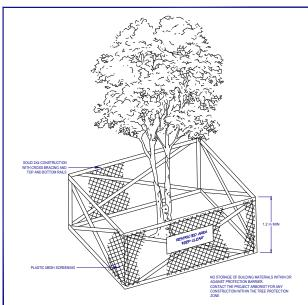
KOMPAN SPINNER PLATE

MAGLIN ICONIC TABLE AND BENCHES FINISHES: TBD





MAGLIN ICONIC TABLE AND BENCHES







Copyright reserved. This drawing and design is the property of PMG Landscape Architects and may not be reproduced or used for other projects without their

Suite C100 - 4185 Still Creek Drive Burnaby, British Columbia, V5C 6G9 p: 604 294-0011 ; f: 604 294-0022

4	24.FEB.21	NIEW SITE PLAN, CITY COMMENTS
4 3	24.FEB.21 11.EUL.22	NIEW SITE PLAN, CITY COMMENTS NEW ARCH SITE PLAN
_		NIEW SITE PLAN, CITY COMMENTS NEW ARCH SITE PLAN NEW ARCH SITE PLAN
3	11.88.22 06.88.22	NEW ARCH SITE PLAN

CLIENT:

WOODHILL DEVELOPMENTS

PROJECT:

20 UNIT TOWNHOUSE

2635 -- 158 STREET SURREY, BC

DRAWING TITLE:

DETAILS

DATE:	22.MAY.18	DRAWING NUMBE
SCALE:	AS NOTED	
DRAWN:	SA	14
DESIGN:	SA	
CHKD:	CLG	OF



INTER-OFFICE MEMO

TO: Director, Area Planning & Development

- South Surrey Division

Planning and Development Department

FROM: Acting Development Support Manager, Engineering Department

DATE: November 07, 2023 PROJECT FILE: 7822-0238-00

RE: Engineering Requirements

Location: 2635 158 St

REZONE/SUBDIVISION

Property and Right-of-Way Requirements

• Confirm existing 10.0m Statutory Right-of-Way (SRW) along the west property line is adequate for the required multi-use pathway.

Works and Services

- Construct upgrades on the west side of 158 Street, if required.
- Construct storm, water, and sanitary service connections.
- Construct asphalt multi-use pathway.
- Register applicable legal documents as determined through detailed design.

A Servicing Agreement is required prior to Rezone.

DEVELOPMENT PERMIT/DEVELOPMENT VARIANCE PERMIT

There are no engineering requirements relative to issuance of the Development Permit/ Development Variance Permit.

Daniel Sohn, P.Eng.

Acting Development Support Manager

RK



Department: Planning and Demographics
Date: April 9, 2024

Date: April 9, 2024
Report For: City of Surrey

Development Impact Analysis on Schools For:

Application #: 22 0238 00 (Updated April 2024)

The proposed development of 21 Townhouse units are estimated to have the following impact on elementary and secondary schools within the school regions.

School-aged children population projection	18	

Projected Number of Students From This Development In:		
Elementary School =	10	
Secondary School =	5	
Total Students =	15	

Current Enrolment and Capacities:		
Sunnyside Elementary		
Enrolment	642	
Operating Capacity	654	
# of Portables	0	
Grandview Heights Secondary		
Enrolment	1702	
Operating Capacity	1500	
# of Portables	8	

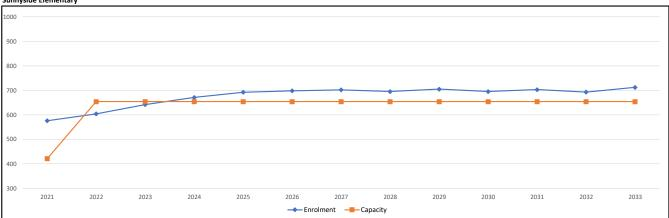
Summary of Impact and Commentary

The following tables illustrate the historical, current and future enrolment projections including current/approved ministry operating capacity for the elementary and secondary schools serving the proposed development.

A new Sunnyside Elementary was opened September 2013 on the east side of Highway 99. The district recently completed an 8 classroom addition to help relieve some of the enrolment pressure. As of September 2023, the school is operating at 98% capacity.

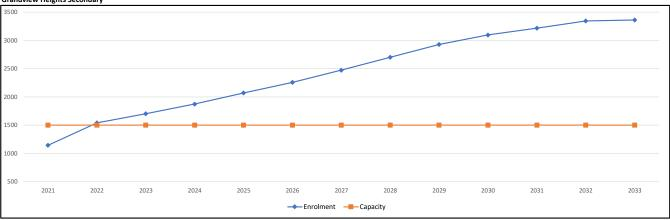
To relieve the pressure at Earl Marriot Secondary school, a new 1500 capacity high school, Grandview Heights Secondary, located on 26th Ave next to the existing Pacific Heights Elementary opened in September 2021. The school is operating above capacity and enrolment is projected to grow in the next 10 years putting additional pressure on the District to fund portables and as a result, the District has requested as part of their 2024/2025 Capital Plan submission to the Ministry a 500 capacity addition for the school, targeted to open in 2029. There has been no Ministry funding approval for this project.

Sunnyside Elementary



Note: If this report is provided in the months of October, November and December, the 10-year projections are out of date and they will be updated in January of next year.

Grandview Heights Secondary



Note: If this report is provided in the months of October, November and December, the 10-year projections are out of date and they will be updated in January of next year.

Population: The projected population of children aged 0-17 impacted by the development. **Enrolment:** The number of students projected to attend the Surrey School District ONLY.

Appendix IV

8.0 TREE PRESERVATION SUMMARY

Surrey Project No: N/A

Address: 2635 158 St, Surrey, B.C., V3S 0B7

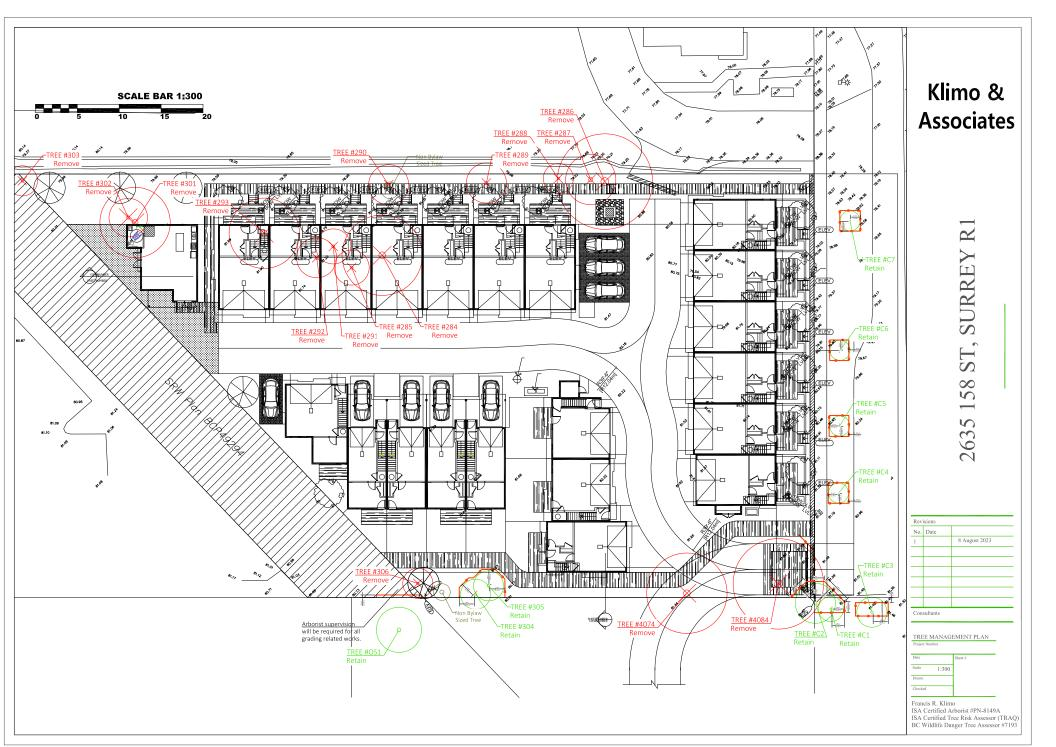
Registered Arborist: Francis Klimo

On-Site Trees	Number of Trees
Protected Trees Identified	25
(on-site and shared trees, including trees within boulevards and proposed streets and lanes,	
but excluding trees in proposed open space or riparian areas and non-bylaw protected trees)	
Protected Trees to be Removed	16
Protected Trees to be Retained	9
(excluding trees within proposed open space or riparian areas)	
Total Replacement Trees Required:	
Alder & Cottonwood Trees Requiring 1 to 1 Replacement Ratio	
7 X one (1) = 7	7
All other Trees Requiring 2 to 1 Replacement Ratio	
9 X two (2) = 18	18
Replacement Trees Proposed	28
Replacement Trees in Deficit	0
Protected Trees to be Retained in Proposed [Open Space / Riparian Areas]	N/A

Off-Site Trees	Number of Trees
Protected Off-Site Trees to be Removed	0
Total Replacement Trees Required:	
Alder & Cottonwood Trees Requiring 1 to 1 Replacement Ratio	
0 X one (1) = 0	0
All other Trees Requiring 2 to 1 Replacement Ratio	
0 X two (2) = 0	0
Replacement Trees Proposed	0
Replacement Trees in Deficit	0

Summary, report and plan prepared and submitted by:

Francis Kelmo	April 30, 2024
(Signature of Arborist)	Date



CITY OF SURREY

(the "City")

DEVELOPMENT VARIANCE PERMIT

NO.: 7922-0238-00

		110 /922-0230-0
Issued	d To:	
		(the Owner)
Addre	ess of C	Owner:
1.	statu	development variance permit is issued subject to compliance by the Owner with all tes, by-laws, orders, regulations or agreements, except as specifically varied by this lopment variance permit.
2.	witho	development variance permit applies to that real property including land with or out improvements located within the City of Surrey, with the legal description and address as follows: Parcel Identifier: 028-814-509 Lot 2 Section 23 Township 1 New Westminster District Plan BCP50475 2635 - 158 Street
		(the "Land")
3.	(a)	If the civic addresses change, the City Clerk is directed to insert the new civic addresses for the Land, as follows:
4.	Surre	ey Zoning By-law, 1993, No. 12000, as amended is varied as follows:
	(a)	In Subsection F. Yards and Setbacks of Part 22 Multiple Residential 30 Zone, the minimum north side yard setback is reduced from 6.0 metres to 3.0 metres to building face at the ground floor level, and from 6.0 metres to 2.24 metres to

(b) In Subsection F. Yards and Setbacks of Part 22 Multiple Residential 30 Zone, the minimum east front yard setback is reduced at 2nd and 3rd floor levels from 4.5 metres to 3.59 metres to building face, and to 3.43 metres for the canopy for Building 1; and

building face at the 2nd and 3rd floor levels for Building 1;

- (c) In Subsection F. Yards and Setbacks of Part 22 Multiple Residential 30 Zone, the minimum south side yard setback is reduced from 6.0 metres to 3.0 metres to building face at the ground floor level, and from 6.0 metres to 2.39 metres to building face at the 2nd and 3rd floor levels for Building 2.
- This development variance permit applies to only that portion of the buildings and structures on the Land shown on Schedule A which is attached hereto and forms part of this development variance permit. This development variance permit does not apply to additions to, or replacement of, any of the existing buildings shown on attached Schedule A, which is attached hereto and forms part of this development variance permit.
- 6. The Land shall be developed strictly in accordance with the terms and conditions and provisions of this development variance permit.
- 7. This development variance permit shall lapse if the Owner does not substantially start any construction with respect to which this development variance permit is issued, within two (2) years after the date this development variance permit is issued.
- 8. The terms of this development variance permit or any amendment to it, are binding on all persons who acquire an interest in the Land.
- 9. This development variance permit is not a building permit.

AUTHORIZING RESOLUTION PASSED BY THE COUNCIL/DELEGATED OFFICIAL, THE DAY OF $\,$, 20 $\,$.

ISSUED THIS DAY OF , 20 .

Mayor – Brenda Locke	
•	
City Clerk – Jennifer Ficocelli	

