

CORPORATE REPORT

NO: R048 COUNCIL DATE: March 12, 2018

REGULAR COUNCIL

TO: Mayor & Council DATE: March 7, 2018

FROM: General Manager, Planning & Development FILE: 6520-20 (Rosemary

General Manager, Engineering Heights Central)

SUBJECT: Rosemary Heights Central - Suburban Pocket Land Use Review

RECOMMENDATION

The Planning & Development Department and the Engineering Department recommend that Council:

- 1. Receive this report for information;
- 2. Approve proposed amendments to a portion of the Rosemary Heights Central Neighbourhood Concept Plan, as shown in Appendix "I;" and
- 3. Allow pending applications within the Rosemary Heights Central Neighbourhood Concept Plan area to proceed to Council for consideration.

INTENT

This report provides the results of community engagement efforts pertaining to land use and infrastructure within the suburban pocket of the Rosemary Heights Central Neighbourhood Concept Plan (the "RHC NCP"), and seeks Council's approval to amend associated land uses.

BACKGROUND

In response to community concerns associated with several development applications in the RHC NCP, on June 12, 2017 Council authorized staff to undertake a land use review of the areas designated as "Suburban" in the RHC NCP (the "suburban pocket"). The suburban pocket area is identified in Appendix "II." Along with the suburban pocket review, staff was also asked to evaluate traffic impacts and road network implications associated with all currently proposed land use amendments in the RHC NCP (Corporate Report R130; 2017).

The RHC NCP was approved in 1996 with a wide range of residential housing types, including garden apartments, townhouses, single family small lots and larger suburban lots. The RCH NCP process identified a suburban designation in the plan's central core based on residents' preferences to maintain an area with a suburban large-lot character.

Seventy six percent of the units in RHC NCP have been built out, largely in accordance with the plan. Of the remaining 24% of the units, 19% are under application. These current applications include requests for plan amendments as listed below and shown in detail in "Appendix III:"

- Six applications located in different parts of the suburban pocket each requesting subdivision of large suburban lots into urban single-family lots; and
- Three applications located outside the suburban pocket each involving large tracts of land (7915-0401-00: The McDonald Lands; 7916-0708-00: The Retreat Centre Lands; and 7914-0255-00).

Although public feedback opportunities are provided with each rezoning application, a focused review of the suburban pocket was needed because there are multiple NCP amendment applications dispersed throughout the suburban pocket and not consolidated in one development application. Given the number and distribution of amendment applications throughout the suburban pocket, the land use review was intended to determine the proportion of residents who preferred preservation of the suburban character of the area, compared to those that wanted to see increases in density.

DISCUSSION

Suburban Pocket Land Use Review

The initial consultation process for the suburban pocket included an open house, survey and several meetings with landowners.

Initial Land Use Options

Four land use options were developed to gauge the density preferences of suburban pocket landowners. Options including no change, moderate change, and significant change were presented to suburban pocket land owners in an initial survey following an August 30, 2017 open house. The four land use options for the suburban pocket are summarized below and illustrated in Appendix "IV:"

- Option A No Change: This option proposed maintenance of the existing Council approved half acre (2 units per acre [u.p.a.]) land use designation for the suburban pocket, and no change to the road network which included maintaining mid-block cul-de-sacs on 156 Street and the cul-de-sac on 36 Avenue.
- Option B Maintain Half Acre Core and Introduce Gentle Edge Densification: This option proposed a quarter-acre designation (4 u.p.a.) at the north and south ends of the suburban pocket, and maintained the half acre (2 u.p.a.) designation along 156 Street. This option also preserved the existing neighbourhood street network as noted above.
- Option C Introduce Gentle Suburban Densification throughout the Suburban Pocket: This option proposed a quarter acre (4 u.p.a.) designation throughout the suburban pocket, and maintained the existing neighbourhood street network as noted above.
- **Option D Urban Densification throughout the Suburban Pocket:** This option proposed an urban residential designation (up to 6 u.p.a.) throughout the suburban

pocket, and the opening of street closures on 36 Avenue and 156 Street to provide road connectivity required to support higher urban densities.

Revised Suburban Land Use Options

The initial feedback on the four options showed that respondents wanted to see the suburban character of the suburban pocket maintained, and were supportive of gentle suburban densification in specific areas of the suburban pocket only. There was strong preference to maintain the half acre designation (2 u.p.a.) along 156 Street, and gentle suburban densification through a quarter acre designation (4 u.p.a.) at the north and along the west side of the suburban pocket as shown in Option B. As a next step, Option B was further refined and two suburban options were developed and presented at a second open house on December 5, 2017.

The refined suburban options were generally similar. Both options proposed the half-acre designation be maintained along the portion of 156 Street to the south of 36 Avenue, and a new quarter-acre designation be introduced to the north of 34 Avenue and on to the west of the half-acre designation, along the new 155 Street that is to the north of 34 Avenue.

There was one main difference between the two suburban options: one option introduced the quarter-acre designation facing 34 Avenue and 36 Avenue, and the other option maintained the half-acre designation at those locations. The two refined suburban options are shown in Appendix "V."

Preferred Land Use Option

In response to stakeholder feedback, staff developed a Preferred Land Use Option (the "Option"). The Option includes maintenance of some half-acre areas and the introduction of quarter-acre designations along the north and west side of the suburban pocket. The designations are described below and shown in Appendix "VI:"

- **Suburban Half-Acre Residential:** This designation proposes the maintenance of the "Suburban Half-Acre Residential" Designation, which was approved under the RHC NCP. Within the suburban pocket, this designation is located along the portion of 156 Street between 34 and 36 Avenue and along the portion of 155 Street that is to the south of 34 Avenue. It is anticipated that lots created under this designation will comply with the Half-Acre Residential (RH) Zone.
- **Suburban Quarter Acre Residential:** This new designation is proposed for the area to the north of 36 Avenue and also along portions of the west side of the suburban pocket that are north of 34 Avenue. It is anticipated that lots created under this designation will comply with the Quarter-Acre Residential (RQ) Zone.

Quarter-acre sized lots were already approved under application number 7915-0129-00. These lots were 850m² (9,150ft²) in size, and based on a gross density calculation to allow dedication of a new north south road. This gross density calculation can be applied to the remaining lots to the north along the same street, in order to provide appropriate road dedication.

Public Feedback Outside the Suburban Pocket

As part of the review, residents from the broader community also provided comments related to infrastructure capacity beyond the suburban pocket. A majority of responses from residents outside of the suburban pocket indicated a desire for no NCP amendments or new development within the RHC NCP because of concerns related to infrastructure capacity, including regional traffic congestion and school capacity. Comments related to NCP amendment applications outside of the suburban pocket have been compiled and will be included in future Corporate Reports, as they relate to each specific development application.

Other Plan Review Elements

In addition to examining potential land use changes for the suburban pocket, the review also included an evaluation of associated school capacity, park requirements and transportation implications. These elements are discussed below.

School Capacity

The proposed land use changes for the suburban pocket would add an estimated 19 additional students to the RHC NCP upon full build out of the suburban pocket: 13 elementary students and six secondary students. The Surrey School District has confirmed that this small number of additional students could be accommodated in the area's existing elementary schools, with approximately 10 going to Rosemary Heights Elementary School and three to Morgan Elementary School based on existing school catchment area boundaries.

While the area's elementary schools are nearing functional capacities and limit future service potential in the area, the new Grandview Heights Secondary School is targeted to open in September 2020, and will relieve area pressure by increasing capacity by 1,500 students.

Parkland

Population resulting from the suburban pocket proposed preferred land use option does not result in additional requirements for parkland.

Transportation Review - Suburban Pocket

Traffic conditions and road network implications associated with suburban pocket land use changes were undertaken as part of the transportation review. A comprehensive survey of current traffic conditions in the neighbourhood involving eight intersection counts was undertaken during May and June 2017. The survey found that the maximum increase of 36 single family homes within the area would equate to approximately 27 additional vehicle trips in the morning peak times, and 36 additional vehicle trips in the afternoon peak times. Using nationally accepted traffic generation rates for single family homes, it was determined that the estimated increase in traffic associated with the preferred land use option would have a minimal impact on neighbourhood traffic.

For the road network, areas of interest for the neighbourhood included the status of the opposing cul-de-sacs on 36 Avenue and 156 Street between 34 Avenue and 36 Avenue, and whether these would be opened as part of the process for the different development applications. These cul-desacs were implemented as part of the 1996 RHC NCP to help reduce the impact of through traffic

within the neighbourhood. The proposed suburban pocket land use changes and resulting traffic generation rates do not necessitate the need to open the cul-de-sacs.

<u>Transportation Review - Beyond the Suburban Pocket</u>

While not the focus of the neighbourhood engagement described in this report, application 7916-0708-00 (Retreat Centre Lands) for approximately 278 townhouses and 23 single family lots has been of significant interest to the community. Both through the City's survey and open house (hosted on December 5, 2017), participants expressed concerns about this development. Staff took the opportunity at the open house to provide information on the estimated traffic impacts of this development proposal. Staff concluded that the additional traffic did not result in volumes atypical for local roads or volumes that would necessitate opening the cul-de-sacs on 36 Avenue and 156 Street. The development application process for this site will allow opportunity for further public input. This application has not yet proceeded to Council for consideration.

Residents also raised concerns about the impact of additional development traffic on the wider road network, in particular, the 152 Street Interchange at Highway 99 (the "Interchange"). Improvements to the Interchange are contained within the Engineering Department's 10 Year Servicing Plan, assuming joint funding with the Province of British Columbia, which owns and operates the interchange. Provincial funding has not been confirmed at this time.

SUSTAINABILITY CONSIDERATIONS

The proposed suburban pocket amendments to RHC NCP will assist or maintain in achieving the following Desired Outcomes (DO) and Strategic Directions (SD) of the City's Sustainability Charter 2.0:

Built Environment and Neighbourhoods

- **DO4:** Surrey's neighbourhoods are safe, accessible, well-connected, walkable and bike friendly.
- **DO6:** Land is used efficiently and sensitively, and development minimizes the impacts on the natural environment, viewscapes, agricultural land and urban wildlife.
- **SD2:** Prioritize redevelopment of existing urban areas over greenfield development.
- **SD4:** Continue to plan and develop a transportation and mobility network (including active transportation) that supports safety, placemaking and integration of neighbourhoods.

Infrastructure

DO2: Infrastructure systems provide safe, reliable and affordable services.

Education and Culture

DO5: Surrey's educational institutions and libraries are integrated into the community, and have sufficient capacity to accommodate residents as well as attract people from other areas.

CONCLUSION

In response to community concerns associated with several development applications in RHC NCP, Council authorized staff to undertake a land use review of the suburban pocket, and to also evaluate traffic impacts and road network implications associated with proposed land use amendments in the RHC NCP.

As part of the review process, City staff consulted neighbourhood residents in the development of a Preferred Land Use Option for the suburban pocket. The Option allows for limited suburban densification, through introduction of quarter-acre sized lots within portions of the suburban pocket. The recommended Option will minimally impact streets, schools and parkland capacities.

The consultation process showed that there were concerns from the broader community related to development applications outside the suburban pocket, as well as comments about traffic on the wider road network, in particular the 152 Street Interchange at Highway 99. The public feedback for areas outside the suburban pocket will be included in future reports to Council, as it pertains to each specific development application.

Based on the above discussion and findings it is recommended that Council:

- Receive this report for information;
- Approve proposed amendments to a portion of the Rosemary Heights Central Neighbourhood Concept Plan, as shown in Appendix "I;" and
- Allow pending applications within the Rosemary Heights Central Neighbourhood Concept Plan area to proceed to Council for consideration.

Original signed by Jean Lamontagne General Manager, Planning & Development Original signed by Fraser Smith, P.Eng., MBA General Manager, Engineering

PH/PB/ss

Appendix "I" Proposed Amendment Area in the Rosemary Heights Central NCP

Appendix "II" Location of the Suburban Pocket

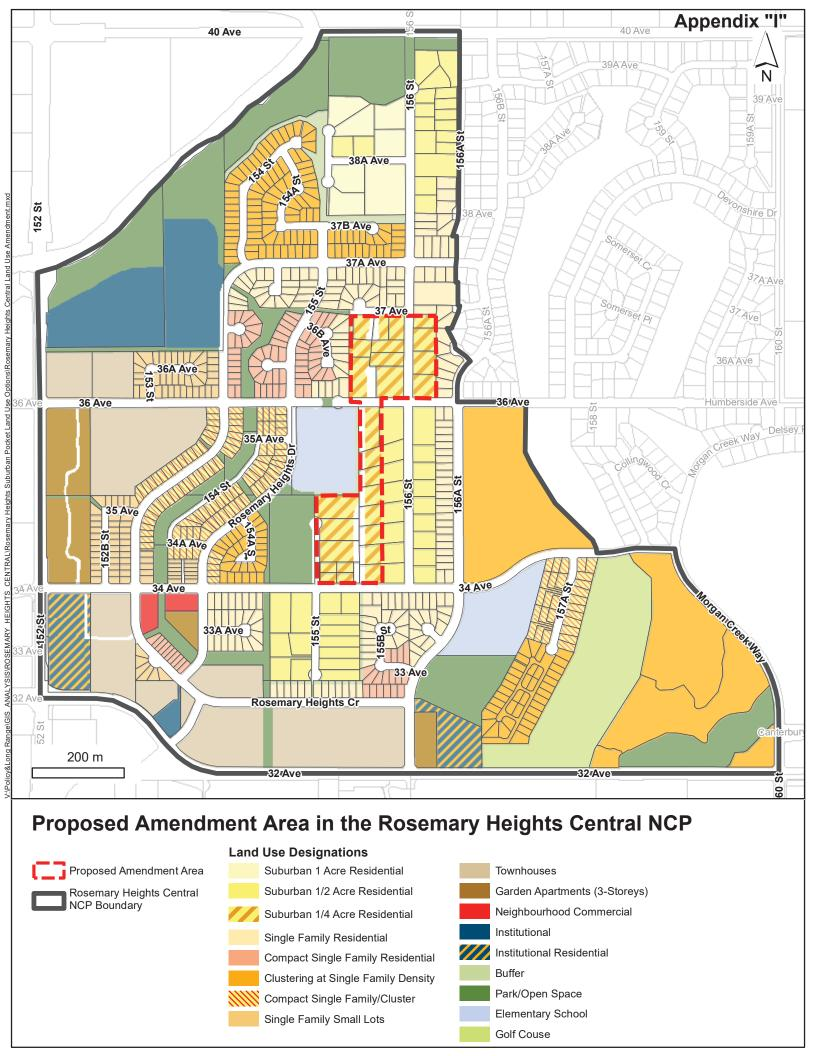
Appendix "III" Development Applications in the Rosemary Heights Central NCP

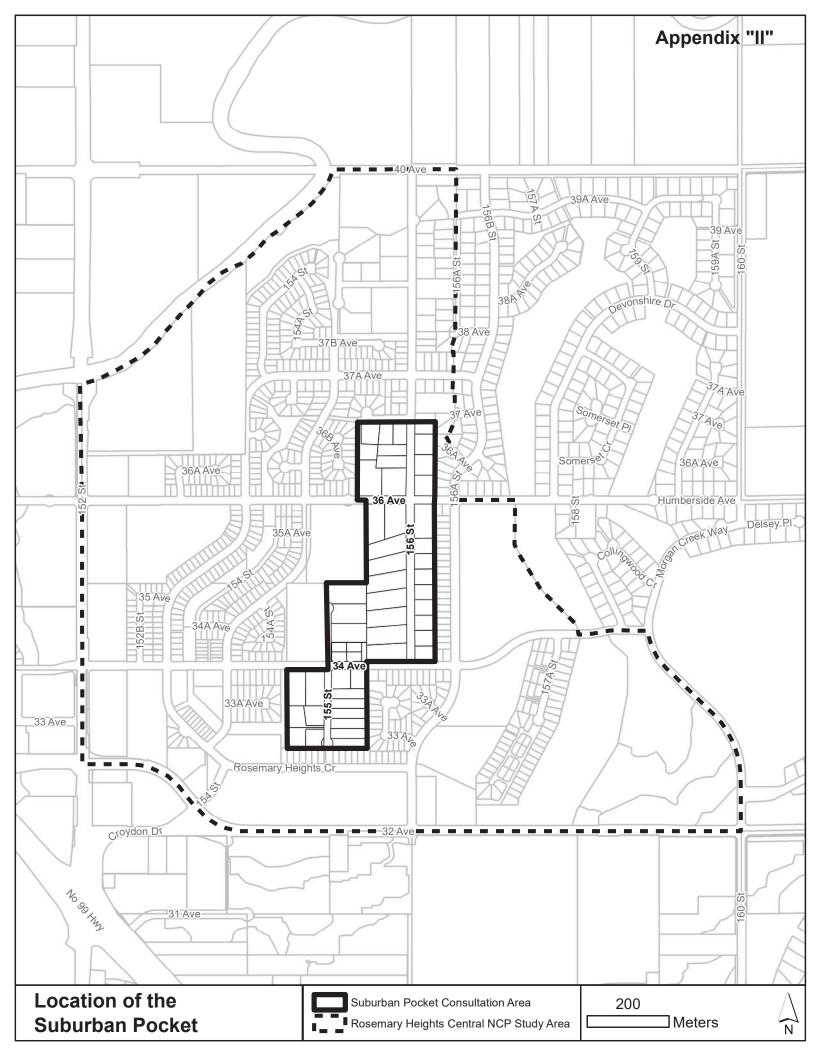
Appendix "IV" Initial Land Use Options for the Suburban Pocket

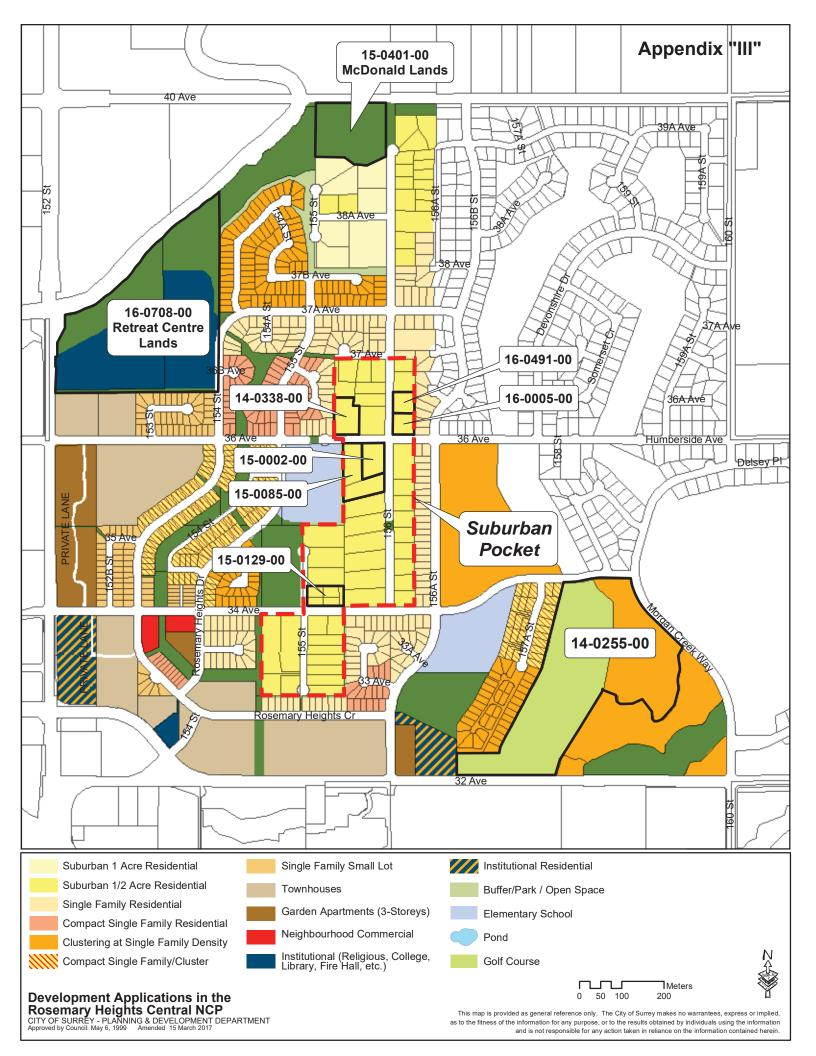
Appendix "V" Revised Suburban Land Use Options

Appendix "VI" Preferred Land Use Option for the Suburban Pocket

v:\wp-docs\restrict\2018\jan-mar\rosemary heights central – suburban pocket land use review.docx







Initial Land Use Options for the Suburban Pocket



Option C: Introduce Gentle Suburban Densification Throughout Pocket



Option B: Maintain Half Acre Core and Introduce Gentle Edge Densification

37 Ave

36 Ave

36 Ave

36 Ave

Remains
Closed

Keep

156 St

Closed

Closed

Closed

Closed

Aupa

33 Ave

Aupa

33 Ave

Aupa

34 Ave

Aupa

35 Ave

Aupa

36 Ave

Remains
Closed

Closed

Closed

Aupa

36 Ave

Aupa

37 Ave

Aupa

36 Ave

Remains

Closed

Aupa

37 Ave

Aupa

38 Ave

Aupa

38 Ave

Aupa

39 Ave

Aupa

30 Ave

Aupa

Au

Option D: Urban Densification Throughout Pocket







