

City of Surrey ADDITIONAL PLANNING COMMENTS Application No.: 7921-0174-01

Planning Report Date: April 22, 2024

PROPOSAL:

NCP Amendment from Medium Density
 Townhouse and Riparian Area to High Density
 Townhouse, Riparian Area, and Detention Pond and for changes to the local road network

• Development Variance Permit

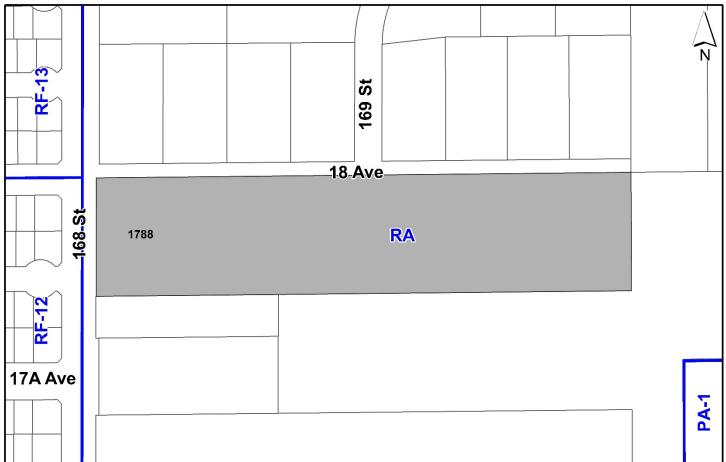
to permit the development of 123 townhouse units, and a detention pond

LOCATION: 1788 168 Street

ZONING: RA
OCP DESIGNATION: Urban

NCP DESIGNATION: Medium Density Townhouse and

Riparian Area



RECOMMENDATION SUMMARY

• Approval for Development Variance Permit (DVP) to proceed to Public Notification.

DEVIATION FROM PLANS, POLICIES OR REGULATIONS

- Proposing an amendment to the Darts Hill Neighbourhood Concept Plan (NCP) from Medium Density Townhouse and Riparian Area to High Density Townhouse, Riparian Area, and Detention Pond, as well as adjustments to the road network.
- Proposing to reduce the eastern setback requirements of the RM-30 Zone, from 6 metres to 4.5 metres, and to allow parking within the setbacks along the south portion of the site.

RATIONALE OF RECOMMENDATION

- The proposal complies with the Urban designation in the Official Community Plan (OCP).
- The proposal partially complies with the Medium Density Townhouse and Riparian Area designation in the Darts Hill Neighbourhood Concept Plan (NCP). An NCP amendment is proposed. The previous report included an amendment for the Detention Pond and adjusted the road network. This amendment includes slightly increasing the detention pond site and proposes to change the designation of the developable portion of the site from Medium Density Townhouses to High Density Townhouses.
- The proposal complies with the General Urban designation in the Metro Vancouver Regional Growth Strategy (RGS).
- The proposed density and building form are appropriate for this part of Darts Hill.
- The proposal complies with the Development Permit requirements in the OCP for Sensitive Ecosystems (Streamside Areas).
- The proposal complies with the Development Permit requirements in the OCP for Form and Character.
- The proposed setbacks achieve a more urban, pedestrian streetscape in compliance with the Darts Hill Neighbourhood Concept Plan (NCP) and in accordance with the Development Permit (Form and Character) design guidelines in the OCP.
- The applicant will provide a density bonus amenity contribution consistent with the Tier 2 Capital Projects Community Amenity Contributions (CACs), in support of the requested increased density.
- The proposed building achieves an attractive architectural built form, which utilizes high
 quality, natural materials and contemporary lines. The street interface has been designed to a
 high quality to achieve a positive urban experience between the proposed building and the
 public realm.

- The site for the pond is now larger than originally planned for, and the site had to be adjusted to accommodate this. The original proposal had the pond site with 91 metres width, then it was readjusted to 94 metres, and the final version is now 98 metres. With that pond change, the 123 units are still being accommodated on the site, but the overall density has increased, since the developable area has decreased. This requires an NCP amendment on the designation for the developable portion, from Medium Density Townhouses to High Density Townhouses.
- The proposed reduction of the streamside setback from 15 metres to 10 metres from top of bank complies with the Riparian Areas Protection Regulation (RAPR) setback. The proposed detention pond to the east has high ecological value and the overall enhancement area around the pond is larger than the habitat loss. This was previously considered by Council, and no further reductions are proposed.
- The proposed free-standing sign has been comprehensively designed to be integrated with the design of the building and provides a comprehensive look for the development.

RECOMMENDATION

The Planning & Development Department recommends that:

- 1. Council approve Development Variance Permit No. 7921-0174-01 (Appendix V) varying the following, to proceed to Public Notification:
 - (a) to reduce the minimum rear yard (east) setback of the RM-30 Zone from 6.0 metres to 4.5 metres to the principal building face; and
 - (b) to allow parking within the required setback area of the RM-30 Zone, along the southern portion of the site.
- 2. Council instruct staff to resolve the following issues prior to final approval:
 - (a) ensure that all engineering requirements and issues including restrictive covenants, dedications, and rights-of-way where necessary, are addressed to the satisfaction of the General Manager, Engineering;
 - (b) submission of a subdivision layout to the satisfaction of the Approving Officer;
 - (c) resolution of all urban design issues to the satisfaction of the Planning and Development Department;
 - (d) submission of a finalized landscaping plan and landscaping cost estimate to the specifications and satisfaction of the Planning and Development Department;
 - (e) submission of a finalized tree survey and a statement regarding tree preservation to the satisfaction of the City Landscape Architect;
 - (f) the applicant satisfy the deficiency in tree replacement on the site, to the satisfaction of the Planning and Development Department;
 - (g) submission of a finalized Ecosystem Development Plan and Impact Mitigation Plan to the satisfaction of City staff;
 - (h) conveyance of riparian areas and Biodiversity Conservation Strategy areas to the City;
 - (i) the applicant provide a density bonus amenity contribution consistent with the Tier 2 Capital Projects CACs in support of the requested increased density, to the satisfaction of the General Manager, Planning and Development Department;
 - (j) demolition of existing buildings and structures to the satisfaction of the Planning and Development Department;
 - (k) submission of an acoustical report for the units adjacent to 168 Street and registration of a Section 219 Restrictive Covenant to ensure implementation of noise mitigation measures;

- (l) Registration of a Section 219 Restrictive Covenant to adequately address the City's needs with respect to public art, to the satisfaction of the General Manager Parks, Recreation and Culture and with respect to the City's Affordable Housing Strategy and Tier 1 Capital Project CACs, to the satisfaction of the General Manager, Planning & Development Services; and
- (m) registration of a Section 219 Restrictive Covenant to ensure the buildings are constructed to meet Zero Carbon Incentive requirements as identified in the Darts Hill Neighborhood Concept Plan (NCP), and that a bond will be collected for 1% of construction hard costs.
- 3. Council pass a resolution to amend the Darts Hill Neighbourhood Concept Plan (NCP) to redesignate the land from Medium Density Townhouse and Riparian Area to High Density Townhouse, Riparian Area, and Detention Pond, and for changes to the road network and riparian area when the project is considered for final adoption. The amendment also involves the removal of the detention pond on the lands to the south, and the redesignation of those lands from Detention Pond and Detention Pond Grading to Park and Natural Areas.

SITE CONTEXT & BACKGROUND

Direction	Existing Use	NCP Designation	Existing Zone
Subject Site	Vacant land (single	Medium Density	RA
	family dwelling	Townhouse and	
	demolished)	Riparian Area	
North (Across 18 Avenue):	Single family dwellings	Medium Density	RA
		Townhouse and	
		Semi-Detached	
		Residential	
East:	Vacant land	Park & Natural	RA
		Areas, and Detention	
		Pond	
South:	Vacant land and single	Park & Natural	RA
	family dwelling	Areas, and Detention	
		Pond	
West (Across 168 Street):	Single family small	Low Density	RF-12
	lots	Residential (6-10	
		upa) [Sunnyside	
		Heights NPC]	

Context & Background

• The site is currently vacant, with the previous single family house recently demolished. The site is currently zoned "One Acre Residential Zone (RA)". The site is designated Urban in the Official Community Plan (OCP), and Medium Density Townhouse and Riparian Area in the Darts Hill Neighbourhood Concept Plan (NCP).

- The site has a total gross area of 33,650 square metres (8.32 acres), sloping downward from north to south.
- There are several watercourses on the eastern portion of the site, as well as along the south portion of the site. The applicant proposes to move the detention pond currently shown in the NCP on the adjacent site to the east, into the subject site, occupying the eastern portion of the property. The detention pond area has been increased from when Council considered the application originally. This is due to the compensation works required for the pond, as approved by Ministry of Forests, Lands and Natural Resource Operations. The other smaller riparian area on the south portion of the site is proposed to be conveyed to the city at no cost for preservation purposes.
- The original proposal was considered by Council at the Regular Council Land Use meeting on October 03, 2022, and the rezoning to RM-30 received Third Reading at the Regular Council Public Hearing meeting on November 28, 2022.

DEVELOPMENT PROPOSAL

Planning Considerations

- The applicant is proposing to rezone the western portion of the site from "One Acre Residential Zone (RA)" to "Multiple Residential 30 Zone (RM-30)", and a Development Permit for Form and Character to allow a townhouse complex with 123 units.
- The application also proposes an amendment to the Darts Hill NCP to move the detention pond onto the subject site, to redesignate the developable lands from Medium Density Townhouse to High Density Townhouse, as well as for changes to local road network and riparian area. The amendment also proposes to redesignate the lands to the south from Detention Pond and Detention Pond Grading to Park and Natural Areas.

	Proposed
Lot Area	
Gross Site Area:	33,650 square metres
Road Dedication:	6,110 square metres
Undevelopable Area:	9,210 square metres (pond and riparian areas)
Net Site Area:	18,330 square metres
Number of Lots:	3 (townhouses, pond and riparian)
Building Height:	12 metres
Unit Density:	67 units per hectare (27.1 units per acre)
Floor Area Ratio (FAR):	0.90
Floor Area	
Residential:	17,111 square metres
Total:	17,111 square metres
Residential Units:	
3-Bedroom/townhouses:	123 units
Total:	123 units

Application No.: 7921-0174-01

Page 7

- The site consists of 123 townhouse units, all proposed with three-bedrooms and side by side double garages. Units face 18 Avenue and 168 Street and face the park to the south. The interface to the east has one side-of-unit condition, and the other units are facing east, adjacent to a pathway bordering the proposed detention pond.
- No major changes are proposed from the application originally considered by Council.

Referrals

Engineering:

The Engineering Department has no objection to the project subject to the completion of Engineering servicing requirements as outlined in Appendix II.

School District:

The School District has advised that there will be approximately 109 school-age children generated by this development, of which the School District has provided the following expected student enrollment.

59 Elementary students at Edgewood / Ta'talu Elementary School 32 Secondary students at Earl Marriott Secondary School

(Appendix III)

Note that the number of school-age children is greater than the expected enrollment due to students attending private schools, home school or different school districts.

The applicant has advised that the dwelling units in this project are expected to be constructed and ready for occupancy by Spring 2025.

Parks, Recreation & Culture:

- The closest active park is planned to be 200 meters north of the development site along 169 Street. The closest natural area is planned to be adjacent to the development site to the south and east, as part of the Darts Hill Neighbourhood Concept Plan (NCP).
- Revisions are required to the Ecosystem Development Plan (EDP), to reflect the correct streamside setbacks, habitat gain and loss and proposed variances. An Impact Mitigation Plan is also to be provided in support of the proposal.
- Water Act Approval, and any associated changes must be incorporated in the final EDP.

Ministry of Forests, Lands and Natural Resource Operations

Change Order approval under the <u>Water Sustainability Act</u> received. This is for the watercourses where the pond is proposed. The pond is being considered for compensation of the watercourses, and the size had to be increased to meet WSA requirements.

Surrey Fire Department:

No concerns.

Transportation Considerations

• The applicant is required to dedicate land for road widening along the north and western portions of the site for 18 Avenue and 168 Street, for a total of 6110 square metres of area.

- Access is proposed on 18 Avenue, and it is proposed to align with 169 Street to the north.
- The applicant is proposing 5 additional visitor parking spaces on-site in excess of the Zoning By-law requirement, to assist in replacing some of the on-street parking that has been eliminated with the proposed road network changes.
- Given the changes proposed with the addition of the detention pond on the eastern portion of the site, staff support the amendments proposed to the Darts Hill NCP for the road network changes.
- The site has access to a multi-use pathway on the west side of 168 Street, across the street from the site. The closest transit route is over 1 kilometre away on 24 Avenue to the north, and King George Boulevard to the west.
- Transportation is proposing a reduced road dedication width along 168 Street, and the
 applicant will be required to revise and adjust the site plan to reflect this as a condition of
 approval of the subject application.
- No changes are proposed from the previous proposal regarding access, parking and road dedications.

Parkland and/or Natural Area Considerations

- The proposal includes the voluntary conveyance to the City of a small riparian area on the south portion of the site.
- Appropriate setbacks to future parkland to the south are provided.

Sustainability Considerations

- The applicant has met all of the typical sustainable development criteria, as indicated in the Sustainable Development Checklist.
- In addition, the applicant is also providing the Zero Carbon Incentive requirements for increased density in accordance with the provisions in the Darts Hill NCP. For the Medium Density Townhouses designation, this allows the density to be increased from 20 units per acre to 24 units per acre, and for the High Density Townhouses designation, this allows the density to be increased from 25 units per acre to 30 units per acre.
- The Zero Caron Incentive means the development has 100% operational energy needs met with non-polluting heating, hot water and cooking. The buildings are not connected to a fossil fuel supply grid. This will be secured through a Restrictive Covenant.

POLICY & BY-LAW CONSIDERATIONS

Regional Growth Strategy

• The site is designated General Urban in the Regional Growth Strategy (RGS), and the proposal complies with the designation.

Official Community Plan

Land Use Designation

- The site is designated Urban in the Official Community Plan (OCP).
- The proposal complies with the Urban designation in the OCP, which permits residential uses of densities up to 72 units per hectare (30 units per acre) within Secondary Land Use Plans.

Secondary Plans

Land Use Designation

- The site is designated Medium Density Townhouses and Riparian Area in the Darts Hill NCP, with several roads planned through the site.
- The proposal includes an amendment to the NCP to include a Detention Pond on the eastern portion of the site, remove the Detention Pond and Detention Pond Grading from the lands to the east (redesignate to Park and Natural Areas), and to redesignate the developable portion of the site from Medium Density Townhouse to High Density Townhouse.
- The proposal also proposes changes to the local road network, by removing some of the internal roads shown in the NCP. This is due to the developable area being reduced with the introduction of the pond, and to maximize the riparian area protections.

Amendment Rationale

- The proposal includes the relocation of the detention pond currently identified in the NCP on the adjacent property to the east at 1675 170 Street onto the subject site, as well as an amendment to the road network and riparian areas.
- The NCP identified off-site detention pond is proposed to be moved onto the subject site, to allow for required servicing to facilitate the development of the subject site. This will also allow other properties within the same catchment area to proceed with development, as the site where the pond was originally identified is not currently available for this use.
- The riparian areas are proposed to reflect the environmental assessment done for this proposal and be adjusted accordingly.
- The road network has been modified, to reflect the proposed pond location, and provide one combined site for development.
- As the pond site needed to be larger than originally planned, and the developable site is smaller, the density on the site has increased. To support the proposed density, which still has the same 123 townhouse units proposed, an amendment is required from Medium Density Townhouse to High Density Townhouse.

• The proposed development will be subject to the Tier 2 Capital Plan Project CACs for proposed density greater than the Secondary Plan designation, as described in the Community Amenity Contribution section of this report.

Zoning By-law

- The applicant proposes to rezone the subject site from "One-Acre Residential Zone (RA)" to "Multiple Residential 30 Zone (RM-30)". No changes from the original proposal are needed.
- At the Regular Council Public Hearing Meeting on November 28, 2022, Council granted Third Reading to Rezoning By-law No. 20765, and supported the following variances:
 - o to reduce the minimum east rear yard and south side yard setback of the RM-30 Zone from 6.0 metres to 3.0 metres to the principal building face, for units No. 78, 91, 117, 118, 119, 120, 121, 121 and 123;
 - o to reduce the side yard setback from 6 metres to 1.0 metre for parking space No. 10; and
 - to increase the maximum height of the Indoor Amenity Space Building of the RM-30 Zone from 11 metres to 11.3 metres.
 - o In Subsection B1. Streamside Setbacks Areas, of Part 7A Streamside Protection, the minimum setback from the top of bank of a Class B Channelized Stream is varied from 15 metres to 10 metres at the narrowest point.
- The previously proposed variances are still applicable to the revised proposal, and two additional variances are proposed to accommodate the updated site plan.

Setback Variance

- The applicant is requesting the following additional variances:
 - to reduce the minimum east yard setback of the RM-30 Zone from 6.0 metres to 4.5 metres to the principal building face; and
 - o to allow parking within the setbacks in the RM-30 Zone, along the southern portion of the site.
- The east setback is proposed to be reduced to 4.5 metres for backyard conditions. As the site is adjacent to a detention pond, there are no privacy concerns. Residents will also have additional outdoor space on the proposed rooftop decks.
- Visitor parking within the setbacks is proposed adjacent the riparian areas along the south portion of the site. This would not impact any adjacent neighbours.
- Staff support the requested variances to proceed for consideration.

Capital Projects Community Amenity Contributions (CACs)

• On December 16, 2019, Council approved the City's Community Amenity Contribution and Density Bonus Program Update (Corporate Report No. R224; 2019). The intent of that report was to introduce a new City-wide Community Amenity Contribution (CAC) and updated

Density Bonus Policy to offset the impacts of growth from development and to provide additional funding for community capital projects identified in the City's Annual Five-Year Capital Financial Plan. A fee update has been approved in March 2024, under Corporate Report No.Ro46;2024.

- The proposed development will be subject to the Tier 2 Capital Plan Project CACs for proposed density greater than the Secondary Plan designation.
- The applicant will be required to provide the per unit flat rate for the number of units above the approved Secondary Plan in order to satisfy the proposed Secondary Plan Amendment. The contribution will be payable at the rate applicable at the time of Rezoning Final Adoption, The current fee for Grandview Community Area is \$22,278.48 per townhouse unit.

Affordable Housing Strategy

- On April 9, 2018, Council approved the City's Affordable Housing Strategy (Corporate Report No. Ro66; 2018) requiring that all new rezoning applications for residential development contribute \$1,000 (now \$1,132.92) per new unit to support the development of new affordable housing. The funds collected through the Affordable Housing Contribution will be used to purchase land for new affordable rental housing projects.
- The applicant will be required to register a Section 219 Restrictive Covenant to address the City's needs with respect to the City's Affordable Housing Strategy.

Public Art Policy

• The applicant will be required to provide public art, or register a Restrictive Covenant agreeing to provide cash-in-lieu, at a rate of 0.5% of construction value, to adequately address the City's needs with respect to public art, in accordance with the City's Public Art Policy requirements. The applicant will be required to resolve this requirement prior to consideration of Final Adoption.

PUBLIC ENGAGEMENT

- Pre-notification letters were sent on August 30, 2022, and the Development Proposal Signs were installed on August 24, 2022. Staff received no responses from neighbours.
- The subject development application was reviewed by the Grandview Heights Stewardship Association, Greater Hazelmere Estates Neighbourhood Association and Cloverdale District Chamber of Commerce. No comments have been received.

DEVELOPMENT PERMITS

Sensitive Ecosystems (Streamside Areas) Development Permit Requirement

- The subject property falls within the Sensitive Ecosystems Development Permit Area (DPA) for Streamside Areas in the OCP, given the location of two existing Class B (yellow-coded) watercourse which flow east. The Sensitive Ecosystems (Streamside Areas) Development Permit is required to protect aquatic and terrestrial ecosystems associated with streams from the impacts of development.
- In accordance with Part 7A Streamside Protection setbacks of the Zoning By-law, a Class B (yellow-coded) channelized watercourse requires a minimum streamside setback of 15 metres, as measured from the top of bank. The proposed setbacks require a variance from the Zoning By-law.
- The riparian area on the south portion of the site is proposed to be conveyed to the City as a lot for conservation purposes as a condition of rezoning approval, in compliance with the OCP. A Development Variance Permit is proposed to reduce the streamside setback from 15 metres to 10 metres from top of bank in a few locations. This variance was proposed previously and supported by Council at the Public Hearing Council meeting on November 28, 2022.
- An Ecosystem Development Plan, prepared by Mark Gollner, *R.P. Bio.*, of Marlim Ecological Consulting Ltd. and dated September 09, 2022. The report will need to be updated to reflect the correct streamside setbacks, habitat gain and loss and proposed variances. An Impact Mitigation Plan is also to be provided in support of the proposal. Once an updated report is submitted and reviewed by staff, a peer review will also be required.
- As the applicant is proposing changes to watercourses that require a Water Act Approval, those approvals are required prior to Final Adoption, and any changes must be incorporated into the final report. The finalized Ecosystem Development Plan and recommendations will be incorporated into the Development Permit. A preliminary approval from WSA has been received by staff.
- No changes to riparian areas are being proposed from the application originally considered by Council.

Form and Character Development Permit Requirement

• No major changes are proposed from the application originally considered by Council.

TREES

- No changes to the number of trees are proposed from the proposal originally considered by Council.
- In summary, a total of 191 trees are proposed to be retained or replaced on the site with no contribution required to the Green City Program. See Appendix VI for further information.

Page 14

INFORMATION ATTACHED TO THIS REPORT

The following information is attached to this Report:

Appendix I. Survey Plan, Proposed Subdivision Layout and Site Plan

Appendix II. Engineering Summary
Appendix III. School District Comments

Appendix IV. NCP Plan

Appendix V. Development Variance Permit No. 7921-0174-01

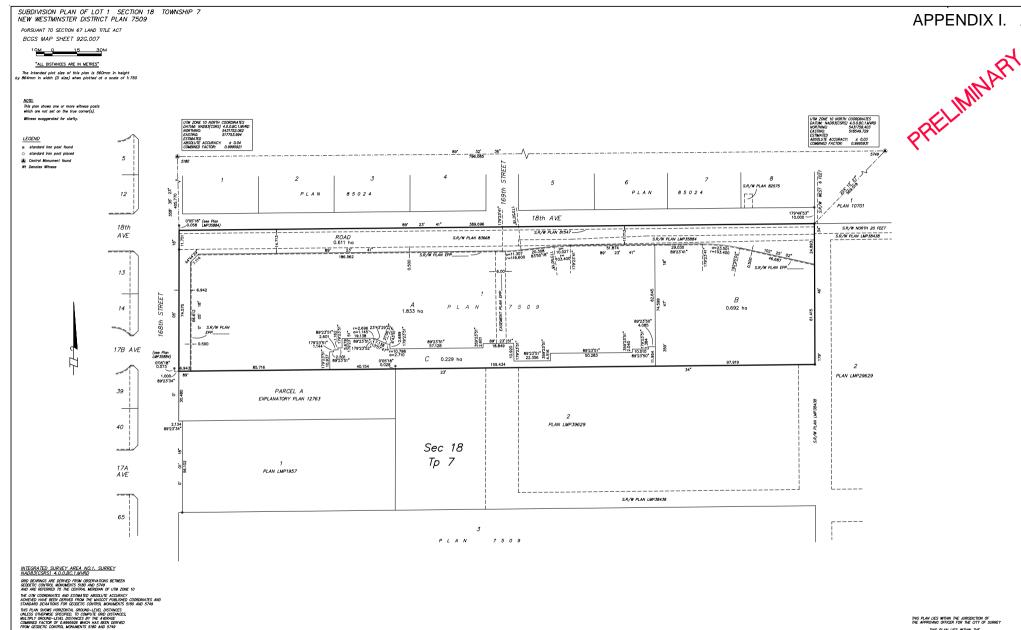
Appendix VI. Initial Planning Report No. 7921-0174-00, dated October 03, 2022

approved by Shawn Low

Don Luymes General Manager

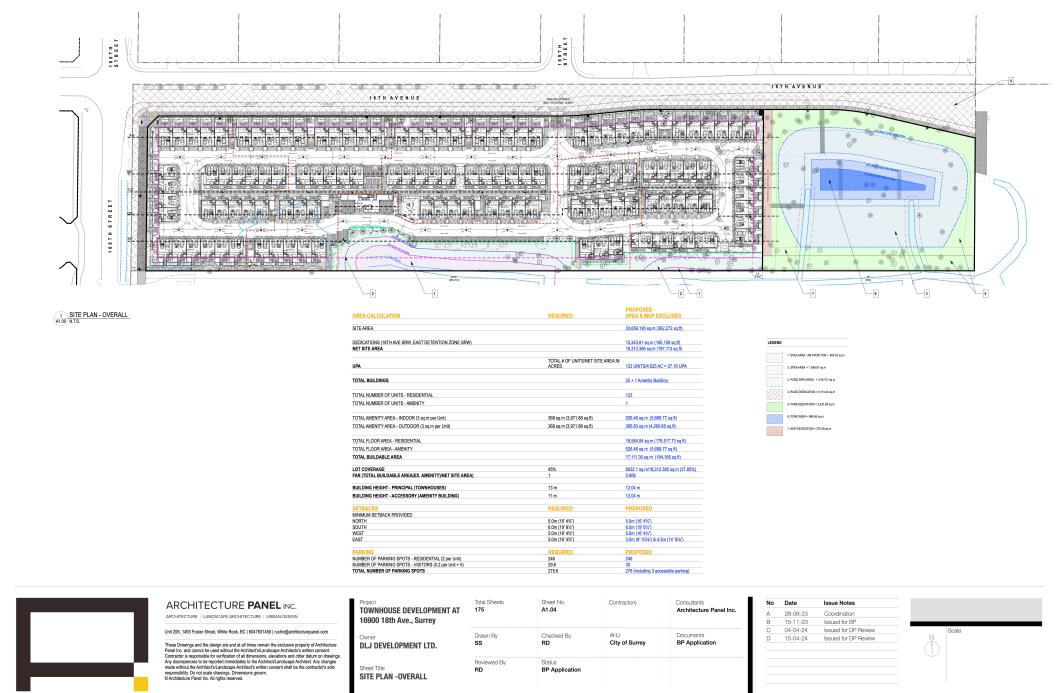
Planning and Development

LFM/ar



SOUTH FRASER LAND SURVEYING LTD. B.C. LAND SURVEYORS SUITE 202 - 19292 60th AVENUE SURREY, B.C. VJS 3M2 TELEPHONE: 604 599-1886 FILE: 2013J8SD-HOV082023 THE APPROVING OFFICER FOR THE CITY OF SURREY
THIS PLAN LIES WITHIN THE
CITY OF SURREY
THIS PLAN LIES WITHIN THE
METRO VANCOUVER REGIONAL DISTRICT

THE FIELD SURVEY REPRESENTED BY THIS PLAN WAS COMPLETED ON THE 8th DAY OF NOVEMBER, 2023 GENE PAUL NIKULA BCLS (803)





INTER-OFFICE MEMO

TO: Manager, Area Planning & Development - South Surrey Division

Planning and Development Department

FROM: Development Process Manager, Engineering Department

DATE: **April 16, 2024** PROJECT FILE: **7821-0174-00**

(Supersedes September 10, 2022)

RE: Engineering Requirements

Location: 1788 168 Street

NCP AMENDMENT

Provide detailed drainage servicing strategy in support of NCP Amendment to relocate Pond A on the subject site. Dedicate and construct Pond A and associated drainage infrastructure.

REZONE/SUBDIVISION

Subject to construction by others of the Sanitary Syphon Works, including Fergus Pump Station Upgrading works, as well as construction of the Feeder Mains on 24 Ave and 172 St to service the high water pressure system, the following Works are required as a condition of this Rezone and Subdivision:

Property and Right-of-Way Requirements

- Dedicate 4.942 m on 168 Street, including 5 m x 5 m corner cut at 168 Street/18 Avenue.
- Dedicate varying width for 18 Avenue as required in Darts Hill NCP.
- Register 0.5 m SRW along 168 Street and 18 Avenue.

Works and Services

- Construct 168 Street with 4.0 m Multi-Use Pathway, and south side of 18 Avenue.
- Construct storm sewers to service the development and to drain the fronting roads.
- Provide on-lot source controls and infiltration facilities to meet the NCP requirements.
- Provide onsite and offsite LID measures based on proposed land use as per NCP.
- Construct 300mm watermain along 18 Avenue, and water service connection.
- Provide sanitary flow analysis and resolve any downstream pipe capacity constraints.
- Construct sanitary sewer on 18 Avenue.

A Servicing Agreement is required prior to Rezone/Subdivision.

DEVELOPMENT VARIANCE PERMIT

There are no additional engineering requirements relative to issuance of the Development Variance Permit to vary the setback on the east side yard from 6 m to 4.5 m.

Daniel Sohn, P.Eng.

Development Process Manager

IK1



Planning and Demographics April 15, 2024 City of Surrey Department:

Report For:

Development Impact Analysis on Schools For:

Application #:

21-0174

123 Townhouse The proposed development of units are estimated to have the following impact on elementary and secondary schools within the school regions.

School-aged children population projection	109

Projected Number of Students From This Development In:		
Elementary School =	59	
Secondary School =	32	
Total Students =	91	

Current Enrolment and Capacities:		
Edgewood /Ta'talu Elementary		
Enrolment	867	
Operating Capacity	607	
# of Portables	13	
Earl Marriott Secondary		
Enrolment	1398	
Operating Capacity	1500	
# of Portables	4	

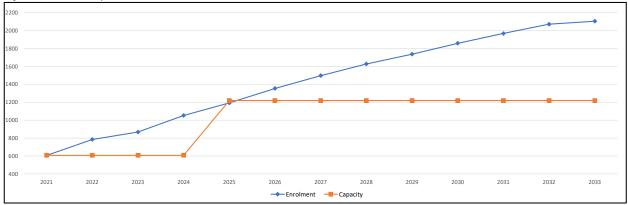
Summary of Impact and Commentary

The following tables illustrate the historical, current and future enrolment projections including current/approved ministry operating capacity for the elementary and secondary schools serving the proposed development.

The area around south Surrey has seen significant development in recent years and this developmen will continue based on the City's NCP. Given the development in the area, the new Edgewood Elementary opened in January 2021 but as of September 2023, the school has 13 portables on site. To support further enrolment growth in this area, a new 27- classroom Ta'talu Elementary school, located below 20th Avenue, is targeted to open January 2025. Until then, the district will rely on portables to make up the seat shortfall and possible boundary changes. Once Ta'talu opens, it will feed to Earl Marriott Secondary school.

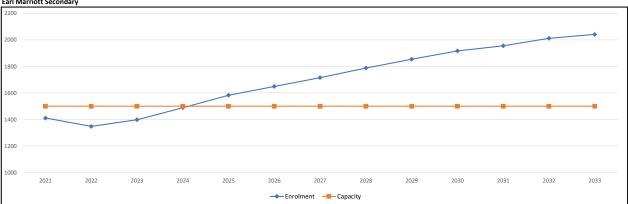
Earl Marriott Secondary experienced some relief with the opening of Grandview Secondary in 2021. However, enrolment growth at Earl Marriott Secondary is expected to continue. As part of the District's 2024/2025 Five Year Capital Plan, the district has requested a 500 capacity addition at Earl Marriott. The Ministry of Education and Child Care has not approved funding for this project.

Edgewood /Ta'talu Elementary



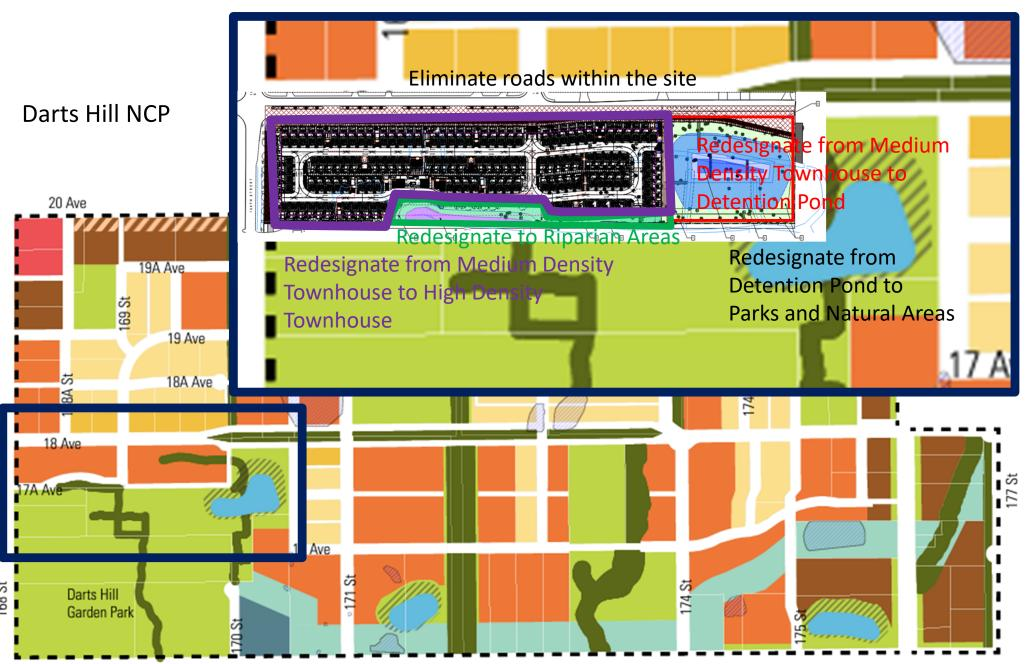
Note: If this report is provided in the months of October, November and December, the 10-year projections are out of date and they will be updated in January of next year.





Note: If this report is provided in the months of October, November and December, the 10-year projections are out of date and they will be updated in January of next year.

Population: The projected population of children aged 0-17 impacted by the development. **Enrolment:** The number of students projected to attend the Surrey School District ONLY.



16 Ave

CITY OF SURREY

(the "City")

DEVELOPMENT VARIANCE PERMIT

NO.: 7921-0174-01

		110 /921 01/4 01
Issue	d To:	
		(the "Owner")
Addr	ess of O	wner:
1.	statu	development variance permit is issued subject to compliance by the Owner with all tes, by-laws, orders, regulations or agreements, except as specifically varied by this opment variance permit.
2.	witho	development variance permit applies to that real property including land with or out improvements located within the City of Surrey, with the legal description and address as follows: Parcel Identifier: 011-234-385 Lot 1 Section 18 Township 7 New Westminster District Plan 7509
		1788 168 Street
		(the "Land")
3.	(a)	As the legal description of the Land is to change, the City Clerk is directed to insert the new legal description for the Land once title(s) has/have been issued, as follows:
		Parcel Identifier:
	(b)	If the civic address(es) change(s), the City Clerk is directed to insert the new civic address(es) for the Land, as follows:

Surrey Zoning By-law, 1993, No. 12000, as amended is varied as follows: 4.

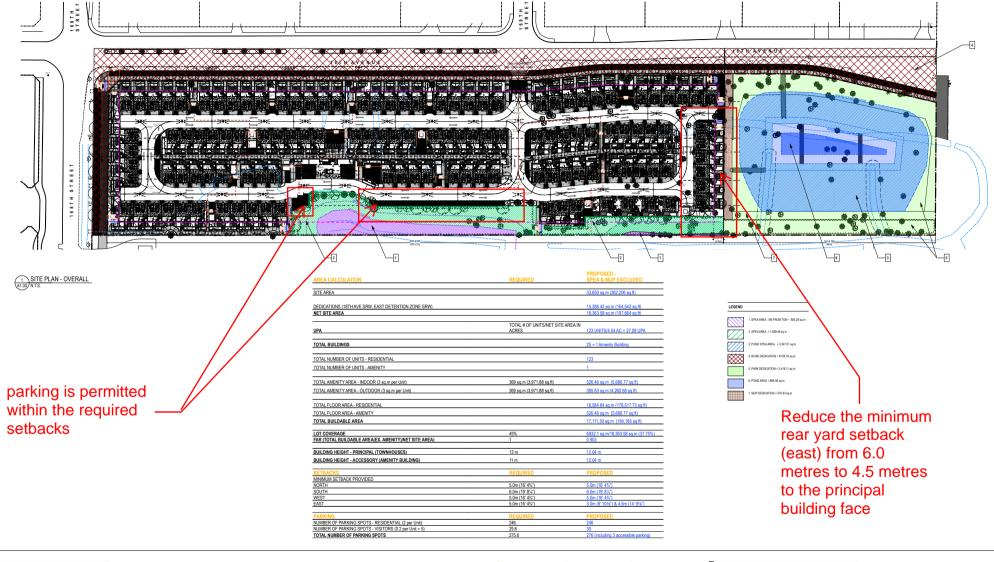
- (a) In Subsection F. Yard and Setbacks, of Part 22 Multiple Residential 30 Zone, the minimum rear yard setback (east) is reduced from 6.0 metres to 4.5 metres to the principal building face; and
- (b) In Section 4. Parking Areas (a), Subsection H. Off-Street Parking and Loading/Unloading, of Part 22 Multiple Residential 30 Zone, parking within the required setbacks is permitted along the south portion of the site.
- 5. This development variance permit applies to only the <u>portion of the Land</u> shown on Schedule A which is attached hereto and forms part of this development variance permit. This development variance permit does not apply to additions to, or replacement of, any of the existing buildings shown on attached Schedule A, which is attached hereto and forms part of this development variance permit.
- 6. The Land shall be developed strictly in accordance with the terms and conditions and provisions of this development variance permit.
- 7. This development variance permit shall lapse if the Owner does not substantially start any construction with respect to which this development variance permit is issued, within two (2) years after the date this development variance permit is issued.
- 8. The terms of this development variance permit or any amendment to it, are binding on all persons who acquire an interest in the Land.
- 9. This development variance permit is not a building permit.

AUTHORIZING RESOLUTION PASSED BY THE COUNCIL/DELEGATED OFFICIAL, THE DAY OF $\,$, 20 $\,$.

ISSUED THIS DAY OF , 20 .

Mayor – Brenda Locke
major Brenau Boene
City Clerk - Jennifer Ficocelli

SCHEDULE A.





ARCHITECTURE PANEL INC.

ARCHITECTURE | LANDSCAPE ARCHITECTURE | URBAN DESIGN

Unit 206, 1493 Foster Street, White Rock, BC | 6047831450 | ruchir@architecturepanel.com

These Drawings and the design are and at all times remain the exclusive property of Architecture Parel Inc. and centrol be used without the Architect Landscape Architects's written consent. Contractor is responsible for verification of all dimensions, selections and other datum on drawings. Any disrespencies be reproduced immediately to the Architect-Landscape Architect. Any changes made without the Architect-Landscape Architect's united consent shall be the contractor's sole responsibility. On oit scale drawings. Dimensions govern.

Project TOWNHOUSE DEVELOPMENT AT 16900 18th Ave., Surrey	Total Sheets 175	Sheet No. A1.04	Contractors
Owner DLJ DEVELOPMENT LTD.	Drawn By SS	Checked By RD	AHJ City of Surrey
Sheet Title SITE PLAN -OVERALL	Reviewed By RD	Status BP Application	

No	Date	Issue Notes
А	28-08-23	Coordination
В	15-11-23	Issued for BP
0	04-04-24	Issued for DP Review

Consultants

Documents

BP Application

Architecture Panel Inc.





INTER-OFFICE MEMO

Regular Council - Public Hearing Item B.14/H.14 7921-0174-00 Monday November 28, 2022 Supplemental Information

TO:

City Clerk, Legislative Services Division

FROM:

Acting Manager, Area Planning & Development - South Division

DATE:

November 28, 2022

FILE:

7921-0174-00

RE:

Additional Information

Development Application No. 7921-0174-00

Development Application No. 7921-0174-00 is on the agenda for consideration by Council at the November 28, 2022 Regular Council – Public Hearing under Item B.14 and H.14.

After finalizing the Planning Report for the November 14, 2022 Regular Council – Land Use Agenda, additional environmental assessment was provided by the applicant.

The proposed pond on the eastern portion of the site has to be wider than originally proposed. The original proposal had the pond lot as 91.6 metres wide, and the new information shows the pond at 94 metres wide. The proposed townhouse site has been adjusted accordingly (updated site plan attached). The proposal is still for 123 townhouse units, with the same setbacks. The applicant has adjusted the unit type to account for the added area required for the pond.

Staff would also like to provide additional information regarding the required petition for the Hazelmere Estates. As per the Darts Hill NCP, a supportive petition is defined as requiring 65% of lots and 75% of land area in support of rezoning

The Petition Area includes a total of 25 properties, all of which were petitioned. Staff received completed petitions from 84% (21 lots). Four lots did not respond. The following is a summary of results.

Result	L	ots	Area (acres)
Support	17	68%	32.47	66.27%
Oppose	4	16%	8.07	16.47%
Non-Response	4	16%	8.46	17.26%
TOTAL	25	100%	49 acres	100%

A total of 17 lots (68%) are supportive of the City to begin processing rezoning applications. These account for 66.27% of total land (32.47 acres) in the Petition Area. Four lots were opposed, representing 16% of total lots and 16.47% of total land.

Out of the 21 lots that responded, 81% (17 lots) were in support, representing 80.1% of responded land. While 19% (4 lots) were opposed, representing 19.9% of responded land.

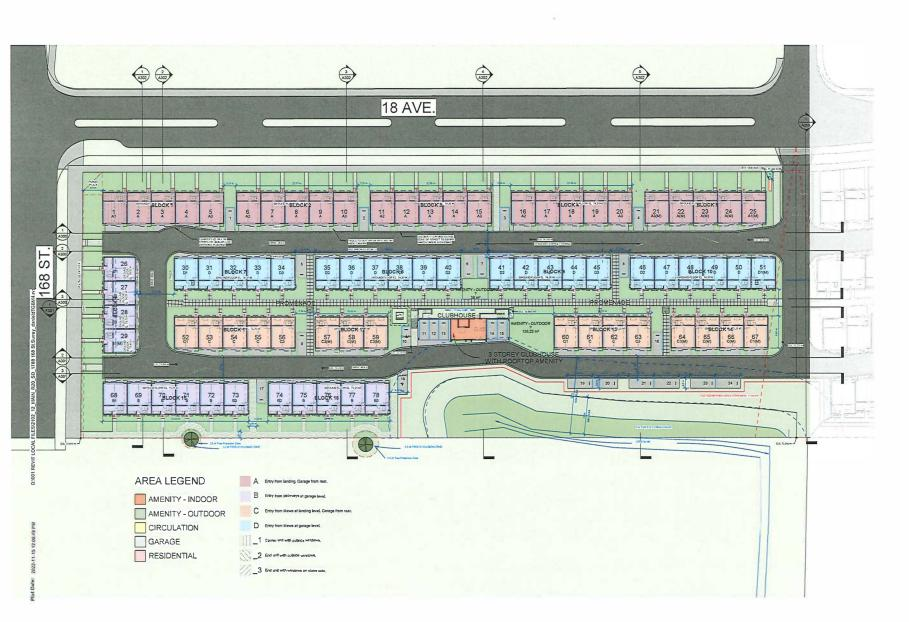
Overall, the results exceeded the supportive petition requirements for percentage of total Petition Area lots but fell short for percentage of total Petition Area land. However, based on these results, and the proportional support from responded petitions, staff are of the opinion that it is suitable for application 7921-0174-00 to be processed and considered by Council.

Shawn Low

Acting Manager, Area Planning & Development – South Division Planning & Development Department

Appendix I. Revised Site Layout

c.c. - City Manager



aus W	15
(645 West 55) Avenue Vancouver, BC VSJ 1115	NKENMAI
Tal: (IOA) 877-2595Far: (IOA) 877-2505 Email: office@MANACHEES.com	N MARCHAND
N Project:	
1788 168th St. 1788 188th St. Surrey, B.C. V3Z 9X3 Drawing: SITE PLAN - WEST SIT Project Status: Permitting	Έ
SUBMISSION Date Descriptio Grandaditis Descriptio Grandaditis Descriptio Data Service Service Data Service Service Data Service Service Data Service	n
REVISION No. Date Desc	ription
Al Dramits in the set to be made a contention into our re-ducation for the format between the content to the set of the format between Central from an importable to make the effect of the format between the effect of the content to the end of the content to the end of the content to the end of th	th other, April arrans arranged to the applications of the applications of the applica

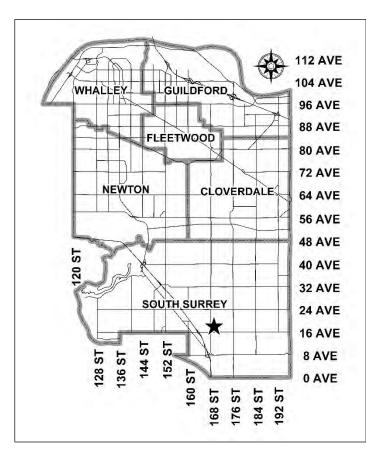
ARCHITECTS

1645 West 5th Avenue Vancouver, BC V6J 1775 ANKENMAN MARCHAND Tel: (604) 872-2595Fax: (604) 872-2505 Email: office@AMAuchitects.com Project: 2102 Owner 1788 168th St. 1786 168th St. Surroy, B.C. V3Z 9X3 Drawing: SITE PLAN - EAST SITE Project Status: Permitting SUBMISSION Description 2021-06-04 ISSUED FOR DP SUBMISSION 2021-10-10 RE-ISSUED FOR SUBMISSION 2022-04-10 RE-ISSUED FOR SUBMISSION 2022-04-10 RE-ISSUED FOR SUBMISSION 2022-04-10 RE-ISSUED FOR SUBMISSION 2022-04-10 RE-ISSUED FOR SUBMISSION 2022-11-15 RE-ISSUED FOR OP REVISION

Scale: 1:300

DWG. NO:

ARCHITECTS



City of Surrey PLANNING & DEVELOPMENT REPORT Application No.: 7921-0174-00

Planning Report Date: October 3, 2022

PROPOSAL:

- NCP Amendment to add a detention pond on the eastern portion of the site, and to change the road network and riparian area.
- Rezoning of a portion of the site from RA to RM-30
- Development Permit
- Development Variance Permit

to permit the development of a townhouse site with 123 units, and a detention pond.

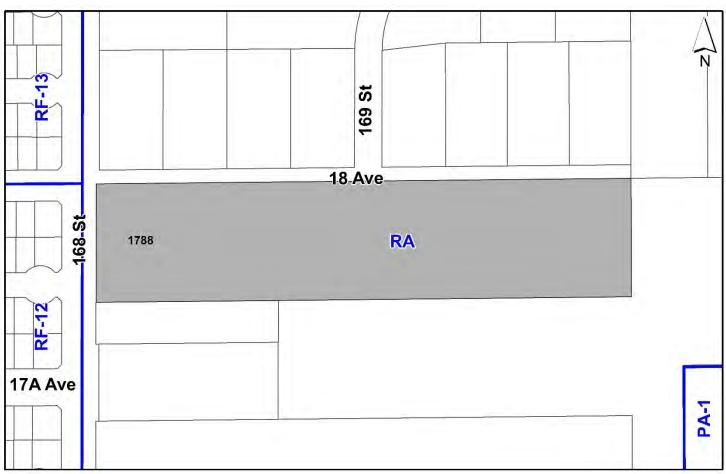
LOCATION: 1788 - 168 Street

ZONING: RA

OCP DESIGNATION: Urban

NCP DESIGNATION: Medium Density Townhouse and

Riparian Area



RECOMMENDATION SUMMARY

- By-law Introduction and set date for Public Hearing for Rezoning.
- Approval to draft Development Permit for Form and Character, and Sensitive Ecosystems.
- Approval for Development Variance Permit to proceed to Public Notification.

DEVIATION FROM PLANS, POLICIES OR REGULATIONS

- Proposing an amendment to the Darts Hill Neighbourhood Concept Plan (NCP) to add a
 detention pond on the eastern portion of the site, and to change the road network and
 riparian area.
- Proposing to reduce the east rear yard and the south side yard setback requirements of the RM-30 Zone, from 6.0 metres to 3.0 metres. Also proposing to reduce the side yard setback from 6 metres to 1.0 metre for parking stall No. 10.
- Proposing to increase the building height for the indoor amenity building from 11 metres to 11.3 metres.
- Proposing to reduce the riparian setback to a Class B channelized stream from 15 metres to 10 metres from top of bank.

RATIONALE OF RECOMMENDATION

- The proposal complies with the Urban designation in the Official Community Plan (OCP).
- The proposal partially complies with the Medium Density Townhouse and Riparian Area designation in the Darts Hill Neighbourhood Concept Plan (NCP). The proposal includes an amendment to the NCP, to move the detention pond that is to be located on the adjacent site to the east onto the eastern portion of the subject site and for changes to the road network and riparian area.
- The proposed density and building form are appropriate for this part of Darts Hill.
- The proposal complies with the Development Permit requirements in the OCP for Sensitive Ecosystems (Streamside Areas).
- The proposal complies with the Development Permit requirements in the OCP for Form and Character.
- The proposed setbacks achieve a more urban, pedestrian streetscape in compliance with the Darts Hill Neighbourhood Concept Plan (NCP) and in accordance with the Development Permit (Form and Character) design guidelines in the OCP. Setbacks along the street have been increased to 5 metres as per Darts Hill NCP guidelines, and the side yard setback to the east has been reduced from 6 metres to 5 metres.

- The increased height of the proposed indoor amenity building is minimal and will help achieve all of the required indoor amenity space, as well as additional outdoor amenity space on the amenity building roof top.
- The site is within the Hazelmere Estates Petition Area. The petition has met the requirement of 65% of supportive lots and can be moved to Council for consideration.
- The proposed building achieves an attractive architectural built form, which utilizes high quality, natural materials, and contemporary lines. The street interface has been designed to a high quality to achieve a positive urban experience between the proposed building and the public realm.
- The proposed reduction of the streamside setback from 15 metres to 10 metres from top of bank complies with the Riparian Areas Protection Regulation (RAPR) setback. The proposed detention pond to the east has high ecological value and the overall enhancement area around the pond is larger than the habitat loss.
- The proposed free-standing sign has been comprehensively designed to be integrated with the design of the building and provides a comprehensive look for the development.

RECOMMENDATION

The Planning & Development Department recommends that:

- 1. A By-law be introduced to rezone the portion of the subject site shown as Block A on the attached Survey Plan (Appendix I) from "One-Acre Residential Zone (RA)" to "Multiple Residential 30 Zone (RM-30)" and a date be set for Public Hearing.
- 2. Council authorize staff to draft Development Permit No. 7921-0174-00 generally in accordance with the attached drawings (Appendix I) and the finalized Ecosystem Development Plan.
- 3. Council approve Development Variance Permit No. 7921-0174-00 (Appendix VI), varying the following, to proceed to Public Notification:
 - (a) to reduce the minimum east rear yard and south side yard setbacks of the RM-30 Zone from 6.0 metres to 3.0 metres to the principal building face, for units No. 78, 91, 117, 118, 119, 120, 121, 122 and 123;
 - (b) to reduce the rear yard setback from 6 metres to 1.0 metre for parking space No. 10;
 - (c) to increase the maximum height of the Indoor Amenity Space Building of the RM-30 Zone from 11 metres to 11.3 metres; and
 - (d) In Subsection B1. Streamside Setbacks Areas, of Part 7A Streamside Protection, the minimum setback from the top of bank of a Class B Channelized Stream is reduced from 15 metres to 10 metres at the narrowest point.
- 4. Council instruct staff to resolve the following issues prior to final adoption:
 - (a) ensure that all engineering requirements and issues including restrictive covenants, dedications, and rights-of-way where necessary, are addressed to the satisfaction of the General Manager, Engineering;
 - (b) submission of a subdivision layout to the satisfaction of the Approving Officer;
 - (c) approval from the Ministry of Forests, Lands and Natural Resource Operations under the Water Sustainability Act for relocation of watercourses and the creation of the pond;
 - (d) resolution of all urban design issues to the satisfaction of the Planning and Development Department;
 - (e) submission of a finalized landscaping plan and landscaping cost estimate to the specifications and satisfaction of the Planning and Development Department;
 - (f) submission of a finalized tree survey and a statement regarding tree preservation to the satisfaction of the City Landscape Architect;
 - (g) the applicant satisfy the deficiency in tree replacement on the site, to the satisfaction of the Planning and Development Department;

- (h) submission of a finalized Ecosystem Development Plan and Impact Mitigation Plan to the satisfaction of City staff;
- (i) conveyance of riparian areas and Biodiversity Conservation Strategy areas to the City at no cost;
- (j) demolition of existing buildings and structures to the satisfaction of the Planning and Development Department;
- (k) registration of a right-of-way for public rights-of-passage for drainage access;
- (l) submission of an acoustical report for the units adjacent to 168 Street and registration of a Section 219 Restrictive Covenant to ensure implementation of noise mitigation measures;
- (m) registration of a Section 219 Restrictive Covenant to ensure the buildings are constructed to meet Zero Carbon Incentive requirements as identified in the Darts Hill Neighborhood Concept Plan (NCP), and that a bond will be collected for 1% of construction hard costs; and
- (n) Registration of a Section 219 Restrictive Covenant to adequately address the City's needs with respect to public art, to the satisfaction of the General Manager Parks, Recreation and Culture and with respect to the City's Affordable Housing Strategy and Tier 1 Capital Project CACs, to the satisfaction of the General Manager, Planning & Development Services.
- 5. Council pass a resolution to amend the Darts Hill Neighbourhood Concept Plan (NCP) to redesignate the land from Medium Density Townhouse and Riparian Area to Medium Density Townhouse, Riparian Area, and Detention Pond, with changes to the road network and riparian area when the project is considered for final adoption. The amendment should also include that the Darts Hill NCP should now state that the Hazelmere Estates Petition Area requirements have been met.

SITE CONTEXT & BACKGROUND

Direction	Existing Use	NCP Designation	Existing Zone
Subject Site	Vacant land (single	Medium Density	RA
	family dwelling	Townhouse and	
	demolished)	Riparian Area	
North (Across 18 Avenue):	Single family dwellings	Medium Density	RA
		Townhouse and	
		Semi-Detached	
		Residential	

Direction	Existing Use	NCP Designation	Existing Zone
East:	Vacant land	Park & Natural	RA
		Areas, and	
		Detention Pond	
South:	Vacant land and single	Park & Natural	RA
	family dwelling	Areas, and	
		Detention Pond	
West (Across 168 Street):	Single family small lots	Low Density	RF-12
		Residential (6-10	
		upa) [Sunnyside	
		Heights NPC]	

Context & Background

- The site is currently vacant, with the previous single family house recently demolished. The site is currently zoned "One Acre Residential Zone (RA)". The site is designated Urban in the Official Community Plan (OCP), and Medium Density Townhouse and Riparian Area in the Darts Hill Neighbourhood Concept Plan (NCP).
- The site has a total gross floor area of 33,668 square metres (8.32 acres), sloping down from north to south.
- There are several watercourses on the eastern portion of the site, as well as along the south portion of the site. The applicant proposes to move the detention pond currently shown in the NCP on the adjacent site to the east, into the subject site, occupying the eastern portion of the site. The other smaller riparian area on the south portion of the site is proposed to be conveyed to the city at no cost for preservation purposes.
- The site is also within the Hazelmere Estates Petition Area, as identified in the Darts Hill NCP. As part of this area, a petitioning requirement has been included, in which a supportive petition of property owners from this area is required before the first rezoning application can be received by the City.

DEVELOPMENT PROPOSAL

Planning Considerations

- The applicant is proposing to rezone the western portion of the site from "One Acre Residential Zone (RA)" to "Multiple Residential 30 Zone (RM-30)", amend the Darts Hill NCP to move the detention pond into the subject site, as well as changes to road network and riparian area, to allow for the Development Permit for Form and Character for a townhouse complex with 123 units.
- The site is also within the Hazelmere Estates Petition Area, as identified in the Darts Hill NCP. As part of this area, a petitioning requirement has been included, in which a supportive petition of property owners from this area is required before the first rezoning application can be received by the City. A supportive petition is defined as requiring 65% of lots and 75% of land area in support of rezoning. Subsequent development applications would not be required to petition the area residents once the initial threshold is met by the first application.

• The City initiated the petition once the subject application was received in 2021. Correspondence was sent to all 25 lots within the Hazelmere Estates Petition Area, and the 65% requirement was exceeded, so the applicant can be moved to Council for consideration. More details are provided under Public Consultation.

- The proposal includes aquatic elimination and compensation, which have not yet been supported under the WSA. Should the proposal not be approved, the applicant will need to reassess aspects of the site layout, in response to WSA's comments and approvals. The applicant has acknowledged this risk and understand that should the proposal not be supported as proposed, that changes will be required to comply with Provincial regulations.
- The proposal includes subdivision into three lots, to create a lot for the detention pond on the eastern portion of the site, a lot for the townhouse development, and a small lot to the south, for the riparian area to be conveyed to the City at no cost. The riparian area to be conveyed at the south portion of the site is 2,410 square metres, with the detention pond lot being 6,450 square metres, and road dedications at 6,119 square metres.
- The proposed development will consist of 123 units in 26 buildings, ranging from 3 to 6 units per building, plus a stand-alone amenity building. All units are proposed with side-by-side double-garages and three bedrooms.
- The site's net density is proposed at 0.93 FAR and 66 units per hectare or 24 units per acre, as per Darts Hill NCP density. The Darts Hill NCP provides the option to provide 20 upa maximum at this site or increase to 24 upa if using Zero Carbon Initiative. The applicant is proposing 24 upa, with Zero Carbon Initiative, where the units are not connected to any fossil fuel for appliances or for heat.
- As the applicant is proposing maximum safeguarding by conveying the riparian area to the City at no cost, the area outside of the 5 metres from top of bank is allowed to be used for the NCP density calculation, as the applicant would have achieved that area by not conveying the riparian area. The riparian area proposed is 2,410 square metres, with 662.8 square metres of land located within 5 metres from top of bank, and not included in the density calculations. The total area used for density calculation is the net site area (18,680 square metres), plus the riparian outside of 5 metres (1,747.2 square metres), for a total of 20,427.2 square metres, or 5.05 acres. The proposed density is 24 units per acre.
- After conveyance, the proposal will still comply with the maximum density permitted under the RM-30 Zone (net site area). The application proposes a unit density of 66 units per hectare and a Floor Area Ration (FAR) of 0.93.
- The proposal complies with the sites Urban OCP designation, which permits a maximum density of 30 units per acre for sites within a Secondary Land Use Plan.

Proposed
33,662 square metres
6,119 square metres
8,863 square metres (6,453 sqm detention pond and 2,410 sqm riparian area)

Application No.: 7921-0174-00

	Proposed	
Net Site Area:	18,680 square metres	
Number of Lots:	3	
Building Height:	11 m for principal buildings and 11.3 m for the indoor amenity	
	building	
Unit Density:	66 units per hectare (24 upa)	
Floor Area Ratio (FAR):	0.93 FAR	
Floor Area		
Residential:	17,335 square metres	
Residential Units:		
3-Bedroom/Total:	123 units	

Referrals

Engineering: The Engineering Department has no objection to the project

subject to the completion of Engineering servicing requirements as

outlined in Appendix II.

School District: The School District has advised that there will be

approximately 60 school-age children generated by this development, of which the School District has provided the

following expected student enrollment.

33 Elementary students at Edgewood Elementary School

14 Secondary students at Grandview Heights Secondary School

(Appendix III)

Note that the number of school-age children is greater than the expected enrollment due to students attending private schools, home school or different school districts.

The applicant has advised that the dwelling units in this project are expected to be constructed and ready for occupancy by Fall 2024.

Parks, Recreation & Culture:

- The closest active park is planned to be 200 meters north of the development site along 169 Street. The closest natural area is planned to be adjacent to the development site to the south and east, as part of the Darts Hill Neighbourhood Concept Plan (NCP).
- Revisions are required to the Ecosystem Development Plan (EDP), to reflect the correct streamside setbacks, habitat gain and loss and proposed variances. An Impact Mitigation Plan is also to be provided in support of the proposal.
- Water Act Approval, and any associated changes must be incorporated in the final EDP.

Surrey Fire Department: No concerns.

Advisory Design Panel: The application was not referred to the ADP but was reviewed by

staff and found satisfactory.

Transportation Considerations

- The applicant is required to dedicate land for road widening along the north and western portions of the site for 18 Avenue and 168 Street, for a total of 611 square metres of area.
- Access is proposed on 18 Avenue, and it is proposed to align with 169 Street to the north.
- The applicant is proposing 5 additional visitor parking spaces on-site in excess of the Zoning By-law requirement, to assist in replacing some of the on-street parking that has been eliminated with the proposed road network changes.
- Given the changes proposed with the addition of the detention pond on the eastern portion of
 the site, staff support the amendments proposed to the Darts Hill NCP for the road network
 changes.
- The site has access to a multi-use pathway on the west side of 168 Street, across the street from the site. The closest transit route is over 1 kilometre away on 24 Avenue to the north, or King George Boulevard to the west.

Parkland and Natural Area Considerations

- The proposal includes the conveyance to the City of a small riparian area on the south portion of the site.
- Appropriate setbacks to future parkland to the south are provided.

Sustainability Considerations

• The applicant has met all of the typical sustainable development criteria, as indicated in the Sustainable Development Checklist.

• In addition, the applicant is also providing the Zero Carbon Incentive requirements for increased density as per Darts Hill NCP.

POLICY & BY-LAW CONSIDERATIONS

Regional Growth Strategy

• The site is designated General Urban in the Regional Growth Strategy (RGS), and the proposal complies with the designation.

Official Community Plan

Land Use Designation

- The site is designated Urban in the Official Community Plan (OCP).
- The proposal complies with the Urban designation in the OCP, which permits residential uses of densities up to 72 units per hectare (30 units per acre) with Secondary Land Use Plans.

Themes/Policies

 A1.1 Support compact and efficient land development that is consistent with the Metro Vancouver Regional Growth Strategy (RGS) (2011).

(The proposed development complies with the RGS designation and is a compact and efficient development.)

A3.2 Encourage the development of remaining vacant lands in urban neighbourhoods to
utilize existing infrastructure and amenities and to enhance existing neighbourhood character
and viability.

(The proposed development is located on an under-developed piece of land, that is designated Urban in the OCP, and planned for medium density townhouses in the Darts Hill NCP.)

- A4.2 Encourage the full and efficient build-out of existing planned urban areas in order to:
 - o achieve planned capacities;
 - o use infrastructure efficiently;
 - o provide housing options; and
 - o provide amenities for residents.

(The proposed development will provide a detention pond that will allow for further development of the Darts Hill area.)

- B6.2 Integrate principles of urban design into the planning of neighbourhoods and centres and as part of development review processes, including:
 - o Ensuring compatibility of scale, massing, and architecture with adjacent sites; and

o Providing diversity, choice, and variety within a coherent, consistent physical environment.

(The proposed development fits well within the neighbourhood and provides the density planned for in the Darts Hill NCP.)

- B6.6 Design buildings to enhance the activity, safety and interest of adjacent public streets, plazas, and spaces by:
 - o Locating buildings so that they directly face public streets;
 - o Providing doors, windows, and "active" building faces along public streets;
 - o Avoiding blank facades and providing 'eyes on the street' by placing active uses within parts of the building that front onto streets and public spaces.

(The proposed development has street-facing units on all sides that interface with a street or with the planned park to the south.)

Secondary Plans

Land Use Designation

 The site is designated Medium Density Townhouse and Riparian Area in the Darts Hill NCP, with several roads planned through the site. The proposal includes an amendment to the NCP to include a Detention Pond on the eastern portion of the site, and adjust the riparian area and road network. The amendment also includes the removal of the Hazelmere Estates Petition Area.

Amendment Rationale

- The proposal includes the relocation of the detention pond currently identified in the NCP on the adjacent property to the east into the subject site, as well as an amendment to the road network and riparian areas.
- The NCP identified off-site detention pond is proposed to be moved to the subject site, to allow for servicing to develop the subject site. This will also allow other sites within the same catchment area to proceed with development, as the site where the pond was originally identified, immediately east of the subject site, is not currently available.
- The riparian areas are proposed to reflect the environmental assessment done for this proposal and be adjusted accordingly.
- The road network has been modified, to reflect the proposed pond location, and provide one combined site for development.

Themes/Objectives

 3.2.5 Medium Density Townhouse. Base density 20 upa, or 24 upa with Zero Carbon Incentive (The applicant proposes a townhouse site at 24 upa with Zero Carbon initiatives and all electric connections. The proposal also has no tandem parking, as recommended in the NCP.)

- 4.1 General Design Principles:
 - A. Foster cohesive neighbourhood design through integration of common design styles and complementary transitional scales.
 - B. Architectural design should reflect the natural heritage of Darts Hill by using natural materials such as wood, brick and stone as principal components.
 - C. Visual interest along streets should be provided with active building frontages, landscaping, and with high quality building details.
 - E. Development should orient itself towards views of parks and natural areas. Wherever possible, connectivity should also be provided.
 - G. Provide generous landscaping along public realm frontages.
 - o Building Siting, Height, & Massing
 - A. Provide generous setbacks (minimum 5.0 m) to include natural features, landscaping and trees.
 - B. Buildings should optimize views towards streets, public spaces and natural areas.
 - C. Create enjoyable, functional open spaces that take advantage of natural light and contributes to a pleasant micro climate.
 - D. Promote neighbourhood safety and sociability by designing for overlook and activity along streets, pathways, and natural areas.
 - o Building Materials
 - B. Avoid the use of vinyl siding and fibre cement panels.
 - C. Use materials that make the building energy efficient and maximize the life of the building.
 - Landscaping
 - D. Landscape design should provide soft transitions between built and natural environment.
 - E. Express architecture and landscape design with clear and cohesive organizing concept.
 - View Corridors: The preservation of these views will result in a shared community benefit enjoyed by residents and visitors of Darts Hill.

(The proposal generally complies with the design guidelines and principles of the Darts Hill NCP.)

- 9. Implementation
 - o Hazelmere Estates Petition Area
 - o Zero Carbon Incentive

(The proposal has demonstrated support as required in the Hazelmere Estates Petition Area, and is proposing Zero Carbon Initiatives to achieve 24 upa, as per the Darts Hill NCP)

Zoning By-law

• The applicant proposes to rezone a portion of the subject site from "One-Acre Residential Zone (RA)" to "Multiple Residential 30 Zone (RM-30)".

• The table below provides an analysis of the development proposal in relation to the requirements of the Zoning By-law, including the "Multiple Residential 30 Zone (RM-30)", streamside setbacks and parking requirements.

RM-30 Zone (Part 22)	Permitted and/or Required	Proposed
Unit Density:	75 uph	66 uph
Floor Area Ratio:	1,00	0.93
Lot Coverage:	45%	36%
Yards and Setbacks		
North:	4.5 metres	5.0 metres (as per NCP)
East:	6.0 metres	3.0 metres (DVP)
South:	6.0 metres	3.0 metres (DVP)
West:	4.5 metres	5.0 metres (as per NCP)
Height of Buildings		
Principal buildings:	13 metres	11 metres
Indoor Amenity Building:	11 metres	11.3 metres (DVP)
Amenity Space		
Indoor Amenity:	3 m ² X 123 units = 369 m ²	The proposed 390 m ² meets the Zoning By-law requirement.
Outdoor Amenity:	3 m ² X 123 units = 369 m ²	The proposed 807 m² meets the Zoning By-law requirement.
Streamside (Part 7A)	Required	Proposed
Streamside Setbacks		
Class B (yellow-coded)	15 metres	10 metres (DVP)
Channelized Stream:		` ′
Parking (Part 5)	Required	Proposed
Number of Stalls		
Residential:	246	246
Residential Visitor:	25	30
Total:	276	276
Tandem (%):	50%	О
Bicycle Spaces		
Residential Visitor:	12	15

Setback and Building Height Variances

- The applicant is requesting the following variances:
 - (a) to reduce the minimum east rear yard and south side yard setback of the RM-30 Zone from 6.0 metres to 3.0 metres to the principal building face, for units No. 78, 91, 117, 118, 119, 120, 121, 121 and 123; and
 - (b) to reduce the side yard setback from 6 metres to 1.0 metre for parking space No. 10;
 - (c) to increase the maximum height of the Indoor Amenity Space Building of the RM-30 Zone from 11 metres to 11.3 metres.

- The setback reduction includes buildings adjacent to the pathway near the proposed detention pond, and to the riparian area to the south.
- For the east setback, adjacent the detention pond, the units with a back-of-unit interface have a standard 6 metres setback proposed, and the 3 metres setback is only for the side-of-unit interface at the northeast corner, for unit No. 91.
- The typical back-of-unit setback is 6 metres, to allow for a usable back yard. In this case, the applicant is proposing roof-top patios as the main private outdoor space, and the proposed 3 metres setback will be additional outdoor space at grade and act as a buffer to the buildings. As these units back onto a riparian area, there will not be units or pathway adjacent to the south, there are no concerns with privacy.
- The setback for parking stall No. 10 is proposed to be reduced to 1.0 metre, as it is adjacent to riparian area, and will not impact privacy or livability of adjacent neighbours.
- The applicant proposed a three-storey indoor amenity space with rooftop patio. This will allow all of the indoor amenity space to be provided on-site, without the need for cash-in-lieu. The height variance is minimal, from 11 metres to 11.3 metres.
- Staff support the requested variances to proceed for consideration.

Streamside Variance

- The applicant is requesting the following streamside setback variance:
 - (c) In Subsection B1. Streamside Setbacks Areas, of Part 7A Streamside Protection, the minimum setback from the top of bank of a Class B Channelized Stream is varied from 15 metres to 10 metres at the narrowest point.
- The applicant is seeking a variance to the streamside setback from 15 metres to 10 metres at the shortest distance, while providing a varied setback between 10 metres and 20 metres at other locations. The applicant proposes an enhanced riparian area to the east, where the detention pond is proposed, and the loss of habitat due to the setback reduction is proposed to be offset by the pond area.
- Staff support the requested variances to proceed for consideration.

Capital Projects Community Amenity Contributions (CACs)

• On December 16, 2019, Council approved the City's Community Amenity Contribution and Density Bonus Program Update (Corporate Report No. R224; 2019). The intent of that report was to introduce a new City-wide Community Amenity Contribution (CAC) and updated Density Bonus Policy to offset the impacts of growth from development and to provide additional funding for community capital projects identified in the City's Annual Five-Year Capital Financial Plan.

- The proposed development will be subject to the Tier 1 Capital Plan Project CACs. The contribution will be payable at the rate applicable at the time of Final Subdivision Approval. The current rate is \$2,000 per new unit.
- The proposed development will not be subject to the Tier 2 Capital Plan Project CACs as the proposal complies with the densities in the OCP and Secondary Plan designation.

Affordable Housing Strategy

- On April 9, 2018, Council approved the City's Affordable Housing Strategy (Corporate Report No. Ro66; 2018) requiring that all new rezoning applications for residential development contribute \$1,000 per new unit to support the development of new affordable housing. The funds collected through the Affordable Housing Contribution will be used to purchase land for new affordable rental housing projects.
- The applicant will be required to register a Section 219 Restrictive Covenant to address the City's needs with respect to the City's Affordable Housing Strategy.

Public Art Policy

• The applicant will be required to provide public art or register a Restrictive Covenant agreeing to provide cash-in-lieu, at a rate of 0.5% of construction value, to adequately address the City's needs with respect to public art, in accordance with the City's Public Art Policy requirements. The applicant will be required to resolve this requirement prior to consideration of Final Adoption.

PUBLIC ENGAGEMENT

- Pre-notification letters were sent on August 30, 2022, and the Development Proposal Signs were installed on August 24, 2022. Staff received no responses from neighbours.
- The subject development application was reviewed by the Grandview Heights Stewardship Association, Greater Hazelmere Estates Neighbourhood Association and Cloverdale District Chamber of Commerce. No comments have been received.

Hazelmere Estates Petition Area

- The site is identified in the Darts Hill NCP as part of the Hazelmere Estates Petition Area. At the time the NCP was approved, not all residents in this area were supportive of development during the Planning process. As a result, a petitioning requirement has been included.
 - The City initiated the petition once the subject application was received in 2021. Correspondence was sent to all 25 lots within the Hazelmere Estates Petition Area.
- A total of 17 lots (68%) are supportive of the City to begin processing rezoning applications. These account for 66.27% of total land (32.47 acres) in the Petition Area. Four lots were opposed, representing 16% of total lots and 16.47% of total land area.

• Out of the 21 lots that responded, 81% (17 lots) were in support, representing 80.1% of responded land area. While 19% (4 lots) were opposed, representing 19.9% of responded land area.

DEVELOPMENT PERMITS

Sensitive Ecosystems (Streamside Areas) Development Permit Requirement

- The subject property falls within the Sensitive Ecosystems Development Permit Area (DPA) for Streamside Areas in the OCP, given the location of two existing Class B (yellow-coded) watercourse which flow east. The Sensitive Ecosystems (Streamside Areas) Development Permit is required to protect aquatic and terrestrial ecosystems associated with streams from the impacts of development.
- In accordance with Part 7A Streamside Protection setbacks of the Zoning By-law, a Class B (yellow-coded) channelized watercourse requires a minimum streamside setback of 15 metres, as measured from the top of bank. The proposed setbacks require a variance from the Zoning By-law.
- The riparian area on the south portion of the site is proposed to be conveyed to the City as a lot for conservation purposes as a condition of rezoning approval, in compliance with the OCP. A Development Variance Permit is proposed to reduce the streamside setback from 15 metres to 10 metres in a few locations.
- An Ecosystem Development Plan, prepared by Mark Gollner, *R.P. Bio.*, of Marlim Ecological Consulting Ltd. and dated September 09, 2022. The report will need to be updated to reflect the correct streamside setbacks, habitat gain and loss and proposed variances. An Impact Mitigation Plan is also to be provided in support of the proposal. Once an updated report is submitted and reviewed by staff, a peer review will also be required.
- As the applicant is proposing changes to watercourses that require a Water Act Approval, those approvals are required prior to Final Approval, and any changes must be incorporated into the final report. If Provincial approvals are not granted, the applicant will need to revise the site plan. The finalized Ecosystem Development Plan and recommendations will be incorporated into the Development Permit.

Form and Character Development Permit Requirement

- The proposed development is subject to a Development Permit for Form and Character and is also subject to the urban design guidelines in the Darts Hill Neighbourhood Concept Plan (NCP).
- The proposed development generally complies with the Form and Character Development Permit guidelines in the OCP and the design guidelines in the Darts Hill Neighbourhood Concept Plan (NCP).

- The site consists of 123 townhouse units, all proposed with three-bedrooms and side by side double garages. Units face 18 Avenue and 168 Street and face the park to the south. The interface to the east has one side-of-unit condition, and the other units are facing east, adjacent to a pathway bordering the proposed detention pond.
- The indoor amenity building is located in a central location, and is adjacent the outdoor amenity space.
- The applicant has worked with staff to modify the design to a more traditional architectural style, consistent with the Darts Hill NCP, as well as addressing grading and view corridor concerns.
- The design incorporates acoustic upgrades for units facing 168 Street, as a standard requirement for all units facing arterial and collector roads.

Landscaping

• Landscaping includes one small plaza on the northwest corner of the site, and a larger plaza on the northeast corner of the site, adjacent the proposed detention pond. A landscape buffer of 5 metres is proposed along both 18 Avenue and 168 Street, as per NCP requirement.

Indoor Amenity

- The Zoning By-law requires that 369 square metres of both indoor and outdoor amenity space be provided, based on the requirement of 3 square metres per dwelling unit.
- The proposed 390 square metres of indoor amenity exceeds the minimum required under the Zoning By-law. The indoor amenity space is proposed as a stand-alone building at the centre of the site.
- The indoor amenity space is proposed to be programmed with a lobby, two multi-purpose rooms, and two meeting rooms. Stairs and an elevator are provided, as well as washrooms. There are five visitor parking spaces directly adjacent to the indoor amenity building.

Outdoor Amenity

- The Zoning By-law requires that 369 square metres of both indoor and outdoor amenity space be provided, based on the requirement of 3 square metres per dwelling unit.
- The proposed 807 square metres of outdoor amenity exceeds the minimum required under the Zoning By-law. The majority of the outdoor amenity space is proposed adjacent the indoor amenity space at the centre of the site, as well as decks and a roof top patio at the indoor amenity space building.
- The outdoor amenity space includes seating areas, picnic tables, a playground and a community garden.

Outstanding Items

- There are a limited number of Urban Design items that remain outstanding, and which do not affect the overall character or quality of the project. These generally include identifying additional opportunities for tree retention, the expansion of verandas and porches overhangs, express individual units, improve the amenity building expression with a more residential character, improve interfaces where grading is challenging.
- The applicant has been provided a detailed list identifying these requirements and has agreed
 to resolve these prior to Final Approval of the Development Permit, should the application be
 supported by Council.

TREES

• Tim Vandenber, ISA Certified Arborist of Mike Fadum and Associated Ltd prepared an Arborist Assessment for the subject property. The table below provides a summary of the tree retention and removal by tree species:

Table 1: Summary of Tree Preservation by Tree Species:

Tree Species		isting	Remove	Retain
Alde	r and Co	ttonwood	Ггееѕ	
Alder / Cottonwood		54	54	0
(excluding		ous Trees nd Cottonwo	ood Trees)	
Bigleaf Maple		1	1	0
	Conifer	ous Trees		
Western Red Cedar		61	61	0
Giant Sequoia		2	2	0
Total (excluding Alder and Cottonwood Trees)		64	64	o
Additional Trees in the proposed Riparian Area		107	78	29
Total Replacement Trees Proposed (excluding Boulevard Street Trees)	l	191		
Total Retained and Replacement T	rees	191		
Contribution to the Green City Pro	ogram n/a			

• The Arborist Assessment states that there are a total of 64 mature trees on the site, excluding Alder and Cottonwood trees. 54 existing trees, approximately 46 % of the total trees on the site, are Alder and Cottonwood trees. It was determined that no trees can be retained as part of this development proposal. The proposed tree retention was assessed taking into consideration the location of services, building footprints, road dedication and proposed lot grading.

- Table 1 includes an additional 107 protected trees that are located within the riparian area. The trees within the riparian area will be retained, except where removal is required due to construction of the detention pond or hazardous conditions. This will be determined at a later time, in consultation with the Parks, Recreation and Culture Department.
- For those trees that cannot be retained, the applicant will be required to plant trees on a 1 to 1 replacement ratio for Alder and Cottonwood trees, and a 2 to 1 replacement ratio for all other trees. This will require a total of 182 replacement trees on the site. The applicant proposes 191 replacement trees which exceeds the replacement requirement.
- The new trees on the site will consist of a variety of trees including Green Japanese Maple, Red Pocket Maple, Pyramidal European Hornbeam, Forest Pansy Redbud, Pink Flowering Dogwood, Serbian Spruce, Daybreak Cherry, Douglas Fir, Ornamental Pear, Pin Oak, Giant Redwood and Japanese Stewartia, as well as a variety of shrubs.
- In summary, a total of 191 trees are proposed to be retained or replaced on the site with no contribution required to the Green City Program.

INFORMATION ATTACHED TO THIS REPORT

The following information is attached to this Report:

Appendix I. Survey Plan, Proposed Subdivision Layout, Site Plan, Building Elevations,

Landscape Plans and Perspective

Appendix II. Engineering Summary
Appendix III. School District Comments

Appendix IV. Summary of Tree Survey and Tree Preservation

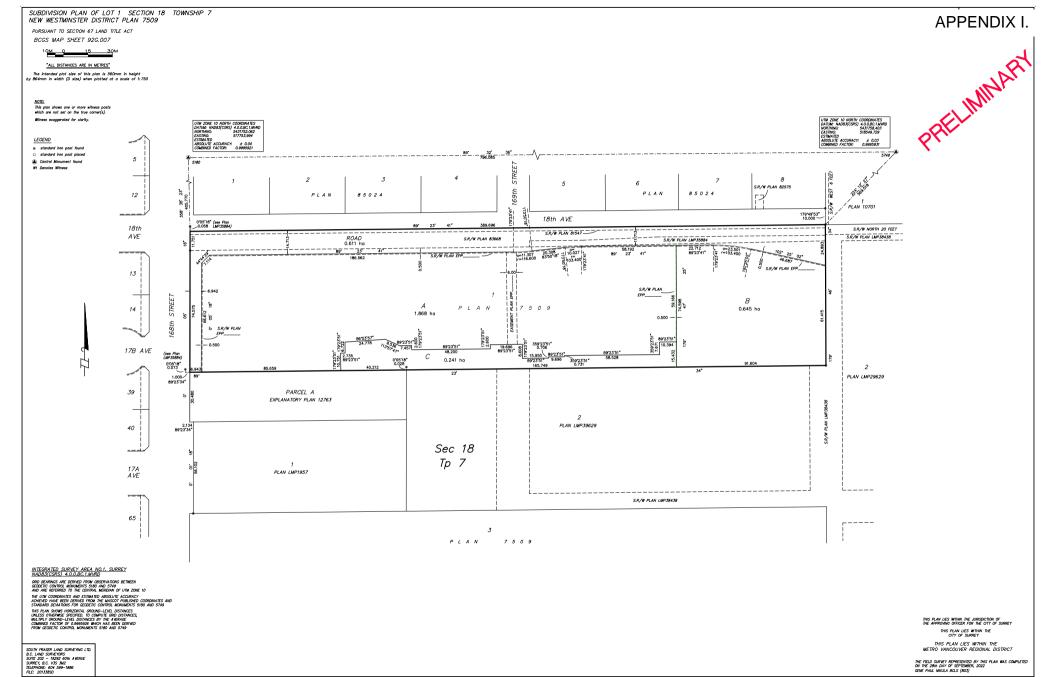
Appendix V. NCP Plan

Appendix VI. Development Variance Permit No. 7921-0174-00

approved by Shawn Low

Jeff Arason Acting General Manager Planning and Development

LFM/cm



THE FIELD SURVEY REPRESENTED BY THIS PLAN WAS COMPLETED ON THE 28th DAY OF SEPTEMBER, 2022
GENE PAUL NIKULA BCLS (803)

P.LO. 011-234-385

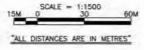
SUBJECT PROPERTY MAY BE AFFECTED BY STATUTORY RIGHT OF WAY ACT77538(PLAN 81547), STATUTORY RIGHT OF WAY AC43338(PLAN 83668), STATUTORY RIGHT OF WAY BL393829(PLAN LMP35884)

CIVIC ADDRESS: #1788 168th STREET

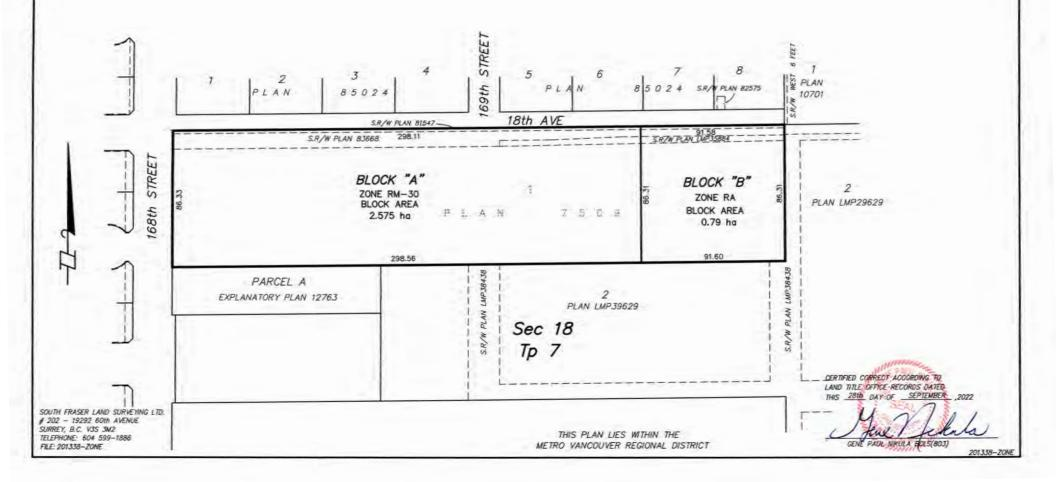
SURVEY PLAN TO ACCOMPANY CITY OF SURREY ZONING BYLAW No.___ OF LOT 1 SECTION 18 TOWNSHIP 7 NEW WESTMINSTER DISTRICT PLAN 7509

CITY OF SURREY

B.C.G.S. 92G.007



	BOOK OF	F REFERENCE			
LOT	DESCRIPTION	PLAN	AREA	BLOCK	ZONE
PART OF LOT 1	SECTION 18 TOWNSHIP 7	7509	2.575 ho	BLOCK "A"	RM-30
PART OF LOT 1	SECTION 18 TOWNSHIP 7	7509	0.79 ha	BLOCK "B"	RA



1788 168 St.

Surrey, BC V3Z 9X3

Re-Isssued for DP Resubmission: 2022-09-28

Architect Ankenman Marchand Architects 1845 West 5th Awetuse Vancouver, BC V63 1N5 Contact: Tim Ankenman Email: timothyligamaschitects.com Tel: 604.872.2595 Fax: 604.872.2505 Mike Fadum and Associates LTD. # 105, 8277 129 St. Surrey, BC V3W 0A6 Contact: Mike Fadum Email: mid-adum@tadum.ca Tel: 778.593.0300 Fax: 778.593.0302

HUB Engineering Inc.
Suite 212, 12992 - 76 Avenue
Surrey, BC V3W 2V6
Contact Mike Kompter
Ernalt Molghub-inc.com
Tel: 604.572.4328.#200 Fax: 604.501.1625

MarLim Ecological Consulting Ltd. 12676 19A Ave. South Surrey, BC V4A 9G6 Contact: Mark Gollner Email: mark@marlimecological.com Tet: 604.531.4338 Fax: 250.564.4335

Braun Geotechnical 102 19040 95A Ave. Sumey, BC V4N 4P3 Contact: Gene Paul Email: info@braungeo.com Tel: 604.513.4190 Fax: 604.513-4195

Landscaping PMG Landscape Architects
Suite C100 - 4185 Sill Creek Drive
Burnaby, BC V6C 6G9
Contact: Caelin Griffiths
Email: caelan@pmglandscape.com
Tel: 604.294.0011 Fax: 604.294.0022

South Faser Land Surveying LTD. #202 19292 60 Ave. Surrey, BC V3S 3M2 Contact: Dennis Rolph Email: info@southfasersurvey.ca Tel: 604.599.1886 Fax:



	Sheet List
Sheet Number	Sheet Name
A001	COVER PAGE & DRAWING LIST
A002	STATISTICS
A003B	SITE AREA DEDUCTIONS (CONT'D)
A004	CONTEXT
A010	OVERALL & RIPARIAN SITE PLAN
A011	FIREFIGHTING ACCESS PLAN
A040	SHADOW STUDY WEST - SPRING EQUINOX
A041	SHADOW STUDY WEST - SUMMER SOLSTICE
A042	SHADOW STUDY WEST - FALL EQUINOX
A043	SHADOW STUDY WEST - WINTER SOLSTICE
A044	SHADOW STUDY EAST - SPRING EQUINOX
A045	SHADOW STUDY EAST - SUMMER SOLSTICE
A046	SHADOW STUDY EAST - FALL EQUINOX
A047	SHADOW STUDY EAST - WINTER SOLSTICE
A100	SITE PLAN - WEST SITE
A101	SITE PLAN - EAST SITE
A110	LEVEL 2 PLAN - WEST SITE
A111	LEVEL 2 PLAN - EAST SITE
A120	LEVEL 3 PLAN - WEST SITE
A121	LEVEL 3 PLAN - EAST SITE
Δ130	ROOF LEVEL PLAN - WEST SITE

	Sheet List
Sheet Number	Sheet Name
A131	ROOF LEVEL PLAN - EAST SITE
A200	WEST SITE - OVERALL ELEVATIONS
A201	EAST SITE - OVERALL ELEVATIONS
A300	WEST SITE - AISLE ELEVATIONS
A301	WEST SITE - AISLE ELEVATIONS
A302	WEST SITE - AISLE ELEVATIONS
A303	EAST SITE - STREET SECTIONS
A304	EAST SITE - STREET SECTION
A305	EAST SITE - AISLE SECTIONS
A652	UNIT B (MID) - Landing Entry
A653	UNIT C1 (END)
A654	UNIT C2 (END)
A655	UNIT D (MID)
A660	TYPICAL UNIT E
A800	AMENITY PLANS
A805	AMENITY PLANS
A810	AMENITY ELEVATIONS
A815	AMENITY ELEVATIONS
A900	PROJECT ENTRY SIGNAGE DETAILS
A910	RENDERINGS

ARCHITECTS

1645 West 5th Avenue Vancouver, BC V6J 1N5

(604) 872-2595Fax: (604) 872-2505 Email: office@AMArchitects.com

1788 168th St. Surrey, B.C. V3Z 9X3 Drawing: COVER PAGE & DRAWING LIST

Project: 2102 Owner 1788 168th St.

Project Status: Permitting

	SL	IBMISSION
Da	te m-oo)	Description
2021-06-	04 ISSUED FO	R DP SUBMISSION_
2021-12-	10 RE-ISSUED	FOR SUBMISSION
2022-06-	10 RE-ISSUED	FOR SUBMISSION
2022-07-	18 RE-ISSUED	FOR SUBMISSION
2022-05-	28 RE-ISSUED	FOR SUBMISSION
	F	REVISION
No.	Date	Description

rawings in this set to be read in conjunction	with each other. Any



1788 168 St.

Surrey, BC V3Z 9X3

Re-Isssued for DP Resubmission: 2022-09-28

STATISTICS

Civic Address:

1788 168 St Surrey, BC V3Z 9X3

FOLIO: 7189-00004-5

011-234-385

PLAN DESCRIPTION:

LOT 1 SECTION 18 TOWNSHIP 7 PLAN NWP7509 NWD EXCEPT PLAN RW 83668.

-ALTAMONT 28TH-WESTBAY SCHOOL

NCP DESIGNATION: 20 UPA (Base) +4UPA (Zero Carbon Incentive)

GARBAGE DAY:

RECYCLING SERVICE:

PROPOSED ZONING: CD based on RM-30

PROPOSED USE:

NET SITE:

18 680 m²

GROSS SITE:

DEVELOPMENT DATA

REQUIRED

LOT COVERAGE:

Buildings and Structures 45%

SETBACKS

5.0 m Rear 6.0 m Side 5.0 m

BUILDING HEIGHT

13.0 m (Townhouses)

Accessory 11.0 m (Indoor Amenity Bldgs)

NUMBER OF RESIDENTIAL UNITS

DENISTY

units per hectare (net)

75 UPH

units per acre & hectare (net) 24 UPA

FAR (net) 1.0 FAR

AMENITY SPACE

3 m² x 123 units = 369 m² Outdoor 3 m² x 123 units = 369 m²

PARKING Residential, 3 Bedroom + 2 per unit x 123 units Amenity 0.2 per unit x 123 units = 25 Total Number of Parking Spaces 0.2 per Visitor Stall # Disabled stalls # Small cars 25% of stalls = 0.25 x 28 = 6 Bike stalls 12 stalls

PROPOSED

LOT COVERAGE:

7,642 m² / 33,650 m² (23%) **Buildings and Structures**

SETBACKS Front

5.0 m Rear 3.0 m (Pond) Side

BUILDING HEIGHT

10.97 m (Residential Unit) Accessory 11.29 m (Amenity Building)

Per Surrey Bylaw "Building Height" definition (b), our Amenity Building height measurement does not include elevator

service rooms nor the dormer elements at the facade, and is measured from main entry level to top of stair flat roof.

NUMBER OF RESIDENTIAL UNITS

3 bedroom + Units 123 RESIDENTIAL 17,335.21 m² 186,594.68 SF 3 storeys w/ roof access

DENISTY

<u>UPH</u>
West ribarian area Setback and East detention zone SRW: excluded

units per acre & hectare (net) 123 units / 2.04 He = 60 UPH

Site Net Area for Density: $18,680 \text{ m}^2 + 1,747.2 \text{ m}^2 = 20,427.2 \text{ m}^2 (5.05 \text{ Ac})$ 123 units / 5.05 ac = 24 UPA

PAR (11et)
West riparian area Setback and East detention zone SRW: excluded

Excludes basements, crawl spaces, balconies, canopies, terraces, decks, and indoor amenity spaces

17.335 m2 (Residential Area) / 18.680 m2 (Site Net Area) = 0.93 FAR

AMENITY SPACE

Unit Type	Level	Area	Area SF
AMENITY - INDOOR			
West Amenity Building	LEVEL 1	43.28 m ²	465.86 SF
West Amenity Building	LEVEL 2	187.51 m ²	2,018.36 SF
West Amenity Building	LEVEL 3	159.49 m ²	1,716.73 SF
		390.28 m ²	4,200.94 SF
West Site Play Area			
AMENITY	GROUND LEVEL	139.28 m ²	1,499.22 SF
West Amenity Building	LEVEL 1	32.46 m ²	349.4 SF
West Amenity Building	LEVEL 1	35.93 m ²	386.77 SF
West Amenity Building	LEVEL 3	22.41 m ²	241.19 SF
West Amenity Building	ROOF	166.05 m ²	1,787.39 SF
		396.14 m²	4,263.97 SF
Grand total		786.42 m ²	8,464.91 SF

PARKING

Residential, 3 Bedroom +	2 per unit	= 246	
Amenity		= 0	
Visitor		= 25	
Req.'d by Surrey Transportation Department		= 5	
Total Number of Parking Spaces		= 276	
# Disabled stalls		= 1	
# Small cars		= 0	

Bike stalls 15 stalls

DESIGN RATIONALE

The intent of this development at 1788 168st in Surrey is to modernize the area from vast lots currently for farms or large single family estates into a 123 unit multi-family neighborhood. This design will facilitate amenities such a clubhouse and outdoor park land addressing the growing demand of housing in Surrey while maintaining greenspace.

The site is flanked with existing 168 St on the West property and 18 Ave to the North. Mid-site -169St currently terminates and will become our development's main entrance catering fire-truck access and it's maneuverability. On the East -170A Ave. per the Dart's Hill Neighbourhood Community Plan is envisioned as a pedestrian street that is reflected on our Site Plan. All service connections run East-to-West and connect with 168 St.

Streams criss-cross through the East and West sites. We propose a detention pond to accommodate the East stream and riparian areas, while also providing a landscaped area for inhabitants. The swales on the West site are to be removed

(604) 872-2595Fax: (604) 872-2505 Email: office@AMArchitects.com

1645 West 5th Avenue Vancouver, BC V6J 1NF

Project: 2102 Owner

1788 168th St.

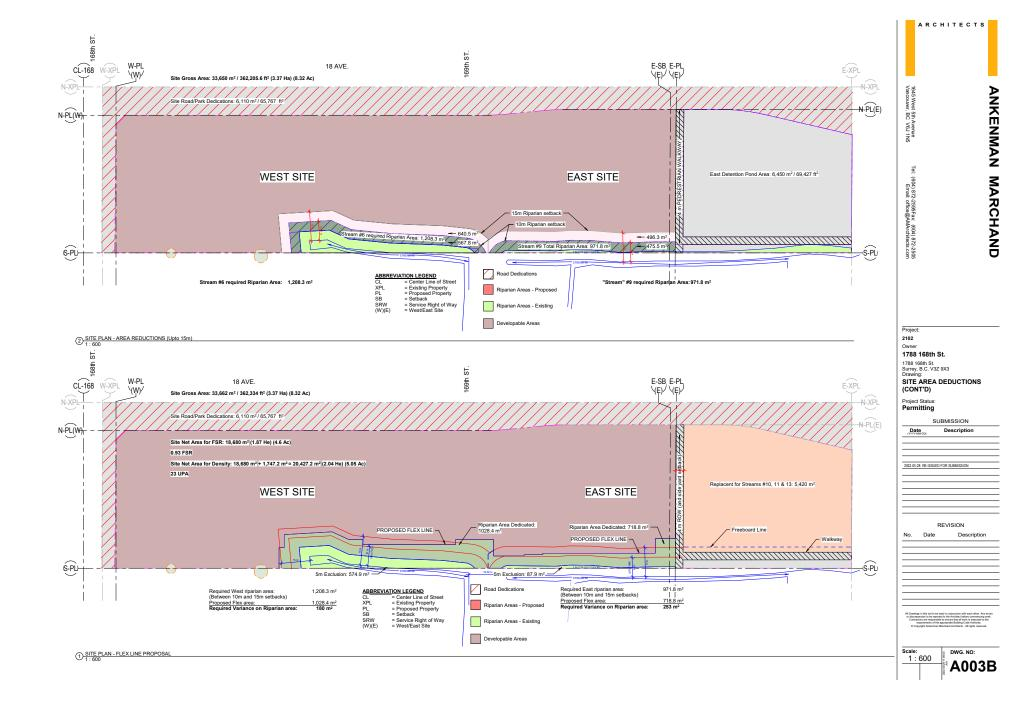
1788 168th St. Surrey, B.C. V3Z 9X3 Drawing:

STATISTICS

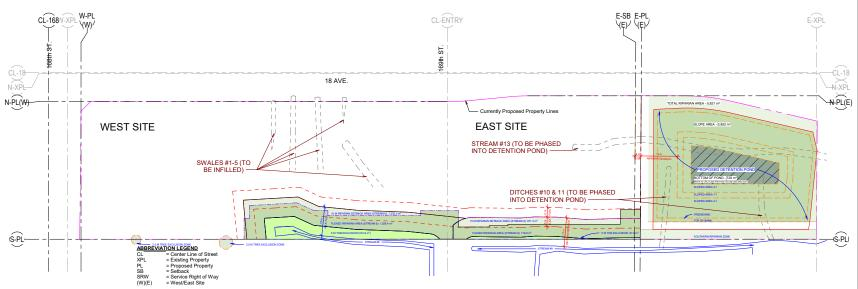
Project Status: Permitting

	SU	IBMISSION
Date	9 M-DD)	Description
2021-06-0	4 ISSUED FOR	R DP SUBMISSION_
2021-12-1	RE-ISSUED	FOR SUBMISSION
2022-06-1	RE-ISSUED	FOR SUBMISSION
2022-07-1	B RE-ISSUED	FOR SUBMISSION
2022-09-2	B RE-ISSUED	FOR SUBMISSION
	F	REVISION
Nο	Date	Description









ANKENMAN MARCHAND

ARCHITECTS

(604) 872-2595Fax: (604) 872-2505 Email: office@AMArchitects.com

1645 West 5th Avenue Vancouver, BC V6J 1N5

 $\stackrel{\mathsf{N}}{\bigoplus}$

Project: 2102 Owner

1788 168th St.

1788 168th St. Surrey, B.C. V3Z 9X3 Drawing: OVERALL & RIPARIAN SITE

PLAN

Project Status: Permitting

SUBMISSION

(YYYY-MM-DI)	Description
021-06-04 IS	SUED FOR DP SUBMISSION
021-12-10 R	E-ISSUED FOR SUBMISSION
022-06-10 R	E-ISSUED FOR SUBMISSION
022-07-18 R	E-ISSUED FOR SUBMISSION
022-09-28 R	E-ISSUED FOR SUBMISSION

REVISION ate Description

No. Date Description

Drawings in this set to be read in conjunction with each other. Any or discrepancies to be reported to the Architect before commercing we Contractors are responsible to ensure that all work is executed to the requirements of the appropriate Building Code Authority.

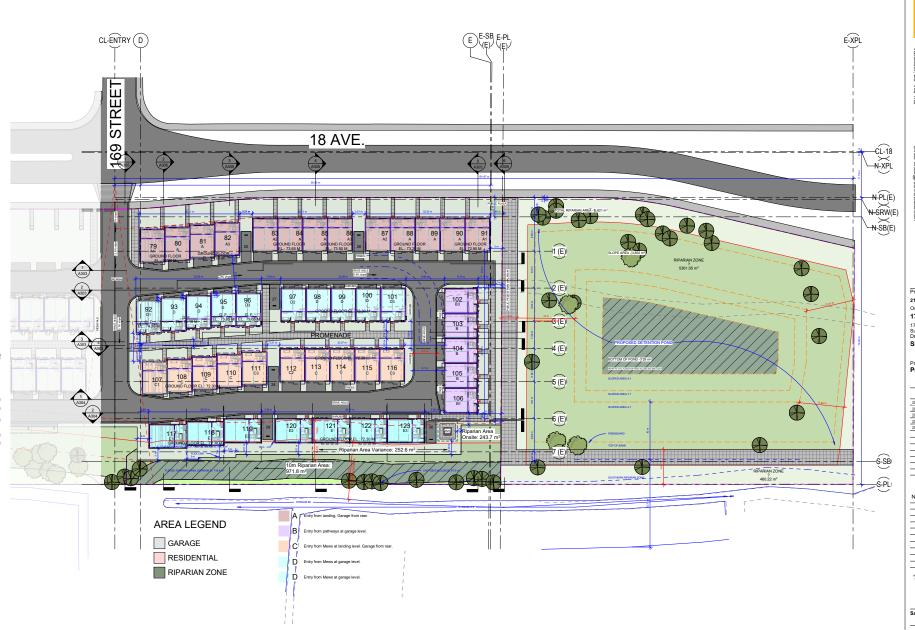


1645 West 5th Avenue Vancouver, BC V6J 1N5

(604) 872-2595Fax: (604) 872-2505 Email: office@AMArchitects.com

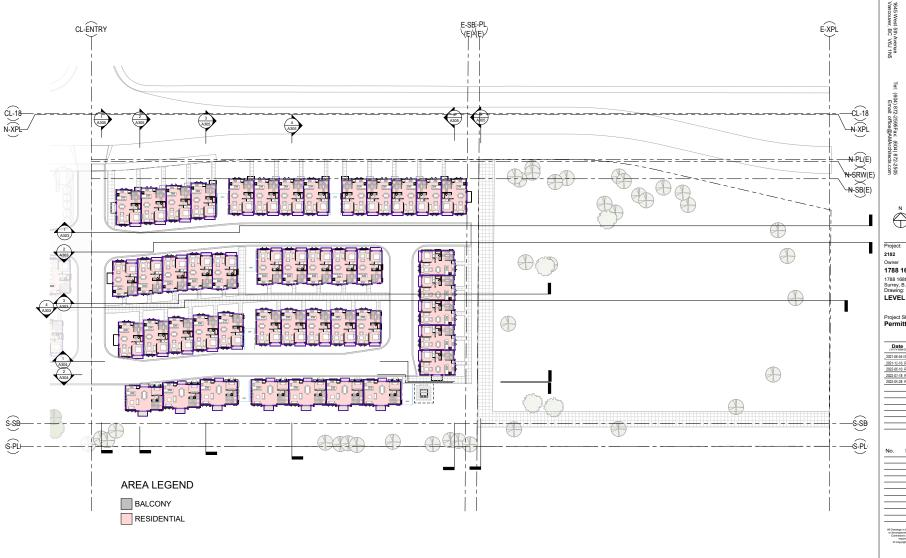








A110



ANKENMAN MARCHAND

ARCHITECTS

(604) 872-2595Fax: (604) 872-2505 Email: office@AMArchitects.com

1788 168th St.

1788 168th St.
1788 168th St.
Surrey, B.C. V3Z 9X3
Drawing:
LEVEL 2 PLAN - EAST SITE

Project Status: Permitting

Date (************************************	Description
021-06-04 ISSUED	FOR DP SUBMISSION
021-12-10 RE-ISSL	JED FOR SUBMISSION
022-06-10 RE-ISSL	JED FOR SUBMISSION
022-07-18 RE-ISSL	JED FOR SUBMISSION
022-09-28 RE-ISSL	JED FOR SUBMISSION
022-09-28 RE-ISSL	JED FOR SUBMISSION

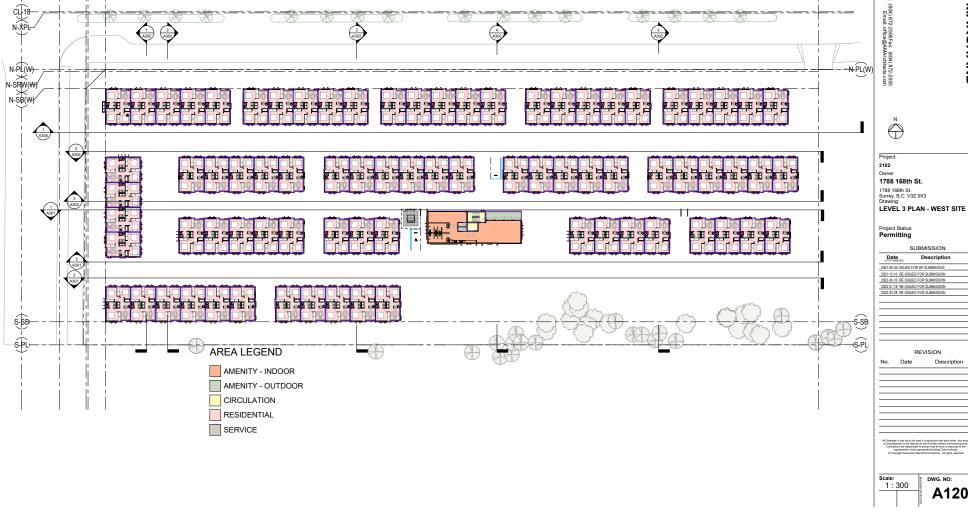
REVISION

Scale: 1:300

W-PLW-SRWW-SB

CL-168

W-XPL



ANKENMAN MARCHAND

ARCHITECTS

1645 West 5th Avenue Vancouver, BC V6J 1N5

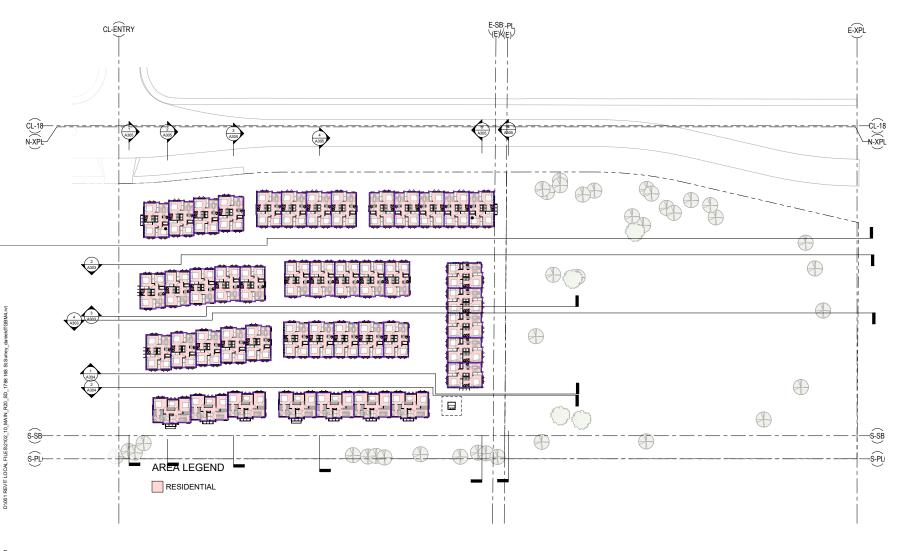
CL-ENTRY

(604) 872-2595Fax: (604) 872-2505 Email: office@AMArchitects.com

(YYY-MMOR) 2021-06-04 ISSUED FOR DP SUBMISSION 2021-12-10 RE-ISSUED FOR SUBMISSION 2022-06-10 RE-ISSUED FOR SUBMISSION 2022-07-18 RE-ISSUED FOR SUBMISSION	Date	Description
2021-12-10 RE-ISSUED FOR SUBMISSION 2022-06-10 RE-ISSUED FOR SUBMISSION		Description
2022-06-10 RE-ISSUED FOR SUBMISSION	2021-06-04 ISSUED	FOR DP SUBMISSION
	2021-12-10 RE-ISSI	UED FOR SUBMISSION
2022-07-18 RE-ISSUED FOR SUBMISSION	2022-06-10 RE-ISSI	UED FOR SUBMISSION
	2022-07-18 RE-ISSI	UED FOR SUBMISSION
2022-09-28 RE-ISSUED FOR SUBMISSION	2022-09-28 RE-ISSI	UED FOR SUBMISSION

A120

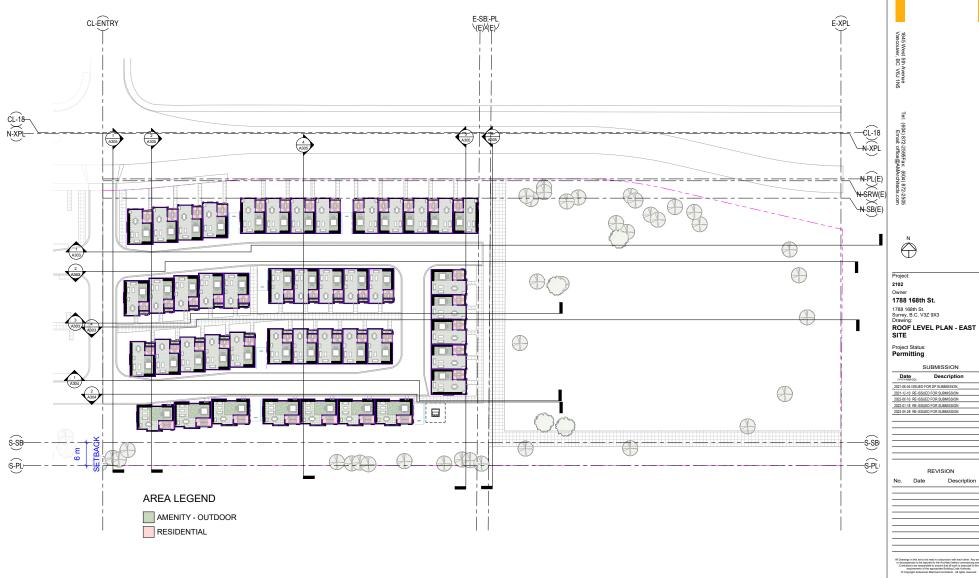
ANKENMAN MARCHAND



Date (mm-MM-00)	Description
021-06-04 ISSUED	FOR DP SUBMISSION
021-12-10 RE-ISSU	JED FOR SUBMISSION
022-06-10 RE-ISSL	JED FOR SUBMISSION
022-07-18 RE-ISSU	JED FOR SUBMISSION
022-05-28 RE-ISSL	JED FOR SUBMISSION

Scale: 1:300

A121



ANKENMAN MARCHAND

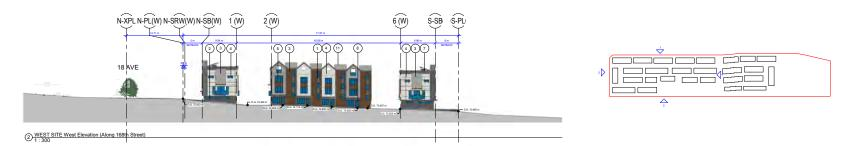
ARCHITECTS

Date (mm-MM-DD)	Description
021-06-04 ISSUE	D FOR DP SUBMISSION
221-12-10 RE-IS	SUED FOR SUBMISSION
022-06-10 RE-IS	SUED FOR SUBMISSION
022-07-18 RE-IS	SUED FOR SUBMISSION
2022-09-28 RE-IS	SUED FOR SUBMISSION

REVISION Description

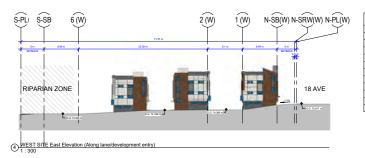
Scale: 1:300







3 WEST SITE South Elevation (facing future park)
1:300



	Material Legend
Key Value	Keynote Text
1	FIBER CEMENT WALL PANELS, RECESSED SHADOW REVEAL ON 4" MAX GRID PATTERN, FINISH: SMOOTH, COLOUR: LIGHT GREY
2	FIBER CEMENT WALL PANELS, RECESSED SHADOW REVEAL ON 4" MAX GRID PATTERN, FINISH: SMOOTH, COLOUR: JAMES HARDIE COLORPLUS: IRON GRAY
3	FIBER CEMENT WALL LAP SIDING FINISH: CEDAR MILLED, COLOUR: CEDAR
4	FIBER CEMENT WALL PANELS - COLOUR: JAMES HARDIE COLORPLUS: ARCTIC WHITE
5	VINYL WINDOWS - FRAME COLOUR: CHARCOAL
6	VINYL FULLY GLAZED PATIO SLIDING DOOR - COLOUR: IRON GRAY
7	VINYL GLAZED PATIO DOOR - COLOUR: IRON GRAY
8	UNIT ENTRANCE DOOR, PREFINISHED ALUMINUM, HIGH EFFICIENCY, DOUBLE GLAZED. MULLION AND DOOR COLOUR: IRON GRAY
9	PAINTED STEEL OVERHEAD GARAGE DOOR
10	RAILING ALUMINUM AND GLASS PANEL - BOTTOM FILL
11	ROOF - ASPHALT SHINGLES

ANKENMAN MARCHAND

ARCHITECTS

(604) 872-2595Fax: (604) 872-2505 Email: office@AMArchitects.com

Project: 2102 Owner

1788 168th St.

1788 168th St. Surrey, B.C. V3Z 9X3 Drawing:

WEST SITE - OVERALL ELEVATIONS

Project Status: Permitting

Date (YYYY-MM-DD)	Description
021-06-04 ISSUED	FOR DP SUBMISSION
021-12-10 RE-ISSL	JED FOR SUBMISSION
022-06-10 RE-ISSL	JED FOR SUBMISSION
022-07-18 RE-ISSL	JED FOR SUBMISSION
2022-09-28 RE-ISSL	JED FOR SUBMISSION

NO.	Date	Description	
			Ξ.
			_
			_
			_
			_
			_
			_
			_

REVISION

All Drawings in this set to be read in conjunction with each other. Any e or discrepancies to be reported to the Architect before commencing we Contractors are responsible to ensure that all work is essociated to requirements of the appropriate Building Code Authority. If Comprehe february and Marchand for Printers. All other reserved.



A200

1645 West 5th Avenue Vancouver, BC V6J 1N5

(604) 872-2595Fax: (604) 872-2505 Email: office@AMArchitects.com

1788 168th St. Surrey, B.C. V3Z 9X3 Drawing:

EAST SITE - OVERALL

Project: 2102 Owner 1788 168th St.

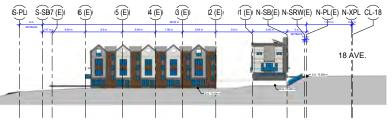
No.

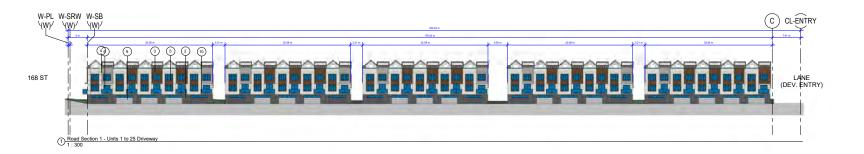


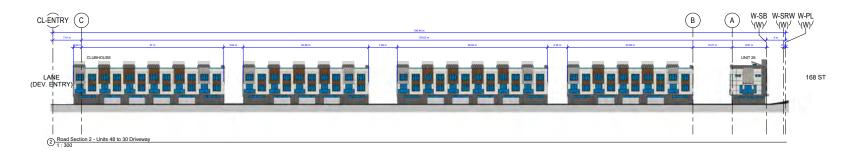














Material Legend		
Key Value	Keynote Text	
1	FIBER CEMENT WALL PANELS, RECESSED SHADOW REVEAL ON 4' MAX GRID PATTERN, FINISH: SMOOTH, COLOUR: LIGHT GREY	
2	FIBER CEMENT WALL PANELS, RECESSED SHADOW REVEAL ON 4" MAX GRID PATTERN, FINISH: SMOOTH, COLOUR: JAMES HARDIE COLORPLUS: IRON GRAY	
3	FIBER CEMENT WALL LAP SIDING FINISH: CEDAR MILLED, COLOUR: CEDAR	
4	FIBER CEMENT WALL PANELS - COLOUR: JAMES HARDIE COLORPLUS: ARCTIC WHITE	
5	VINYL WINDOWS - FRAME COLOUR: CHARCOAL	
6	VINYL FULLY GLAZED PATIO SLIDING DOOR - COLOUR: IRON GRAY	
7	VINYL GLAZED PATIO DOOR - COLOUR: IRON GRAY	
8	UNIT ENTRANCE DOOR, PREFINISHED ALUMINUM, HIGH EFFICIENCY, DOUBLE GLAZED. MULLION AND DOOR COLOUR: IRON GRAY	
9	PAINTED STEEL OVERHEAD GARAGE DOOR	
10	RAILING ALUMINUM AND GLASS PANEL - BOTTOM FILL	
11	ROOF - ASPHALT SHINGLES	



ANKENMAN MARCHAND

ARCHITECTS

1645 West 5th Avenue Vancouver, BC V6J 1N5

Tel

(604) 872-2595Fax: (604) 872-2505 Email: office@AMArchitects.com

Project:
2102
Owner
1788 168th St.
1788 168th St.
1788 168th St.
Surrey, B.C. V3Z 9X3
Drawing:
WEST SITE - AISLE
ELEVATIONS

Project Status: Permitting

SUBMISSION

Date
Description
(VYYAGAGO)

2011-06 AL ISSUED FOR DE SUBMISSION
2011-10 RE-SISSUED FOR SUBMISSION
2012-01 RE-SISSUED FOR SUBMISSION
2012-01 RE-SISSUED FOR SUBMISSION
2012-01 RE-SISSUED FOR SUBMISSION
2012-01 RE-SISSUED FOR SUBMISSION

No. Date Description

REVISION

All Drawings in this set to be read in conjunction with each other. Any or discrepancies to be reported to the Architect before commencing write Contractors are responsible to ensure that all work is associated to the requirements of the appropriate Building Code Authority.


© Convinté révierment Marchand Architects. All softs reserved.



A300









ANKENMAN MARCHAND

ARCHITECTS

Project: 2102 Owner

1645 West 5th Avenue Vancouver, BC V6J 1N5

(604) 872-2595Fax: (604) 872-2505 Email: office@AMArchitects.com

1788 168th St.

1788 168th St. Surrey, B.C. V3Z 9X3 Drawing: WEST SITE - AISLE ELEVATIONS

Project Status: Permitting

Date (YYYY-MM-DD)	Description
2021-06-04 ISSUED	FOR DP SUBMISSION
2021-12-10 RE-ISSL	UED FOR SUBMISSION
2022-06-10 RE-ISSL	UED FOR SUBMISSION
2022-07-18 RE-ISSL	UED FOR SUBMISSION
2022-09-28 RE-ISSL	UED FOR SUBMISSION

REVISION

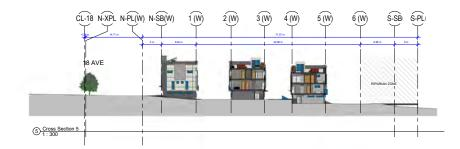


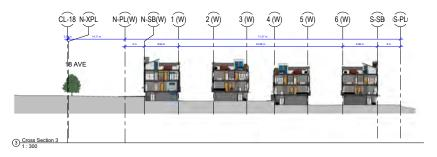


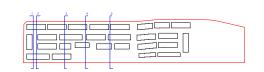












1645 West 5th Avenue Vancouver, BC V6J 1N5

ARCHITECTS

(604) 872-2595Fax: (604) 872-2505 Email: office@AMArchitects.com

Project: 2102 Owner

1788 168th St. 1788 168th St. Surrey, B.C. V3Z 9X3 Drawing:

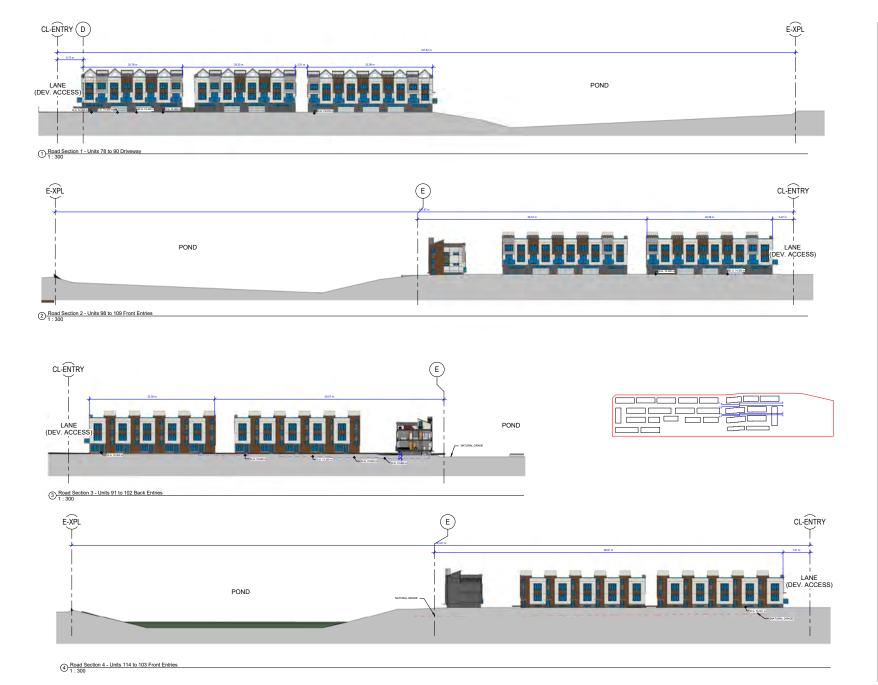
WEST SITE - AISLE ELEVATIONS

Project Status: Permitting

Date (************************************	Description
2021-06-04 ISSUED	FOR DP SUBMISSION_
021-12-10 RE-ISSL	JED FOR SUBMISSION
022-06-10 RE-ISSU	JED FOR SUBMISSION
022-07-18 RE-ISSL	JED FOR SUBMISSION
022-09-28 RE-ISSL	JED FOR SUBMISSION

0.	Date	Description





ANKENMAN MARCHAND

ARCHITECTS

(604) 872-2595Fax: (604) 872-2505 Email: office@AMArchitects.com

1645 West 5th Avenue Vancouver, BC V6J 1N5

Project: 2102 Owner

1788 168th St.

1788 168th St. Surrey, B.C. V3Z 9X3 Drawing:

EAST SITE - STREET SECTIONS

Project Status: Permitting

SUBMISSION

SSUED FOR DP SUBMISSION
RE-ISSUED FOR SUBMISSION

REVISION

No. Description

Scale: As indicated







1645 West 5th Avenue Vancouver, BC V6J 1NS	ANKENMAN
Tel: (604) 872-2595Fax: (604) 872-2505 Email: office@AMArchitects.com	MARCHAND
Project:	
Owner 1788 168th St.	
1788 168th St. Surrey, B.C. V3Z 9X3 Drawing: EAST SITE - STREET SECTION	
Project Status: Permitting	
SUBMISSION Date Description	
Date Description	

(7171-600	HUU)
2021-06-04	ISSUED FOR DP SUBMISSION
2021-12-10	RE-ISSUED FOR SUBMISSION
2022-06-10	RE-ISSUED FOR SUBMISSION
2022-07-18	RE-ISSUED FOR SUBMISSION
2022-05-28	RE-ISSUED FOR SUBMISSION

_

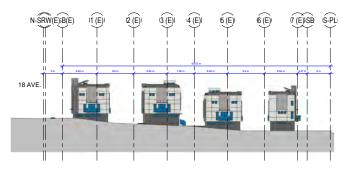
REVISION

Description

All Drawings in this set to be read in conjunction with each other. Any or or discrepancies to be reported to the Architect before commencing wo Contractors are responsible to ensure that all work is esscuted to the requirements of the appropriate Building Code Authority. If Convolvat Ankerman Marchand Architects. All rights reserved.





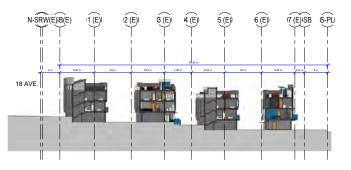


1:300 EAST SITE DEV. ENTRY SECTION

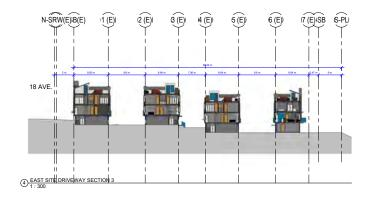


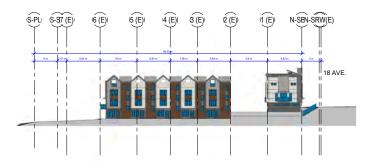


5 EAST SITE DRIVEWAY SECTION 4 1:300

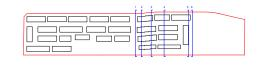


(2) EAST SITE DRIVEWAY SECTION 1 1:300





6 EAST SITE DRIVEWAY SECTION 5 1:300



ANKENMAN MARCHAND

ARCHITECTS

Project: 2102 Owner

1645 West 5th Avenue Vancouver, BC V6J 1N5

(604) 872-2595Fax: (604) 872-2505 Email: office@AMArchitects.com

1788 168th St. 1788 168th St. Surrey, B.C. V3Z 9X3 Drawing:

EAST SITE - AISLE SECTIONS

Project Status: Permitting

2021-06-04 ISSUED FOR DE	SUBMISSION
2021-12-10 RE-ISSUED FO	R SUBMISSION
2022-06-10 RE-ISSUED FO	R SUBMISSION
2022-07-18 RE-ISSUED FO	R SUBMISSION
2022-09-28 RE-ISSUED FOR SUBMISSION	

REVISION

Description





1: 100 Typology 1 - 6 Unit Block - South Elevation



3 Typology 1 - 6 Unit Block - North Elevation 1:100

	Material Legend		
Key Value	Keynote Text		
1	FIBER CEMENT WALL PANELS, RECESSED SHADOW REVEAL ON 4' MAX GRID PATTERN, FINISH: SMOOTH, COLOUR: LIGHT GREY		
2	FIBER CEMENT WALL PANELS, RECESSED SHADOW REVEAL ON 4" MAX GRID PATTERN, FINISH: SMOOTH, COLOUR: JAMES HARDIE COLORPLUS: IRON GRA		
3	FIBER CEMENT WALL LAP SIDING FINISH: CEDAR MILLED, COLOUR: CEDAR		
4	FIBER CEMENT WALL PANELS - COLOUR: JAMES HARDIE COLORPLUS: ARCTIC WHITE		
5	VINYL WINDOWS - FRAME COLOUR: CHARCOAL		
6	VINYL FULLY GLAZED PATIO SLIDING DOOR - COLOUR: IRON GRAY		
7	VINYL GLAZED PATIO DOOR - COLOUR: IRON GRAY		
8	UNIT ENTRANCE DOOR, PREFINISHED ALUMINUM, HIGH EFFICIENCY, DOUBLE GLAZED. MULLION AND DOOR COLOUR: IRON GRAY		
9	PAINTED STEEL OVERHEAD GARAGE DOOR		
10	RAILING ALUMINUM AND GLASS PANEL - BOTTOM FILL		
11	ROOF - ASPHALT SHINGLES		



2 Typology 1 - 6 Unit Block - East Elevation
1: 100



Typology 1 - 6 Unit Block - West Elevation
1:100

1645 West 5th Avenue Vancouver, BC V6J 1N5

(604) 872-2595Fax: (604) 872-2505 Email: office@AMArchitects.com

Project: 2102

Owner 1788 168th St.

1788 168th St.
1788 168th St.
Surrey, B.C. V3Z 9X3
Drawing:
5 BLOCK (TYPOLOGY 1)
ELEVATIONS

Project Status: Permitting

SUBMISSION

Date (************************************	Description
2021-06-04 ISSUED	FOR DP SUBMISSION
2021-12-10 RE-ISSI	UED FOR SUBMISSION
2022-06-10 RE-ISSI	UED FOR SUBMISSION
2022-07-18 RE-ISSI	UED FOR SUBMISSION
2022-09-28 RE-ISSI	UED FOR SUBMISSION

REVISION

No. Date Description

Scale: 1:100

- VARIES PER 3, 4, 5 UNIT BLOCK



2 Typology 2 - 6 Unit Block - South Elevation 1:100

VARIES PER 3, 4, 5 UNIT BLOCK -

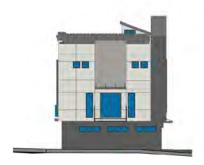


3 Typology 2 - 6 Unit Block - North Elevation
1:100

	Material Legend		
Key Value	Keynote Text		
1	FIBER CEMENT WALL PANELS, RECESSED SHADOW REVEAL ON 4' MAX GRID PATTERN, FINISH: SMOOTH, COLOUR: LIGHT GREY		
2	FIBER CEMENT WALL PANELS, RECESSED SHADOW REVEAL ON 4" MAX GRID PATTERN, FINISH: SMOOTH, COLOUR: JAMES HARDIE COLORPLUS: IRON GRAY		
3	FIBER CEMENT WALL LAP SIDING FINISH: CEDAR MILLED, COLOUR: CEDAR		
4	FIBER CEMENT WALL PANELS - COLOUR: JAMES HARDIE COLORPLUS: ARCTIC WHITE		
5	VINYL WINDOWS - FRAME COLOUR: CHARCOAL		
6	VINYL FULLY GLAZED PATIO SLIDING DOOR - COLOUR: IRON GRAY		
7	VINYL GLAZED PATIO DOOR - COLOUR: IRON GRAY		
8	B UNIT ENTRANCE DOOR, PREFINISHED ALUMINUM, HIGH EFFICIENCY, DOUBLE GLAZED. MULLION AND DOOR COLOUR: IRON GRAY		
9	PAINTED STEEL OVERHEAD GARAGE DOOR		
10	RAILING ALUMINUM AND GLASS PANEL - BOTTOM FILL		
11	ROOF - ASPHALT SHINGLES		



1: 100 Typology 2 - 6 Unit Block - East Elevation



4 Typology 2 - 6 Unit Block - West Elevation 1:100

1645 West 5th Avenue Vancouver, BC V6J 1N5

(604) 872-2595Fax: (604) 872-2505 Email: office@AMArchitects.com

Project: 2102

Owner

1788 168th St.

1788 168th St.
1788 168th St.
Surrey, B.C. V3Z 9X3
Drawing:
6 BLOCK (TYPOLOGY 2)
ELEVATIONS

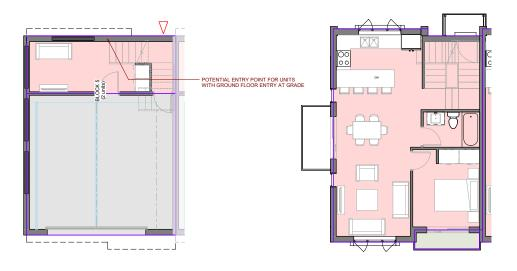
Project Status: Permitting

CODIMICOION	
Date (YYYY-MM-DD)	Description
2021-06-04 ISSUED FO	OR DP SUBMISSION
2021-12-10 RE-ISSUE	D FOR SUBMISSION
2022-06-10 RE-ISSUE	D FOR SUBMISSION
2022-07-18 RE-ISSUE	D FOR SUBMISSION
2022-05-28 RE-ISSUE	D FOR SUBMISSION

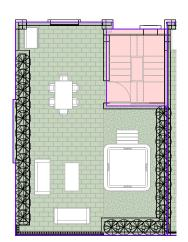
REVISION

Description

Scale: 1:100



2 UNIT A1 End - Level 2



4 UNIT A1 End - Roof

TYPICAL UNIT LAYOUT WITH TRADITIONAL EXTERIOR FACADE DESIGN

ANKENMAN MARCHAND

(604) 872-2595Fax: (604) 872-2505 Email: office@AMArchitects.com

1645 West 5th Avenue Vancouver, BC V6J 1N5

Project: 2102 Owner

1788 168th St. 1788 168th St. Surrey, B.C. V3Z 9X3 Drawing: UNIT A1 (END)

Project Status: Permitting

Date (************************************	Description
2021-06-04 ISSUED F	FOR DP SUBMISSION
021-12-10 RE-ISSU	ED FOR SUBMISSION
022-06-10 RE-ISSU	ED FOR SUBMISSION
2022-07-18 RE-ISSU	ED FOR SUBMISSION
2022-09-28 RE-ISSUED FOR SUBMISSION	
	BEVISION

Description

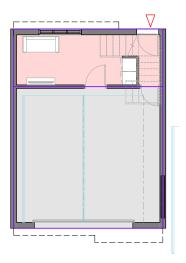


DWG. NO: A650

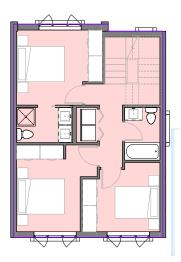


1 UNIT A1 End - Level 1

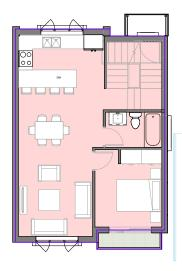
3 UNIT A1 End - Level 3



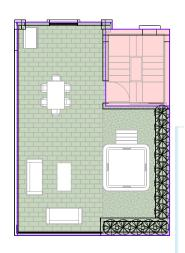
1 UNIT A2 - Level 1



3 UNIT A2 - Level 3



2 UNIT A2 - Level 2



TYPICAL UNIT LAYOUT WITH TRADITIONAL EXTERIOR FACADE DESIGN

Project: 2102

1645 West 5th Avenue Vancouver, BC V6J 1N5

(604) 872-2595Fax: (604) 872-2505 Email: office@AMArchitects.com

ANKENMAN MARCHAND

Owner
1788 168th St.
1788 168th St.
Surrey, B.C. V3Z 9X3
Drawing:
UNIT A2 (END)

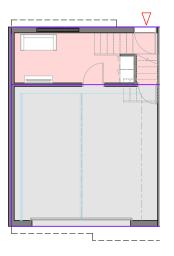
Project Status: Permitting

SUBMIS	OIS

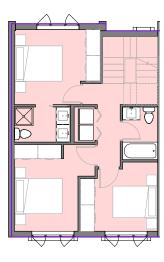
Date (mm-MM-DD)	Description	
2021-06-04 ISSUED	D FOR DP SUBMISSION	
2021-12-10 RE-ISS	SUED FOR SUBMISSION	
2022-06-10 RE-ISS	SUED FOR SUBMISSION	
2022-07-18 RE-ISS	SUED FOR SUBMISSION	

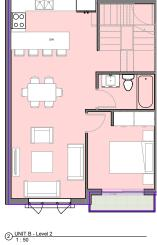
REVISION Description

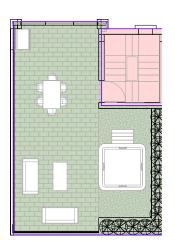












TYPICAL UNIT LAYOUT WITH TRADITIONAL EXTERIOR FACADE DESIGN

NKENMAN
MARCHAND

ARCHITECTS

ı	
ı	Project:
	2102
ı	Owner
ı	1788 168th St.

1645 West 5th Avenue Vancouver, BC V6J 1N5

1788 168th St. 1788 168th St. Surrey, B.C. V3Z 9X3 Drawing: UNIT B (MID) - Landing Entry

Project Status: Permitting

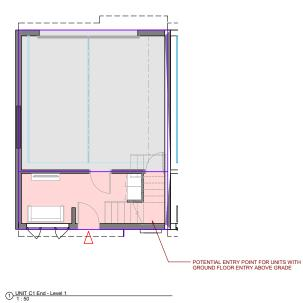
SUBMISSION	
B	

Date (mm-MM-DD)	Description	
2021-06-04 ISSUED	FOR DP SUBMISSION	
2021-12-10 RE-ISSU	UED FOR SUBMISSION	
2022-06-10 RE-ISSU	UED FOR SUBMISSION	
2022-07-18 RE-ISSU	UED FOR SUBMISSION	

0.	Date	Description

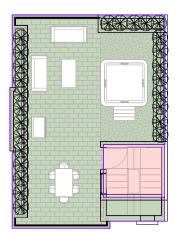
REVISION





2 UNIT C1 End - Level 2 1:50

3 UNIT C1 End - Level 3 1:50



4 UNIT C1 End - Roof 1:50

TYPICAL UNIT LAYOUT WITH MODERN **EXTERIOR FACADE DESIGN**

	ANKENMAN
	MARCHAND

ARCHITECTS

1645 West 5th Avenue Vancouver, BC V6J 1N5

(604) 872-2595Fax: (604) 872-2505 Email: office@AMArchitects.com

Project:
2102
Owner
1788 168th St.
1788 168th St. Surrey, B.C. V3Z 9X3 Drawing:
UNIT C1 (END)

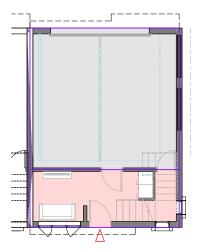
Project Status: Permitting

SUBMISSION		
Da	te m-oo)	Description
2021-06	04 ISSUED FO	IR DP SUBMISSION
2021-12-	10 RE-ISSUED	FOR SUBMISSION
2022-06-	10 RE-ISSUED	FOR SUBMISSION
2022-07-	18 RE-ISSUED	FOR SUBMISSION
		REVISION
	D-4-	D

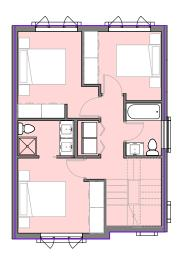
_





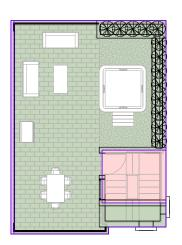








② UNIT C2 - Level 2 1:50



TYPICAL UNIT LAYOUT WITH MODERN **EXTERIOR FACADE DESIGN**

	ANKENMAN
	MARCHAND

ARCHITECTS

(604) 872-2595Fax: (604) 872-2505 Email: office@AMArchitects.com

1645 West 5th Avenue Vancouver, BC V6J 1N5

Project:
2102
Owner
4700 46046

1788 168th St. 1788 168th St. Surrey, B.C. V3Z 9X3 Drawing: UNIT C2 (END)

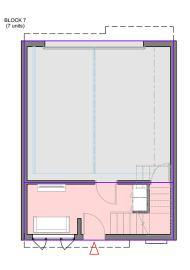
Project Status: Permitting

Date (************************************	Description	
2021-06-04 ISSUED	FOR DP SUBMISSION	
2021-12-10 RE-ISS	SUED FOR SUBMISSION	
2022-06-10 RE-ISS	SUED FOR SUBMISSION	
2022-07-18 RE-ISS	SUED FOR SUBMISSION	

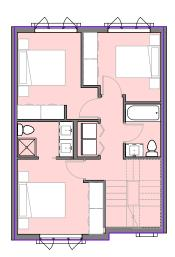
REVISION

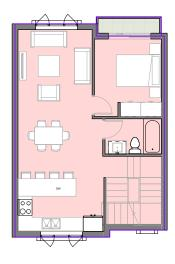
Date	Description



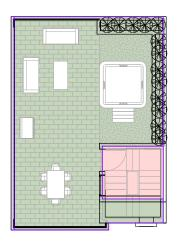


1 UNIT D - Level 1





② UNIT D - Level 2 1:50



TYPICAL UNIT LAYOUT WITH MODERN **EXTERIOR FACADE DESIGN**

'

Project: 2102

1645 West 5th Avenue Vancouver, BC V6J 1N5

(604) 872-2595Fax: (604) 872-2505 Email: office@AMArchitects.com

ANKENMAN MARCHAND

Owner

1788 168th St. 1788 168th St. 1788 168th St. Surrey, B.C. V3Z 9X3 Drawing: UNIT D (MID)

Project Status: Permitting

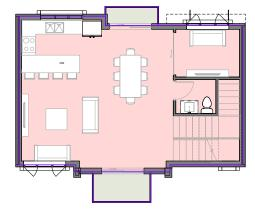
	SUBMISSION
Date (YYYY-MM-DD)	Description
2021-06-04 ISSUED	FOR DP SUBMISSION
2021-12-10 RE-ISS	SUED FOR SUBMISSION
2022-06-10 RE-ISS	SUED FOR SUBMISSION
2022-07-18 RE-ISS	SUED FOR SUBMISSION
	REVISION

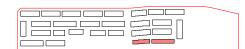
	Dobbinption

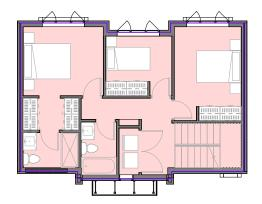


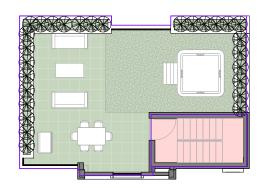
TYPICAL UNIT LAYOUT WITH TRADITIONAL EXTERIOR FACADE DESIGN











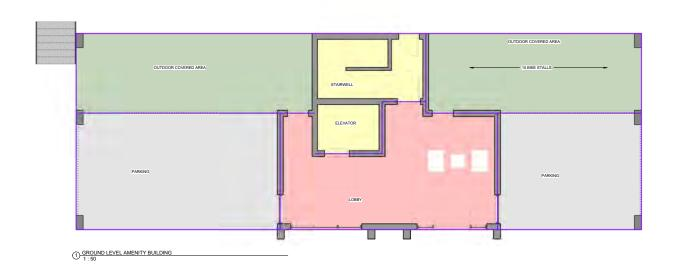
1645 West 5th Avenue Vancouver, BC V6J 1N5	ANKENMAI
Tel: (604) 877-2556Fax: (604) 872-2505 Emai: office@AMArchiects.com	N MARCHAND
Project:	
2102 Owner	
1788 168th St.	
1788 168th St. Surrey, B.C. V3Z 9X3	
Drawing: TYPICAL UNIT E	
Project Status: Permitting	
SUBMISSION	
Date Description	
_2022-9-28 RE-ISSUED FOR DP SUBMISSION	

REVISION

A660

Scale: As indicated

ARCHITECTS



ANKENMAN MARCHAND

ARCHITECTS

(604) 872-2595Fax: (604) 872-2505 Email: office@AMArchitects.com

1645 West 5th Avenue Vancouver, BC V6J 1N5

Project: 2102

2102
Owner
1788 168th St.
1788 168th St.
Surrey, B.C. V3Z 9X3
Drawing:
AMENITY PLANS

Project Status: Permitting

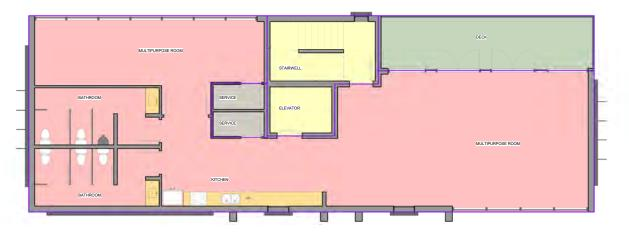
SUBMISSION

Date (************************************	Description
021-06-04 ISSU	ED FOR DP SUBMISSION_
2021-12-10 RE-I	SSUED FOR SUBMISSION
2022-06-10 RE-I	SSUED FOR SUBMISSION
2022-07-18 RE-I	SSUED FOR SUBMISSION
2022-05-28 RE-II	SSUED FOR SUBMISSION

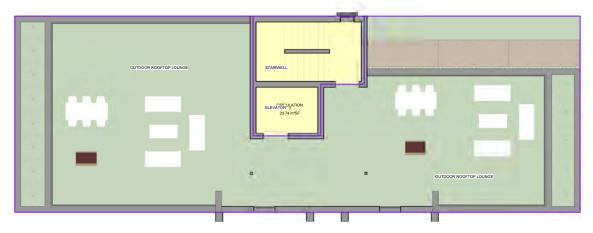
Date	Description

REVISION

Scale: 1:50



1 : 50 LEVEL 3 AMENITY BUILDING



2 ROOF PLAN AMENITY BUILDING 1:50

ANKENMAN MARCHAND

ARCHITECTS

1645 West 5th Avenue Vancouver, BC V6J 1N5

(604) 872-2595Fax: (604) 872-2505 Email: office@AMArchitects.com

Project: 2102

2102
Owner
1788 168th St.
1788 168th St.
Surrey, B.C. V3Z 9X3
Drawing:
AMENITY PLANS

Project Status: Permitting

SUBMISSION

Date (YYYY-MM-DD)	Description
2021-06-04 ISSUED	FOR DP SUBMISSION
2021-12-10 RE-ISS	UED FOR SUBMISSION
2022-06-10 RE-ISS	UED FOR SUBMISSION
2022-07-18 RE-ISS	UED FOR SUBMISSION
2022-05-28 RE-ISS	UED FOR SUBMISSION

R	FV	IS	O	N


Description

Scale: 1:50

ANKENMAN MARCHAND

DWG. NO: A810

Material Legend			
Key Value	Keynote Text		
1	FIBER CEMENT WALL PANELS, RECESSED SHADOW REVEAL ON 4" MAX GRID PATTERN, FINISH: SMOOTH, COLOUR: LIGHT GREY		
	FIBER CEMENT WALL PANELS, RECESSED SHADOW REVEAL ON 4" MAX GRID PATTERN, FINISH: SMOOTH, COLOUR: JAMES HARDIE COLORPLUS: IRON GRAY		
3	FIBER CEMENT WALL LAP SIDING FINISH: CEDAR MILLED, COLOUR: CEDAR		
4	FIBER CEMENT WALL PANELS - COLOUR: JAMES HARDIE COLORPLUS: ARCTIC WHITE		
5	VINYL WINDOWS - FRAME COLOUR: CHARCOAL		
6	VINYL FULLY GLAZED PATIO SLIDING DOOR - COLOUR: IRON GRAY		
7	VINYL GLAZED PATIO DOOR - COLOUR: IRON GRAY		
8	UNIT ENTRANCE DOOR, PREFINISHED ALUMINUM, HIGH EFFICIENCY, DOUBLE GLAZED. MULLION AND DOOR COLOUR: IRON GRAY		
9	PAINTED STEEL OVERHEAD GARAGE DOOR		
10	RAILING ALUMINUM AND GLASS PANEL - BOTTOM FILL		
11	ROOF - ASPHALT SHINGLES		





1 : 50 AMENITY BUILDING - Elevation East

2 AMENITY BUILDING - Elevation North
1:50

ANKENMAN MARCHAND

1645 West 5th Avenue Vancouver, BC V6J 1N5

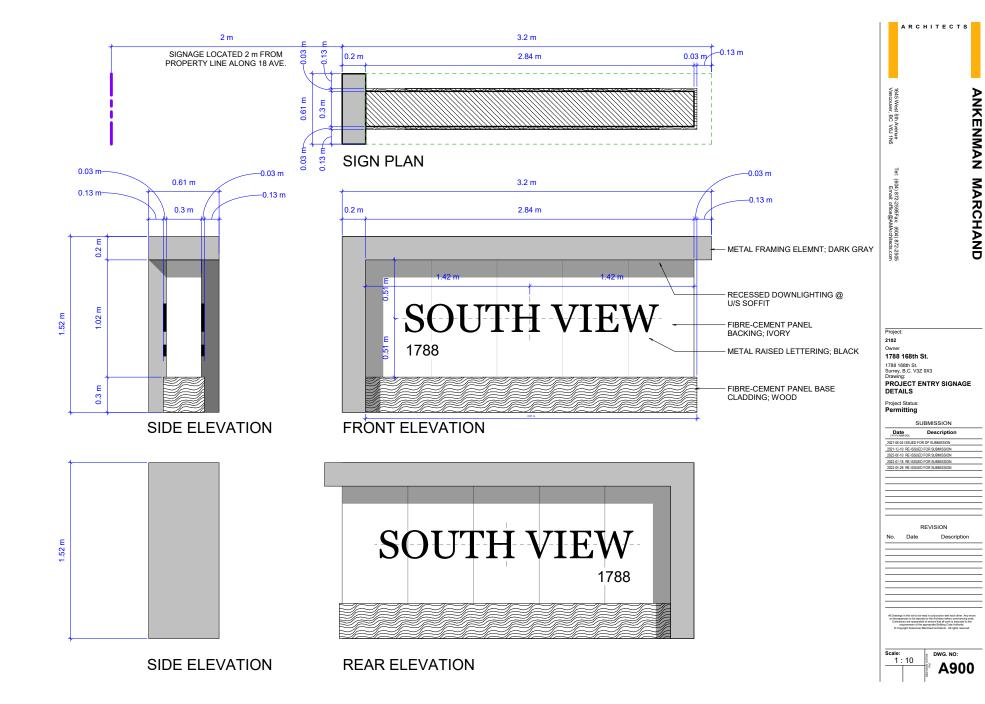
Scale: 1:50

DWG. NO: A815

2 AMENITY BUILDING - Elevation West 1:50



1 : 50 AMENITY BUILDING - Elevation South





VIEW DOWN EAST SITE'S EASTERN PEDESTRIAN ACCESS ROAD



VIEW DOWN MAIN SITE ENTRY OFF OF 18TH AVE



WEST SITE RIPARIAN ZONE AND SOUTHERN DRIVE AISLE

1645 West 5th Avenue Vancouver, BC V6J 1N5

(604) 872-2595Fax: (604) 872-2505 Email: office@AMArchitects.com

Project: 2102

Owner

1788 168th St. 1788 168th St. 1788 168th St. Surrey, B.C. V3Z 9X3 Drawing: RENDERINGS

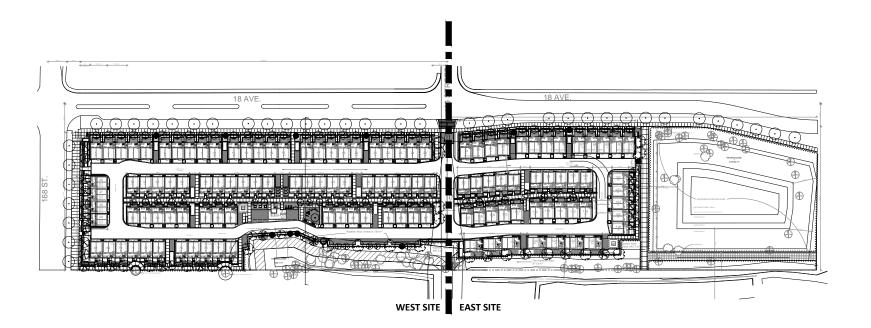
Project Status: Permitting

SUBMISSION

Date (************************************	Description
2021-06-04 ISSU	ED FOR DP SUBMISSION
2021-12-10 RE-I	SSUED FOR SUBMISSION
2022-06-10 RE-I	SSUED FOR SUBMISSION
2022-07-18 RE-I	SSUED FOR SUBMISSION
2022.05.28 DE.I	RUISSINGI S GUS DE ISS

REVISION

Scale: 1:5



Copyright reserved. This drawing and design is the property of PMG Landscape Architects and may not be reproduced or used for other projects without their permission.

LANDSCAPE ARCHITECTS Suite C100 - 4185 Still Creek Drive Burnaby, British Columbia, VSC 669 p. 604 294-0022

SEAL:

_			
_			_
_			_
_			
*	22 SFD 20	ADD SITE SIGNAGE	-
			CLG
7	22.5EP.28	NEW SITE PLAN/ISSUE FOR SUBMISSION	CLG
7 6		100000000000000000000000000000000000000	
÷	22.5EP.28	NEW SITE PLAN/ISSUE FOR SUBMISSION	CLG
6	22.5EP.2E 22.5EP.12	NEW SITE PLAN/ISSUE FOR SUBMISSION NEW SITE PLAN & UPDATE PER COMMENTS	CLG
6	22.5EP.28 22.5EP.12 22.5EP.06	NEW SITE PLAN/ISSUE FOR SUBMISSION NEW SITE PLAN & UPDATE PER COMMENTS UPDATE PER COMMENTS	MC MC
5 4	22.5EP.2E 22.5EP.12 22.5EP.06 22.AUG.02	NEW SITE PLAN/SSUE FOR SUBMISSION NEW SITE PLAN & UPDATE PER COMMENTS UPDATE PER COMMENTS NEW SITE PLAN & ISSUE FOR SUBMISSION	MC MC CLG
5 4 3	22.5EP.28 22.5EP.12 22.5EP.06 22.AUG.02 22.JUL.20 22.JUN.13	NEW SITE PLAN/SSUE FOR SUBMISSION NEW SITE PLAN & UPDATE PER COMMENTS UPDATE PER COMMENTS NEW SITE PLAN & ISSUE FOR SUBMISSION NEW SITE PLAN	MC MC CLG

CLIENT:

PROJECT:

TOWNHOUSE DEV.

1788 168TH STREET SURREY, BC

DRAWING TITLE:

LANDSCAPE KEY PLAN

 DATE:
 21.MAY.26
 DRAWING NUMBER:

 SCALE:
 1:600

 DRAWIN:
 RJ

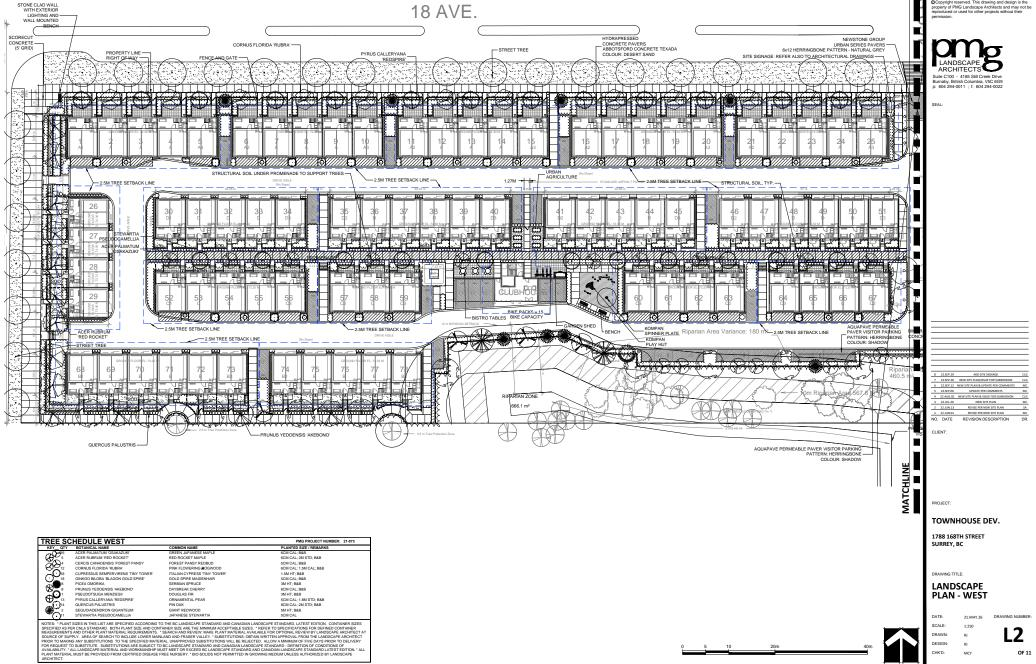
 DESIGN:
 RJ

 CHKD:
 MCY

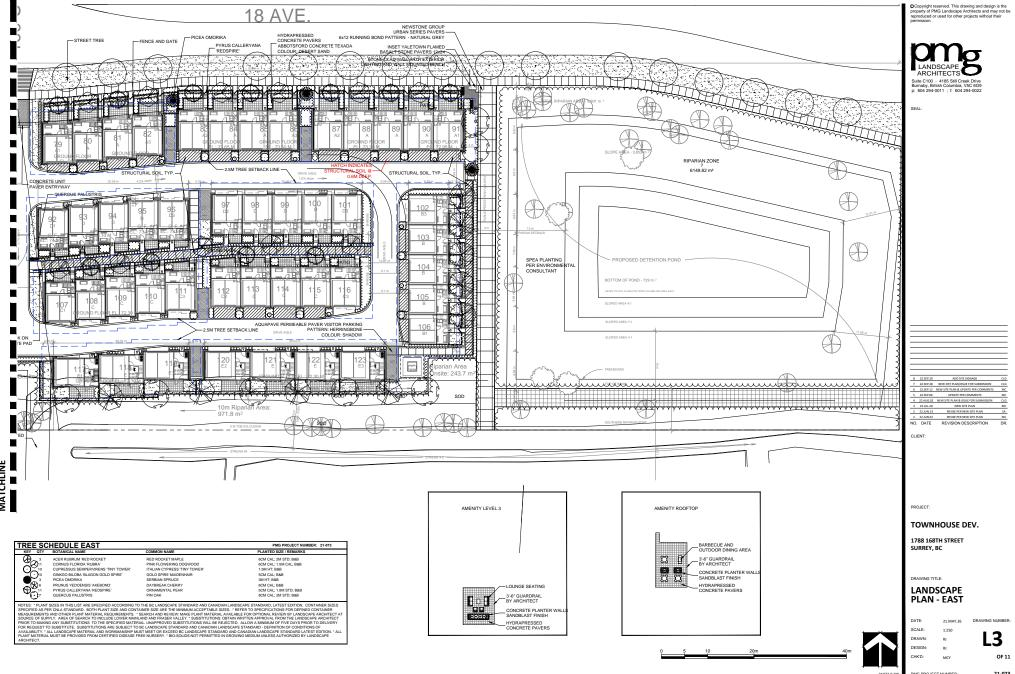
 OF 11

0 5 10 20m 40m

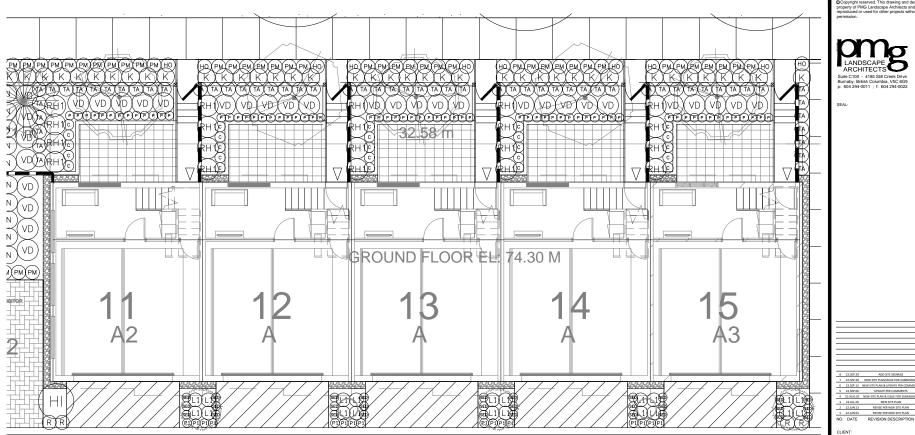
21073-9.ZIP PMG PROJECT NUMBER:



©Copyright reserved. This drawing and design is the property of PMG Landscape Architects and may not be reproduced or used for other projects without their



PMG PROJECT NUMBER



TYPICAL NORTH-SOUTH ASPECT PLANTING

PLAN	PLANT SCHEDULE WEST PMG PROJECT NUMBER: 21-07				
KEY	QTY	BOTANICAL NAME	COMMON NAME	PLANTED SIZE / REMARKS	
SHRUB					
(A)	3	AMELANCHIER ALNIFOLIA 'PEMBINA'	PEMBINA SERVICEBERRY	#3 POT; 60CM; 1.5M O.C.	
	124	BUXUS MICROPHYLLA 'WINTER GEM'	LITTLE-LEAF BOX	#3 POT; 40CM; 60CM O.C.	
ക	109	CORNUS SERICEA	REDTWIG DOGWOOD	#2 POT; 50CM; 1.2M O.C.	
(a)	27	EUONYMUS ALATA 'COMPACTUS'	COMPACT WINGED BURNING BUSH	#3 POT; 50CM; 1.2M O.C.	
⋒	46	HIBISCUS SYRIACUS 'OISEAU BLUE'	BLUE ROSE OF SHARON	#3 POT; 50CM; 1.5M O.C.	
≅	62	HYDRANGEA MACROPHYLLA 'MERRITT'S SUPREME'	MERRITT'S SUPREME MOPHEAD HYDRANGEA	#3 POT; 80CM; 90CM O.C.	
₩	68	HYDRANGEA MACROPHYLLA 'NIKKO BLUE'	BIGLEAF HYDRANGEA (BLUE)	#3 POT; 80CM	
ത	361		DWARF MOUNTAIN LAUREL	#3 POT; 50CM	
⋒	87	NANDINA DOMESTICA 'MOONBAY'	DWARF HEAVENLY BAMBOO	#3 POT; 50CM	
ത	217		PORTUGESE LAUREL	#3 POT; 60CM; 1M B&B	
(e)	36	RHODODENDRON 'ANAH KRUSCHKE'	RHODODENDRON; BLUE	#3 POT; 50CM	
Ĭ.	143	RHODODENDRON 'P.J.M.'	RHODODENDRON; LIGHT PURPLE; E. MAY	#3 POT; 50CM	
~	47	ROSA MEIDILAND 'FERDY'	MEIDILAND ROSE; CORAL PINK	#2 POT; 40CM; 90CM O.C.	
≅	162	SKIMMIA REEVESIANA	DWARF SKIMMIA	#2 POT; 25CM	
(e)	78	SPIRAEA DOUGLASII	DOUGLAS SPIREA	#2 POT; 40CM	
Ø,	135	SPIRAEA X BUMALDA 'GOLDFLAME'	GOLDFLAME SPIREA	#3 POT; 60CM	
(A)	556	TAXUS X MEDIA 'HICKSII'	HICK'S YEW	#3 POT; 80CM	
. (iii)	177		DAVID'S VIBURNUM	#2 POT; 30CM; 75CM O.C.	
300000000000000000000000000000000000000	3	VIBURNUM TINUS 'SPRING BOUQUET'	DWARF VIBURNUM	#3 POT; 50CM	
)					

PLANT SCHEDULE WEST PMG PROJECT NUMBER: 21-				
	QTY	BOTANICAL NAME	COMMON NAME	PLANTED SIZE / REMARKS
GRASS				
(0)	354	CAREX 'OSHIMENSIS EVERGOLD'	SILVER VARIEGATED SEDGE	#1 POT
₩.	156	HAKONECHLOA MACRA 'AUREOLA'	GOLD VARIEGATED JAPANESE FOREST GRASS	#1 POT; 60CM O.C.
₩.	10	MISCANTHUS SINENSIS 'ADAGIO'	ADAGIO MAIDEN GRASS	#1 POT; 75CM O.C.
ଞ	77	OPHIOPOGON PLANISCAPUS 'NIGRESCENS'	BLACK MONDO GRASS	#1 POT; 45CM O.C.
36660	370	PENNISETUM ALOPECUROIDES 'LITTLE BUNNY'	FOUNTAIN GRASS	#1 POT
PEREN	NIAL			
(A)	92	ASTILBE x ARENDSII 'ELIZABETH BLOOM'	FALSE SPIREA; MID PINK	15CM POT; 60CM O.C.
₩.	21	HELLEBORUS x HYBRIDUS	LENTEN ROSE	15CM POT; 60CM O.C.
30000	276	HOSTA PATRIOT	HOSTA; GREEN AND WHITE VARIEGATED	#1 POT; 1 EYE
8	82	IBERIS SEMPERVIRENS	EVERGREEN CANDYTUFT	#1 POT
₩.	151	RUDBECKIA FULGIDA VAR SULLIVANTII 'GOLDSTU	JRMRUDBECKIA; YELLOW	#1 POT; 60CM O.C.
GC				
@	81	LONICERA PILEATA	PRIVET HONEYSUCKLE	#2 POT; 25CM
9000	619	PACHYSANDRA TERMINALIS	JAPANESE SPURGE	#1 POT; 15CM
~	325	POLYSTICHUM MUNITUM	WESTERN SWORD FERN	#1 POT; 20CM; 75CM O.C.
8	113	VACCINIUM VITIS-IDAEA	LINGONBERRY	#1 POT: 30CM: 60CM O.C.

NOTES: * PLANT SIZES IN THIS LIST ARE SPECIFIED ACCORDING TO THE BC LANDSCAPE STANDARD AND CAMADAN LANDSCAPE STANDARD. LATEST EDITION. CONTAINER SIZES SPECIFIED A PEX CALL STANDARD. LATEST EDITION. CONTAINER SIZES SPECIFIED A PEX CALL STANDARD. LATEST EDITION. CONTAINER SIZES SPECIFIED A PEX CALL STANDARD. LATEST EDITION. CONTAINER SIZES SPECIFIED A PEX CALL STANDARD STANDARD FOR PEX CALL SPECIFICATIONS FOR EXPRESS CONTAINERS SIZES SPECIFICATIONS FOR EXPRESS TO SERVICE SPECIFICATIONS CONTAINERS SIZES SPECIFICATIONS FOR EXPRESS TO SERVICE SERVICE SERVICES SERV

Copyright reserved. This drawing and design is the property of PMG Landscape Architects and may not be reproduced or used for other projects without their

Suite C100 - 4185 Still Creek Drive Burnaby, British Columbia, V5C 6G9 p: 604 294-0011 ; f: 604 294-0022

ADD SITE SIGNAGE 7 22.5EP.28 NEW SITE PLAN/ISSUE FOR SUBMISSION CLG 4 22.AUG.02 NEW SITE PLAN & ISSUE FOR SUBMISSION 3 22.JUL.20 NEW SITE PLAN
2 22.JUN.13 REVISE PER NEW SITE PLAN 1 22.JUN.01 REVISE PER NEW SITE PLAN

CLIENT

PROJECT:

TOWNHOUSE DEV.

1788 168TH STREET SURREY, BC

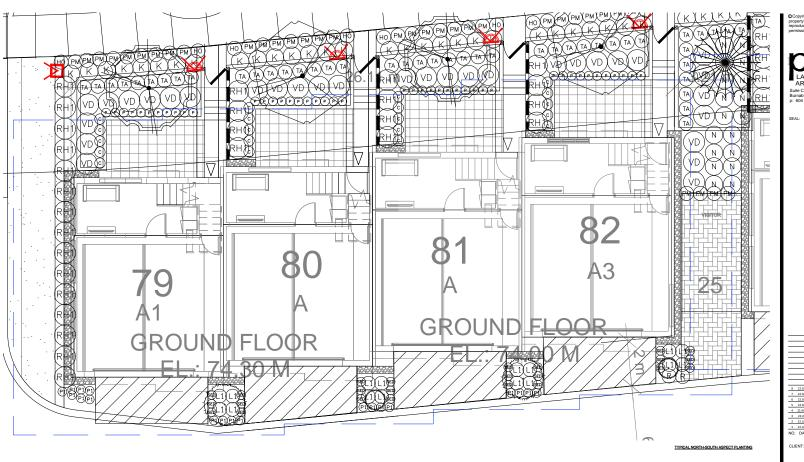
DRAWING TITLE:

PLANTING PLAN - WEST

> 21.MAY.26 L4 DESIGN: CHK'D: OF 11

> > 21-073

PMG PROJECT NUMBER:



PLANT SCHEDULE EAST				PMG PROJECT NUMBER: 21-073	
KEY	QTY	BOTANICAL NAME	COMMON NAME	PLANTED SIZE / REMARKS	
SHRUB					
(m)	24	HIBISCUS SYRIACUS 'OISEAU BLUE'	BLUE ROSE OF SHARON	#3 POT; 50CM; 1.5M O.C.	
×	44	HYDRANGEA MACROPHYLLA 'MERRITT'S SUPREME'	MERRITT'S SUPREME MOPHEAD HYDRANGEA	#3 POT; 80CM; 90CM O.C.	
8	23	HYDRANGEA MACROPHYLLA 'NIKKO BLUE'	BIGLEAF HYDRANGEA (BLUE)	#3 POT; 80CM	
8	201	KALMIA LATIFOLIA 'ELF'	DWARF MOUNTAIN LAUREL	#3 POT; 50CM	
8	66	NANDINA DOMESTICA MOONBAY	DWARF HEAVENLY BAMBOO	#3 POT; 50CM	
ଞ	184	PRUNUS LUSITANICA	PORTUGESE LAUREL	#3 POT; 60CM; 1M B&B	
ĕ	35	RHODODENDRON 'ANAH KRUSCHKE'	RHODODENDRON; BLUE	#3 POT; 50CM	
×	86	RHODODENDRON 'P.J.M.'	RHODODENDRON; LIGHT PURPLE; E. MAY	#3 POT; 50CM	
8	46	ROSA MEIDILAND 'FERDY'	MEIDILAND ROSE; CORAL PINK	#2 POT; 40CM; 90CM O.C.	
ಷ	6	SKIMMIA REEVESIANA	DWARF SKIMMIA	#2 POT; 25CM	
8	9	SPIRAEA DOUGLASII	DOUGLAS SPIREA	#2 POT; 40CM	
96 086 00000000	215	TAXUS X MEDIA 'HICKSII'	HICK'S YEW	#3 POT; 80CM	
ಹ	94	VIBURNUM DAVIDII	DAVID'S VIBURNUM	#2 POT; 30CM; 75CM O.C.	

KEY	QTY	BOTANICAL NAME	COMMON NAME	PLANTED SIZE / REMARKS
		BUTANICAL NAME	COMMON NAME	PLANTED SIZE / REMARKS
GRASS				
ര	127	CAREX 'OSHIMENSIS EVERGOLD'	SILVER VARIEGATED SEDGE	#1 POT
∞	231	HAKONECHLOA MACRA 'AUREOLA'	GOLD VARIEGATED JAPANESE FOREST GRASS	#1 POT; 60CM O.C.
3666	26	MISCANTHUS SINENSIS 'ADAGIO'	ADAGIO MAIDEN GRASS	#1 POT; 75CM O.C.
8	68	OPHIOPOGON PLANISCAPUS 'NIGRESCENS'	BLACK MONDO GRASS	#1 POT; 45CM O.C.
8	107	PENNISETUM ALOPECUROIDES 'LITTLE BUNNY'	FOUNTAIN GRASS	#1 POT
PEREN	NIAL			
•	81	ASTILBE x ARENDSII 'ELIZABETH BLOOM'	FALSE SPIREA; MID PINK	15CM POT; 60CM O.C.
(S)	124	HOSTA 'PATRIOT'	HOSTA; GREEN AND WHITE VARIEGATED	#1 POT; 1 EYE
8	21	RUDBECKIA FULGIDA VAR SULLIVANTII 'GOLDSTU	JRMRUDBECKIA: YELLOW	#1 POT: 60CM O.C.
GC				
•	275	PACHYSANDRA TERMINALIS	JAPANESE SPURGE	#1 POT; 15CM
8	130	POLYSTICHUM MUNITUM	WESTERN SWORD FERN	#1 POT; 20CM; 75CM O.C.
×	111	VACCINIUM VITIS-IDAEA	LINGONBERRY	#1 POT: 30CM: 60CM O.C.

NOTES: "PLANT SIZES IN THIS LIST ARE SPECIFED ACCORDING TO THE BCLUNDICAPE STANDARD AND CAMADIM LANGEDER'S STANDARD AND STATE EDITION. CONTINUES SIZES AND STANDARD AND CAMADIM LANGEDER'S STANDARD AND STATE STANDARD AND STANDAR

Copyright reserved. This drawing and design is the property of PMG Landscape Architects and may not be reproduced or used for other projects without their

Suite C100 - 4185 Still Creek Drive Burnaby, British Columbia, V5C 6G9 p: 604 294-0011 ; f: 604 294-0022

=			
_			
_			
_			_
_			_
_			-
_			_
_			
8	22.5EP.29	ADD SITE SIGNAGE	CL
7	22.589.28	NEW SITE PLAN/ISSUE FOR SUBMISSION	CL
6	22.559.12	NEW SITE PLAN & UPDATE PER COMMENTS	M
5	22.559.06	UPDATE PER COMMENTS	M
4	22.AUG.02	NEW SITE PLAN & ISSUE FOR SUBMISSION	CL
3	22.JUL.20	NEW SITE PLAN	M
2	22.JUN.13	REVISE PER NEW SITE PLAN	Si
1	22.JUN.01	REVISE PER NEW SITE PLAN	М
NO.	DATE	REVISION DESCRIPTION	Di

PROJECT:

TOWNHOUSE DEV.

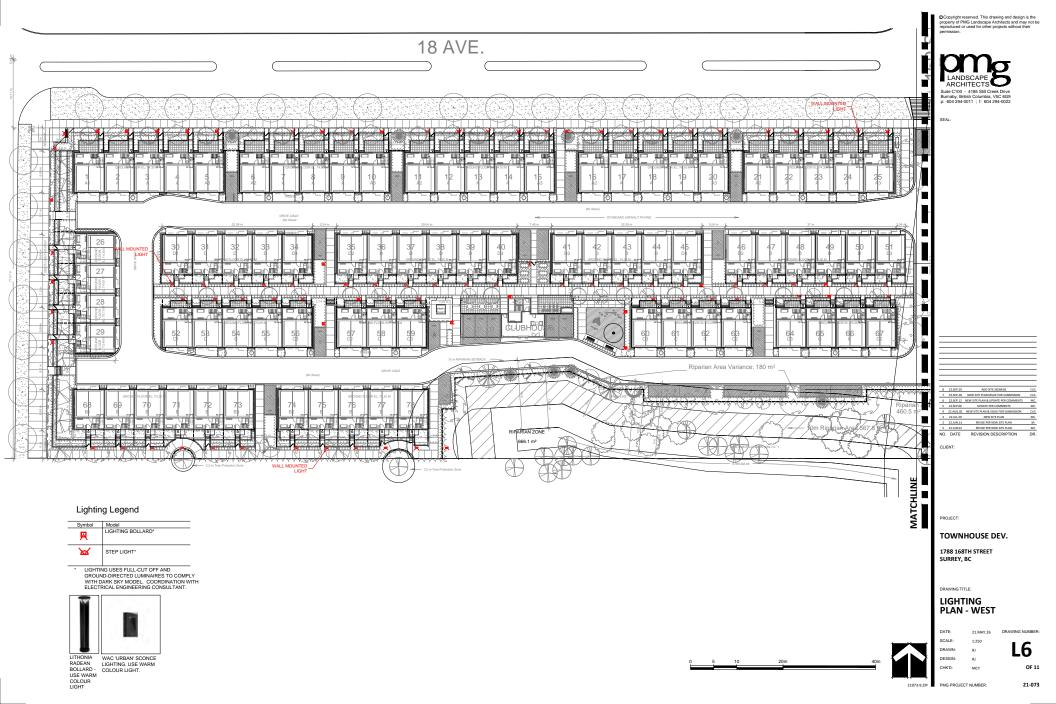
1788 168TH STREET SURREY, BC

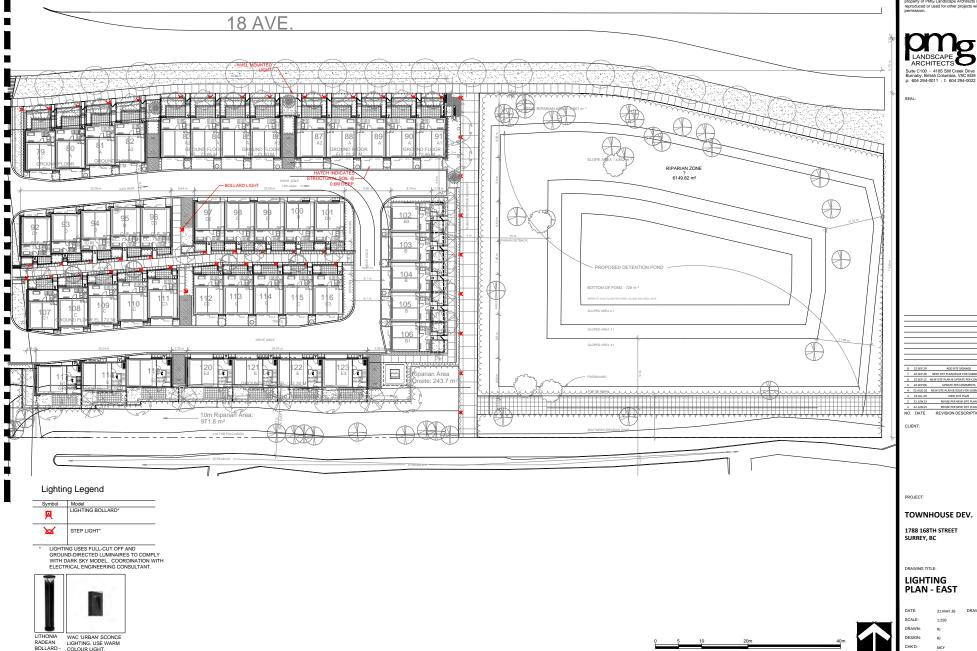
DRAWING TITLE:

PLANTING PLAN - EAST

ATE:	21.MAY.26	DRAWING NUMBE
CALE:	1:50	
RAWN:	RJ	Lb
ESIGN:	RJ	
HK'D:	MCY	OF 1

21073-9.ZIP PMG PROJECT NUMBER:



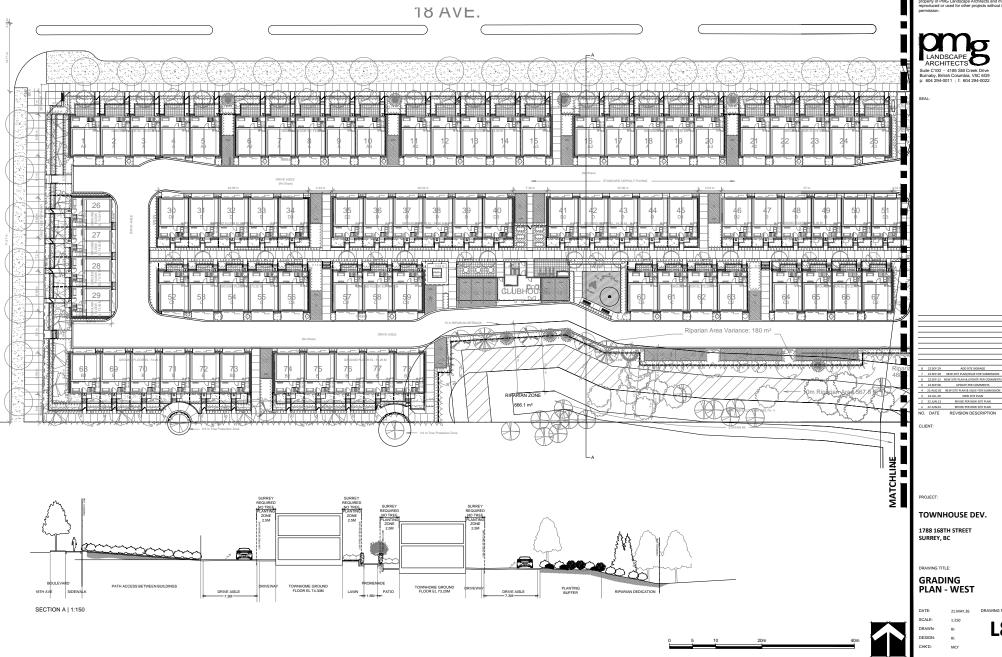


USE WARM COLOUR

Copyright reserved. This drawing and design is the property of PMG Landscape Architects and may not be reproduced or used for other projects without their

7 22.5EP.28 NEW SITE PLAN/ISSUE FOR SUBMISSION 4 22.AUG.02 NEW SITE PLAN & ISSUE FOR SUBN 3 22.JUL.20 NEW SITE PLAN
2 22.JUN.13 REVISE PER NEW SITE PLAN 1 22.JUN.01 REVISE PER NEW SITE PLAN
NO. DATE REVISION DESCRIPTION

ATE:	21.MAY.26	DRAWING NUMBER
CALE:	1:250	
RAWN:	RJ	17
ESIGN:	RJ	L
HKD:	MCY	OF 1



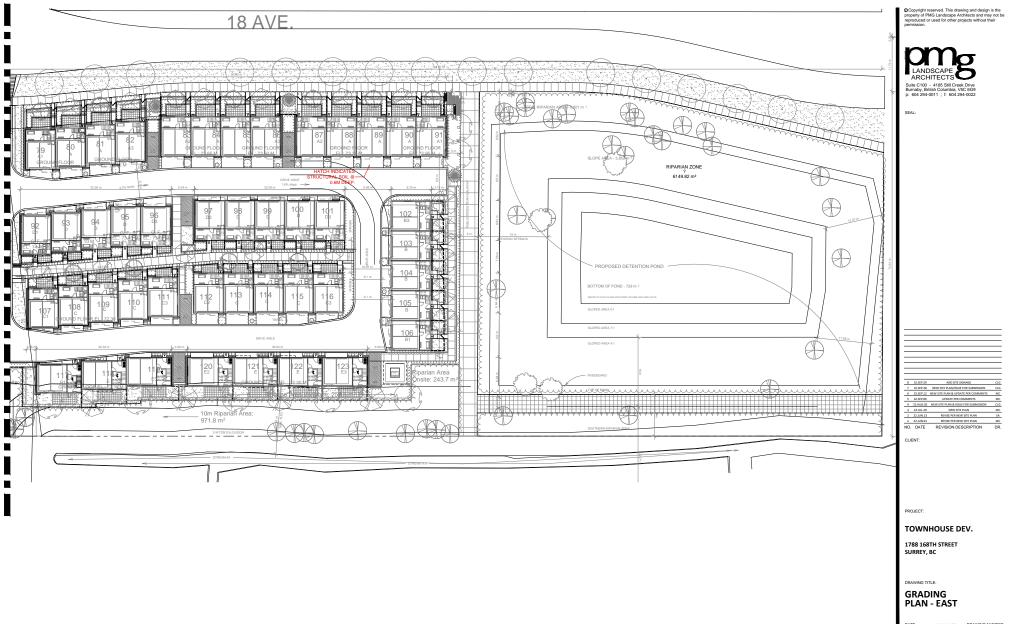
©Copyright reserved. This drawing and design is the property of PMG Landscape Architects and may not be reproduced or used for other projects without their

 7
 22.5EP.28
 NEW SITE PLAN/ISSUE FOR SUBMISSION
 CLG

 6
 22.5EP.12
 NEW SITE PLAN & UPDATE PER COMMENTS
 MC

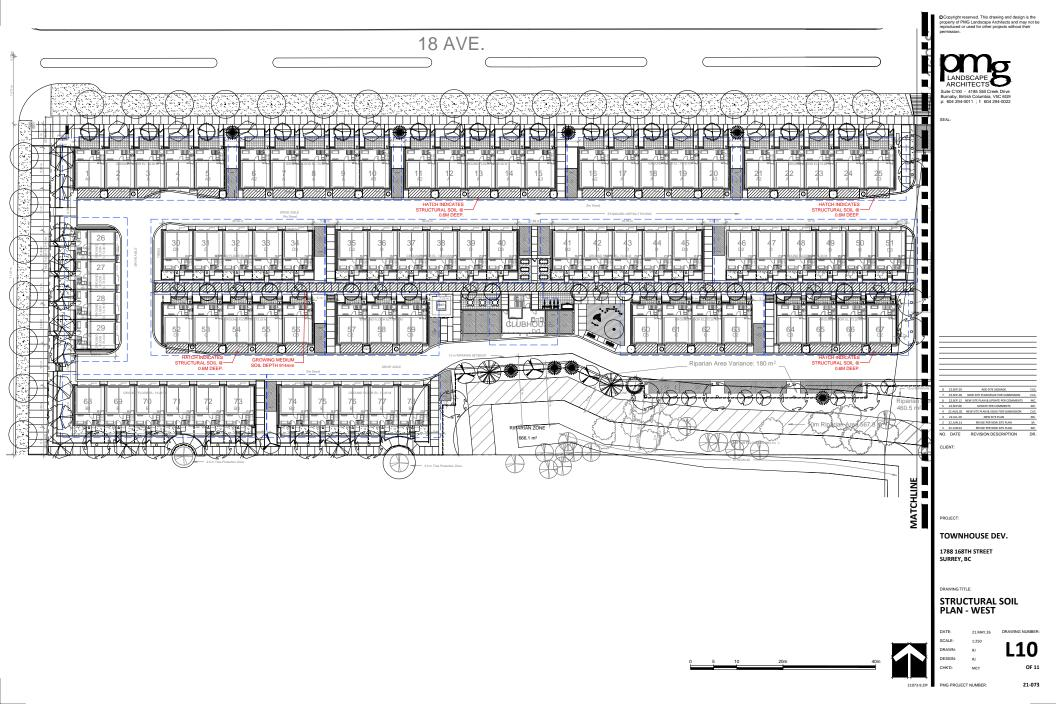
L8 OF 11

21073-9.ZIP PMG PROJECT NUMBER:



CHKD: OF 11

21073-9.ZIP PMG PROJECT NUMBER:



18 AVE PMT Riparian Area Onsite: 243.7 r 971.8 m² CLIENT: MATCHLINE PROJECT: DESIGN:

©Copyright reserved. This drawing and design is the property of PMG Landscape Architects and may not be reproduced or used for other projects without their

Suite C100 - 4185 Still Creek Drive Burnaby, British Columbia, V5C 6G9 p: 604 294-0011 ; f: 604 294-0022

8 22.5EP.29 ADD SITE SIGNAGE
 7
 22.SEP.28
 NEW SITE PLAN/ISSUE FOR SUBMISSION
 CLG

 6
 22.SEP.12
 NEW SITE PLAN & UPDATE PER COMMENTS
 MC
 4 22.AUG.02 NEW SITE PLAN & ISSUE FOR SUBMIT 3 22.JUL.20 NEW SITE PLAN
2 22.JUN.13 REVISE PER NEW SITE PLAN 1 22.JUN.01 REVISE PER NEW SITE PLAN
NO. DATE REVISION DESCRIPTION

TOWNHOUSE DEV.

1788 168TH STREET SURREY, BC

DRAWING TITLE:

STRUCTURAL SOIL PLAN - EAST

21.MAY.26 OF 11 CHK'D:

21073-9.ZIP PMG PROJECT NUMBER:



INTER-OFFICE MEMO

TO: Manager, Area Planning & Development

- South Surrey Division

Planning and Development Department

FROM: Development Services Manager, Engineering Department

DATE: September 10, 2022 PROJECT FILE: 7821-0174-00

RE: Engineering Requirements

Location: 1788 168 Street

NCP AMENDMENT/ DEVELOPMENT VARIANCE PERMIT

Provide detailed drainage servicing strategy in support of NCP Amendment to relocate Pond A on the subject site. Dedicate and construct Pond A and associated drainage infrastructure.

REZONE/SUBDIVISION

Subject to construction by others of the Sanitary Syphon Works, including Fergus Pump Station Upgrading works, as well as construction of the Feeder Mains on 24 Ave and 172 St to service the high water pressure system, the following Works are required as a condition of this Rezone and Subdivision:

Property and Right-of-Way Requirements

- Dedicate 6.942 m on 168 Street, including 5 m x 5 m corner cut at 168 Street/18 Avenue.
- Dedicate varying width for 18 Avenue as required in Darts Hill NCP.
- Register 0.5 m SRW along 168 Street and 18 Avenue.

Works and Services

- Construct 168 Street with 4.0 m Multi-Use Pathway, and south side of 18 Avenue.
- Construct storm sewers to service the development and to drain the fronting roads.
- Provide on-lot source controls and infiltration facilities to meet the NCP requirements.
- Provide onsite and offsite LID measures based on proposed land use as per NCP.
- Construct 300mm watermain along 18 Avenue, and water service connection.
- Provide sanitary flow analysis and resolve any downstream pipe capacity constraints.
- Construct sanitary sewer on 18 Avenue.
- Pay the following charges:
 - Sanitary Latecomers charges relative to project: 5815-0084-00-1 and 5816-0312-00-1
 - LAS charges, if required.
 - Drainage Latecomers charges relative to project: 5915-0084-00-1
 - DCC Frontender Agreement (drainage/water/sanitary);
 - Development Works Agreement (drainage/water/sanitary);
 - 100% cash payment of Drainage/Water/Sanitary DCC.

A Servicing Agreement is required prior to Rezone/Subdivision.

Jeff Pang, P.Eng.

Development Services Manager

ΙΚı

NOTE: Detailed Land Development Engineering Review available on file



August 24, 2022

Planning

THE IMPACT ON SCHOOLS

APPLICATION #: 21 0174 00

SUMMARY

The proposed 127 townhouse units are estimated to have the following impact on the following schools:

Projected enrolment at Surrey School District for this development:

Elementary Students:	33
Secondary Students:	14

September 2021 Enrolment/School Capacity

Edgewood Elementary	
Enrolment (K/1-7):	95 K + 511
Operating Capacity (K/1-7)	95 K + 512
Grandview Heights Secondary	
Enrolment (8-12):	1143
Capacity (8-12):	1500

Projected population of school-age children for this development:	60

Population: The projected population of children aged 0-19 Impacted by the development. **Enrolment:** The number of students projected to attend the Surrey School District ONLY.

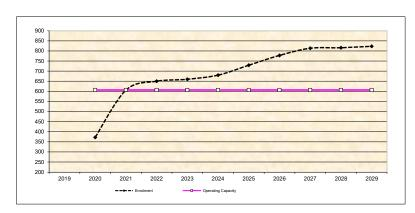
School Enrolment Projections and Planning Update:

The following tables illustrate the enrolment projections (with current/approved ministry capacity) for the elementary and secondary schools serving the proposed development.

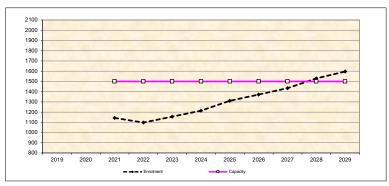
The new Edgewood Elementary opened January 2021. As part of the District's boundary change process, the District consulted with the school community in the fall 2019 to determine the required boundary changes within this Grandview Heights community. As of September 2021, the school reached 100% capacity. The new Ta'talu Elementary, located below 20th Avenue, is targeted to open fall of 2024. Until then, the district will rely on portables to make up the seat shortfall.

To relieve the pressure at Earl Marriot, a new 1500 capacity high school, Grandview Heights Secondary, located on 26th Ave next to the existing Pacific Heights Elementary opened September 2021. Edgewood catchment feeds two Secondary schools: Grandview Heights and Earl Marriot.

Edgewood Elementary



Grandview Heights Secondary



^{*} Nominal Capacity is estimated by multiplying the number of enrolling spaces by 25 students.

Maximum operating capacity is estimated by multipying the number of enrolling spaces by 27 students.

MIKE FADUM AND ASSOCIATES LTD. VEGETATION CONSULTANTS

Tree Preservation Summary

Surrey Project No: 21-0174-00

Address: 1788 168 Street, Surrey, BC Registered Arborist: Tim Vandenberg

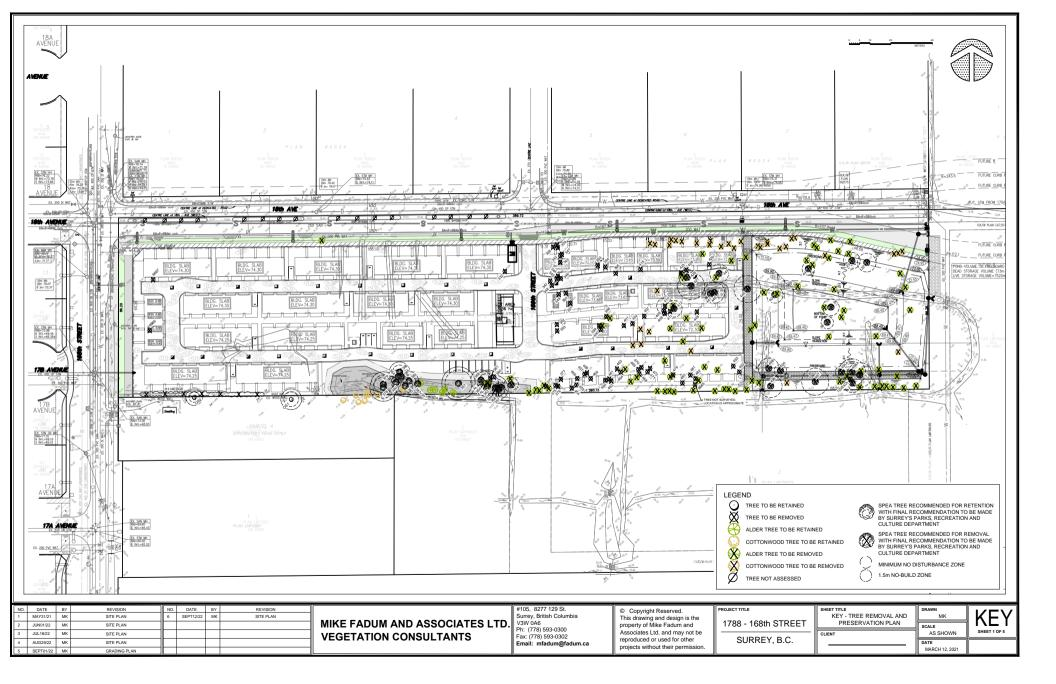
On-Site Trees	Number of Trees
Protected Trees Identified	
(on-site and shared trees, including trees within boulevards and proposed streets	118
and lanes, but excluding trees in proposed open space or riparian areas)	
Protected Trees to be Removed	118
Protected Trees to be Retained	0
(excluding trees within proposed open space or riparian areas)	U
- Alder & Cottonwood Trees Requiring 1 to 1 Replacement Ratio 54 X one (1) = 54 - All other Trees Requiring 2 to 1 Replacement Ratio 64 X two (2) = 128	182
Replacement Trees Proposed	TBD
Replacement Trees in Deficit	TBD
Protected Trees to be Retained in Proposed [Open Space / Riparian Areas]	29

Off-Site Trees	Number of Trees
Protected Off-Site Trees to be Removed	0
Total Replacement Trees Required: - Alder & Cottonwood Trees Requiring 1 to 1 Replacement Ratio 0 X one (1) = 0 - All other Trees Requiring 2 to 1 Replacement Ratio 0 X two (2) = 0	0
Replacement Trees Proposed	NA
Replacement Trees in Deficit	NA

Summary report and pla	n prepared and submitted by:	Mike Fadum and Associates Ltd.
Signature of Arborist:	Wendy	Date: September 12, 2022







Darts Hill NCP | Plan Summary

Land Use Strategy

This land use plan shows where and how land uses fit together to create a coordinated and complete neighbourhood. Land use policies reflect the vision and principles of the Plan and set out how Darts Hill will grow. It promotes a balanced approach to growth and defines an appropriate scale of built form and intensity of uses.

Mixed-Use

Mixed use and commercial areas support a healthy and vibrant retail and office environment, while supporting residential uses. Mixed uses are centred on an urban village located at 171 Street and 20 Avenue, supported by future bus service along 20 Avenue and the longer term development of the neighbourhood north of 20 Avenue.

Residential

New residential development will provide a variety of housing types to support families, working professionals, and seniors. The highest densities of housing will be located around the urban village and adjacent to main roads. This will attract new residents to support local business and provide housing within closer proximity to transit.

Parks and Natural Areas

New neighbourhood parks are provided within walking distance of all future residents. A biodiversity corridor extends along the southern portion of the Plan Area connecting, and Darts Hill Garden Park is expanded.

LEGEND

Low Rise Mixed-Use

Community Commercial

Neighbourhood Commercial

Low Rise Residential

High Density Townhouse

Live/Work Townhouse

Medium Density Townhouse

Semi-Detached Townhouse

Detached Residential

Biodiversity Corridor

Riparian Area

Parks and Open Space

Institutional

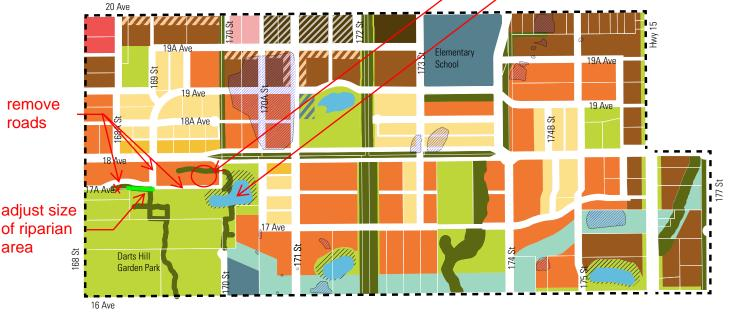
Waterbody

Detention Pond

Potential Wetland

add Detention Pond

delete Detention Pond and replace with Parks and Open Space



CITY OF SURREY

roads

area

CITY OF SURREY

(the "City")

DEVELOPMENT VARIANCE PERMIT

NO.: 7921-0174-00 Issued To: Address of Owner: This development variance permit is issued subject to compliance by the Owner with all 1. statutes, by-laws, orders, regulations or agreements, except as specifically varied by this development variance permit. This development variance permit applies to that real property including land with or 2. without improvements located within the City of Surrey, with the legal description and civic address as follows: Parcel Identifier: 011-234-385 Lot 1 Section 18 Township 7 New Westminster District Plan 7509 1788 168 St (the "Land") As the legal description of the Land is to change, the City Clerk is directed to insert (a) 3. the new legal description for the Land once title(s) has/have been issued, as follows: Parcel Identifier: If the civic address(es) change(s), the City Clerk is directed to insert the new civic (b) address(es) for the Land, as follows:

- 4. Surrey Zoning By-law, 1993, No. 12000, as amended is varied as follows:
 - (a) In Subsection F. Yard and Setbacks, of Part 22 Multiple Residential 30 Zone, the minimum rear yard setback (east), and side yard (south) are reduced from 6.0

metres to 3 metres to the principal building face, for units No. 78, 91, 117, 118, 119, 120, 121, 121 and 123;

- (b) In Subsection F. Yard and Setbacks, of Part 22 Multiple Residential 30 Zone, the minimum rear yard setback (east) is reduced from 6 metres to 1.0 metre for parking space No. 10;
- (c) In Subsection G. Height of Buildings, of Part 22 Multiple Residential 30 Zone, the maximum building height of the Indoor Amenity Space Building is increased from 11 metres to 11.3 metres; and
- (d) In Subsection B1. Streamside Setbacks Areas, of Part 7A Streamside Protection, the minimum setback from the top of bank of a Class B Channelized Stream is varied from 15 metres to 10 metres at the narrowest point.
- 5. This development variance permit applies to only the <u>portion of the</u> shown on Schedule A which is attached hereto and forms part of this development variance permit. This development variance permit does not apply to additions to, or replacement of, any of the existing buildings shown on attached Schedule A, which is attached hereto and forms part of this development variance permit.
- 6. The Land shall be developed strictly in accordance with the terms and conditions and provisions of this development variance permit.
- 7. This development variance permit shall lapse if the Owner does not substantially start any construction with respect to which this development variance permit is issued, within two (2) years after the date this development variance permit is issued.
- 8. The terms of this development variance permit or any amendment to it, are binding on all persons who acquire an interest in the Land.
- 9. This development variance permit is not a building permit.

AUTHORIZING RESOLUTION PASSED BY THE COUNCIL, THE DAY OF , 20 . ISSUED THIS DAY OF , 20 .

Mayoı	– Do	ug Mc	Callum	1	
,		U			

SCHEDULE A.

D:t001 REVIT LOCAL FILES/2102 10 MAIN R20 SD 1788 168 SI.Surrev danieldTGBM4.rvt

ate: 2022-09-29 12:45:25 F

