

City of Surrey PLANNING & DEVELOPMENT REPORT Application No.: 7921-0333-00

Planning Report Date: March 6th, 2023

PROPOSAL:

- LAP Amendment from One Acre to Half Acre Gross Density
- **Rezoning** from RA to RH
- Development Variance Permit

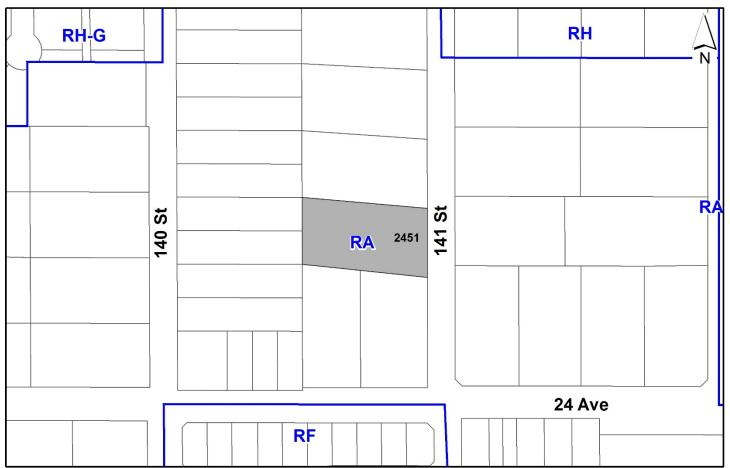
to allow subdivision into two single-family residential lots.

LOCATION: 2451 - 141 Street

ZONING: RA

OCP DESIGNATION: Suburban Density Exception Area

LAP DESIGNATION: One Acre



RECOMMENDATION SUMMARY

- By-law Introduction and set date for Public Hearing for Rezoning.
- Approval for Development Variance Permit to proceed to Public Notification.

DEVIATION FROM PLANS, POLICIES OR REGULATIONS

- The applicant proposes an amendment to the Central Semiahmoo Peninsula Local Area Plan (LAP) from "One Acre" to "Half-Acre Gross Density".
- The applicant proposes to reduce the minimum lot width requirements of the "Half-Acre Residential Zone (RH)".

RATIONALE OF RECOMMENDATION

- The proposed subdivision from one to two single-family residential lots complies with the Suburban Density Exception Area (max 2 upa) designation in the Official Community Plan (OCP) and would result in a density of 1.8 units per acre.
- The proposal complies with the General Urban designation in the Metro Vancouver Regional Growth Strategy (RGS).
- The proposed density and building form are appropriate for this part of the Central Semiahmoo Peninsula Local Area Plan (LAP) area.
- The proposed subdivision aligns with the established development pattern abutting the property on the east side of 140 Street and mirrors the subdivision abutting the property on the north side, which received final approval on July 25th, 2022. The proposed lot sizes will be larger than some other lots in the immediate area, including the nearest lots on 24 Avenue and 25A Avenue.
- The proposed lot width variance from 30 metres to 25.1 metres will result in wider lots than the directly adjacent and established lot pattern along 140 Street.

RECOMMENDATION

The Planning & Development Department recommends that:

- 1. A By-law be introduced to rezone the subject site from "One-Acre Residential Zone (RA)" to "Half-Acre Residential Zone (RH)" and a date be set for Public Hearing.
- 2. Council approve Development Variance Permit No. 7921-0333-00 (Appendix VI) varying the following, to proceed to Public Notification:
 - (a) to reduce the minimum lot width of the RH Zone from 30 metres to 25.1 metres for proposed Lots 1 and 2.
- 3. Council instruct staff to resolve the following issues prior to final adoption:
 - (a) ensure that all engineering requirements and issues including restrictive covenants, dedications, and rights-of-way where necessary, are addressed to the satisfaction of the General Manager, Engineering;
 - (b) submission of a subdivision layout to the satisfaction of the Approving Officer;
 - (c) submission of a finalized tree survey and a statement regarding tree preservation to the satisfaction of the City Landscape Architect;
 - (d) the applicant adequately address the City's needs with respect to the City's Affordable Housing Strategy, to the satisfaction of the General manager, Planning & Development Department; and
 - (e) that the classification of the watercourse located along the 141 Street frontage be confirmed to the satisfaction of the General Manager, Planning & Development Department.
- 4. Council pass a resolution to amend the Central Semiahmoo Peninsula Local Area Plan to redesignate the land from "One Acre" to "Half-Acre Gross Density" when the project is considered for final adoption.

SITE CONTEXT & BACKGROUND

Direction	Existing Use	LAP Designation	Existing Zone
Subject Site	Suburban Residential	One Acre	RA
North:	Suburban Residential	Half Acre Gross Residential	RH

Direction	Existing Use	LAP Designation	Existing Zone
East (Across: 141 Street)	Suburban Residential	One Acre	RA
South:	Suburban Residential	One Acre	RA
West:	Suburban Residential	Half Acre Gross Residential	RA

Context & Background

- The subject site, located at 2451 141 Street, is approximately 4,516 square metres in area.
- The subject site is designated "Suburban" in the Official Community Plan (OCP) and is located within the "Suburban Density Exception Area" (max. 2 upa).
- The property is zoned "One-Acre Residential (RA) Zone".
- The subject site is designated "One-Acre" in the Central Semiahmoo Peninsula Local Area Plan (LAP). Most of the southeast portion of this LAP falls under the "Half-Acre Gross Density" designation except the subject property and 14 other lots.
- The property's frontage is on 141 Street and is located within a block of properties with lots facing 140 Street to the west and 141 Street to the east. Although the properties facing 140 Street fall under the RA Zone, they are designated as "Half-Acre Gross Density" under the LAP and were developed as half-acre sized lots.
- Multiple development applications have proposed to continue this half-acre development pattern for lots on the east side of this block facing 141 Street. The subject property abuts an application to the north (Application No. 7917-0419-00) which received Final Adoption at the Regular Council Land Use Meeting on July 25th, 2022.
- Other applications on this block facing 141 Street that propose rezoning to RH and an LAP amendment to "Half-Acre Gross Density" to permit subdivision have received Final Adoption include: Application Nos. 7919-0107-00 and 7916-0329-00.
- An unnamed watercourse fronts the property on the west side of 141 Street. This feature is not marked in the City's mapping system and appears to be a segment of a Class C (green-coded) watercourse which was classified as such to the north. Other branches of this watercourse were infilled under Application Nos. 7916-0329 and 7919-0107.
- A Qualified Environmental Professional (QEP) was required to determine the current classification of the watercourse and whether the feature would fall under the jurisdiction of a stream under the Water Sustainability Act (WSA).
- The applicant's QEP advised that the existing adjacent ditch is not a stream under WSA jurisdiction. A WSA stream determination letter was submitted to the Ministry of Forests but

has not been approved at this time pending submittal of further information. Confirmation of the watercourse classification would be required as a condition of approval for development of the site.

DEVELOPMENT PROPOSAL

Planning Considerations

- The applicant is proposing an Amendment to the Central Semiahmoo Peninsula Local Area Plan (LAP) to redesignate the subject site from "One-Acre" to "Half-Acre Gross Density", and to rezone the site from "One-Acre Residential (RA) Zone" to "Half-Acre Residential (RH) Zone" in order to facilitate subdivision of the property into two (2) half-acre residential lots.
- The Proposed lots will be oriented east-west. Driveways from 141 Street will provide access for each Proposed lot.

	Proposed
Lot Area	
Gross/Net Site Area:	4500 square metres
Number of Lots:	2
Unit Density:	1.8 units per acre
Range of Lot Sizes	2,258.6 – 2,259.4 square metres
Range of Lot Widths	25.1 metres
Range of Lot Depths	91.6 metres

Referrals

Engineering: The Engineering Department has no objection to the project

subject to the completion of Engineering servicing requirements as

outlined in Appendix II.

School District: The School District has advised that there will be approximately 2

school-age children generated by this development, of which the

School District has provided the following expected student

enrollment.

1 Elementary student at Chantrell Creek Elementary School

1 Secondary student at Elgin Park Secondary School

(Appendix III)

Parks, Recreation & Culture:

A City Magnolia tree is proposed for removal due to driveway construction. Parks supports the applicant's proposal to retain all other City trees along 141 Street under the proposed development. The project arborist will be required to provide clarification on the use of clear crush and other protective measures to confirm that there are no impacts to City trees.

Sunnyside Acres Urban Forest is the closest active park with amenities including a skate park, sports courts, a bike park, playgrounds, and is 1,475 metres walking distance form the development. Sunnyside Acres Urban Forest is the closest park with natural area and is 350 metres walking distance from the development.

Transportation Considerations

• The applicant will be required to construct the west side of 141 Street along the property frontage at this location.

POLICY & BY-LAW CONSIDERATIONS

Official Community Plan

Land Use Designation

• The property is designated Suburban and located within the Suburban Density Exception Area (maximum 2 upa) in the Official Community Plan (OCP), which limits density to 5 units per hectare (u.p.h.). The proposal has a unit density of 4.4 units per hectare (or 1.8 units per acre), and therefore complies with the property's OCP designation.

Themes/Policies

- The proposed single family residential subdivision is supported by the following OCP policies:
 - o A_{3.5} Support infill development that is appropriate in scale and density to its neighbourhood context that uses compatible design to reinforce neighbourhood character.

The OCP promotes sensitive infill of new housing forms that are complementary to the existing neighbourhood. Half-acre residential lots will result in similar sized homes, streetscape and yard space that fits the suburban character of the existing neighbourhood.

The applicant prepared a building scheme for the proposed subdivision (summarized later in this report), which was based upon a character study of the existing neighbourhood, ensuring new single-family dwellings are of complementary design.

Secondary Plans

Land Use Designation

• The site is designated "One Acre" in the Central Semiahmoo Peninsula Local Area Plan (LAP). Subdivision of the property into two half-acre sized lots would not comply with the existing LAP designation.

Amendment Rationale

• The applicant is proposing an LAP Amendment to redesignate the site from "One Acre" to "Half-Acre Gross Density" and to rezone the site from "One Acre Residential Zone (RA) to "Half-Acre Residential Zone (RH)", to allow subdivision into two (2) half acre residential lots.

Amendment Rationale

- The Proposed lot sizes are 2,258.6 2,259.4 square metres. These lots would be larger than other RH and quarter-acre sized lots in the immediate vicinity.
- There are precedents for the proposed LAP Amendment, including Application Nos. 7917-0419-00, 7919-0107-00, and 7916-0329-00. These applications neighbour the subject property on 141 Street, starting from 2479 141 Street and extending up to 2589 141 Street.
- The proposed development will be subject to the Tier 1 Capital Plan Project CACs, as described in the Community Amenity Contribution section of this report.

Zoning By-law

- The applicant proposes to rezone the subject site from "One-Acre Residential Zone (RA)" to "Half-Acre Residential Zone (RH)".
- The table below provides an analysis of the development proposal in relation to the requirements of the Zoning By-law, including the "Half-Acre Residential Zone (RH)", setbacks and parking requirements.

RH Zone (Part 14)	Permitted and/or	Proposed
	Required	
Unit Density:	5.0 units per hectare	4.4 units per hectare
Yards and Principal Building Setb	acks	
Front Yard (direction):	7.5 metres	7.5 metres
Side Yard (direction):	4.5 metres	4.5 metres
Side Yard Flanking (direction):	7.5 metres	7.5 metres
Rear (direction):	7.5 metres	7.5 metres
Lot Size		
Lot Size:	1,858 square metres	2,258.6 – 2,259.4 square
	1,050 square metres	metres
Lot Width:	30 metres	25.1 metres*
Lot Depth:	30 metres	91.6 metres
Parking (Part 5)	Required	Proposed

RH Zone (Part 14)	Permitted and/or	Proposed
	Required	
Unit Density:	5.0 units per hectare	4.4 units per hectare
Number of Spaces	3	3

^{*}Requires Variance

Lot Width Variance

- The applicant is requesting the following variance:
 - o To reduce the minimum lot width of the RH Zone from 30 metres to 25.1 metres for Proposed lots 1 and 2.
- The proposed subdivision is not possible without a lot width variance, which will result in lots well above the minimum area and lot depth of the "Half Acre Residential Zone (RH)" and continues the development pattern established for this block between 24 Avenue and 26 Avenue.
- There is similar precedent for the proposed variance under multiple adjacent and abutting properties on 141 Street.
- The applicant's arborist report demonstrates that a reduction in lot width will not result in any additional tree removal on the frontage.
- Staff support the requested variance to proceed for consideration.

Lot Grading and Building Scheme

- The applicant retained Tejeshwar Singh of Simplex Consultants Ltd. as the Design Consultant. The Design Consultant conducted a character study of the surrounding homes and based on the findings of the sturdy, proposed a set of building design guidelines (Appendix IV).
- Based on the neighbourhood, the West Coast Modern style is recommended for this site.
 Proposed design restrictions include no basement entry homes and use of stucco, hard plank, brick, and stone as the exterior materials.
- A preliminary lot grading plan, submitted by CitiWest Consulting Ltd., and dated January 2022, has been reviewed by staff and found to be generally acceptable. The applicant does propose in-ground basements. The feasibility of in-ground basements will be confirmed once the City's Engineering Department has reviewed and accepted the applicant's final engineering drawings.

Capital Projects Community Amenity Contributions (CACs)

• On December 16, 2019, Council approved the City's Community Amenity Contribution and Density Bonus Program Update (Corporate Report No. R224; 2019). The intent of that report was to introduce a new City-wide Community Amenity Contribution (CAC) and updated Density Bonus Policy to offset the impacts of growth from development and to provide

additional funding for community capital projects identified in the City's Annual Five-Year Capital Financial Plan.

• The proposed development will be subject to the Tier 1 Capital Plan Project CACs. The contribution will be payable at the rate applicable at the time of Final Subdivision Approval. The current rate is \$4,000 per new lot created.

Affordable Housing Strategy

- On April 9, 2018, Council approved the City's Affordable Housing Strategy (Corporate Report No. Ro66; 2018) requiring that all new rezoning applications for residential development contribute \$1,000 per new unit to support the development of new affordable housing. The funds collected through the Affordable Housing Contribution will be used to purchase land for new affordable rental housing projects.
- The applicant will be required to contribute \$1,000 per new lot to support the development of new affordable housing.

PUBLIC ENGAGEMENT

- Pre-notification letters were sent on December 6, 2021, and the Development Proposal Sign was installed on June 14, 2022. Staff received no responses from neighbouring residents.
- The applicant has demonstrated support for the proposal from some residents in the Central Semiahmoo area. The applicant has conducted a survey on the proposal, gathering 16 signatures in South Surrey.
- Of these 16 signatures, 15 supportive residents were located in the Central Semiahmoo Peninsula LAP. Six (6) signatures were provided from residents on the same block or within a 220 metres distance from the subject property.

TREES

 Morgan Sullivan, ISA Certified Arborist of Diamond Head Consulting prepared an Arborist Assessment for the subject property. The table below provides a summary of the tree retention and removal by tree species:

Table 1: Summary of Tree Preservation by Tree Species:

Tree Species	Existing	Remove	Retain
Deciduous Trees (excluding Alder and Cottonwood Trees)			
Crabapple	1	1	0
Mountain Ash	2	1	1
Bigleaf Maple	2	2	0
Cherry Tree	2	1	1
Magnolia Tree	1	1	0
Coniferous Trees			
True Fir	1	0	1
Douglas Fir	51	21	30

Application No.: 7921-0333-00

Page 10

Total (excluding Alder and Cottonwood Trees)	60	27	33
Total Replacement Trees Proposed (excluding Boulevard Street Trees)		TBD	
Total Retained and Replacement Trees		33	
Contribution to the Green City Program		\$29,700.00	

- The Arborist Assessment states that there are a total of 60 mature trees on the site and no Alder and Cottonwood trees. 12 of the trees are City trees within the boulevard, comprised on 10 Douglas Firs, one True Fir, and one Magnolia Tree.
- It was determined that 33 trees can be retained as part of this development proposal. The proposed tree retention was assessed taking into consideration the location of services, building footprints, road dedication and proposed lot grading. The majority of the trees proposed for removal are in conflict with the building envelope for Proposed lot 1.
- For those trees that cannot be retained, the applicant will be required to plant trees on a 2 to 1 replacement ratio. Parks will require 2 to 1 replacement ratio compensation for the removal of a City Magnolia Tree. This will require a total of 54 replacement trees.
- If no replacement trees can be accommodated on the site, the deficit of 54 replacement trees would require a cash-in-lieu payment of \$29,700.00, representing \$550 per tree for applications received 2021 and after, to the Green City Program, in accordance with the City's Tree Protection By-law.
- In summary, a total of 33 trees are proposed to be retained or replaced on the site with a contribution of \$29,700.00 to the Green City Program.

INFORMATION ATTACHED TO THIS REPORT

The following information is attached to this Report:

Appendix I. Site Plan

Appendix II. Engineering Summary
Appendix III. School District Comments
Appendix IV. Design Guidelines Summary

Appendix V. Summary of Tree Survey and Tree Preservation Appendix VI. Development Variance Permit 7921-0333-00

Appendix VII. LAP Plan Amendment Proposal

approved by Shawn Low

Don Luymes General Manager Planning and Development

JK/ar

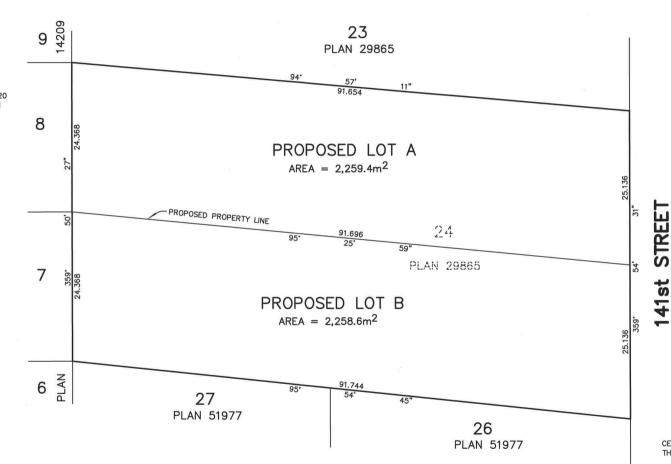
PLAN SHOWING PROPOSED SUBDIVISION OF LOT 24 SECTION 21 TOWNSHIP 1 NWD PLAN 29865

PARCEL IDENTIFIER (PID): 009-137-891

CIVIC ADDRESS #2451 - 141st STREET SURREY, B.C.

LEGEND SCALE 1:400

ALL DISTANCES ARE IN METRES



© COPYRIGHT

MATSON PECK & TOPLISS

SURVEYORS & ENGINEERS

#320 - 11120 HORSESHOE WAY RICHMOND, B.C., V7A 5H7 PH: 604-270-9331 FAX: 604-270-4137

CADFILE: 19472-002-PRO-SUB-000.DWG

NOTE:

ALL DIMENSIONS AND AREAS ON THIS PLAN ARE PRELIMINARY ONLY AND SUBJECT TO REVISION FOLLOW LEGAL BOUNDARY SURVEY.

> J. STEPHEN CAMPBELL B.C. LAND SURVEYOR (#712)

THIS 24TH DAY OF AUGUST, 2021

CERTIFIED CORRECT

S-21-19472-PRO-SUB



INTER-OFFICE MEMO

TO: Manager, Area Planning & Development

- South Surrey Division

Planning and Development Department

FROM: Development Services Manager, Engineering Department

DATE: **January 27, 2022** PROJECT FILE: **7821-0333-00**

RE: Engineering Requirements

Location: 2451 141 St

REZONE/SUBDIVISION

Property and Right-of-Way Requirements

• Register 0.5 m statutory right-of-way (SRW) along 141 Street.

Works and Services

- Construct west side of 141 Street.
- Construct fronting storm sewer to service the proposed development.
- Construct storm, sanitary, and water services to service each lot.
- Construct 6.om concrete driveway for each lot.
- Register applicable legal documents as determined through detailed design.

A Servicing Agreement is required prior to Rezone/Subdivision.

DEVELOPMENT VARIANCE PERMIT

There are no engineering requirements relative to issuance of the Development Variance Permit.

Jeff Pang, P.Eng.

Jeffy lang

Development Services Manager

BD



June 21, 2022

Planning

THE IMPACT ON SCHOOLS

APPLICATION #: 21 0333 00

SUMMARY

The proposed 2 Single family with suites are estimated to have the following impact on the following schools:

Projected enrolment at Surrey School District for this development:

Elementary Students:	1	
Secondary Students:	1	

September 2021 Enrolment/School Capacity

Chantrell Creek Elementary	
Enrolment (K/1-7):	36 K + 292
Operating Capacity (K/1-7)	38 K + 326
Elgin Park Secondary	
Enrolment (8-12):	1301
Capacity (8-12):	1200

Projected population of school-age children for this development:	4
rejected population of strices age time on to: time development	

Population: The projected population of children aged 0-19 Impacted by the development. **Enrolment**: The number of students projected to attend the Surrey School District ONLY.

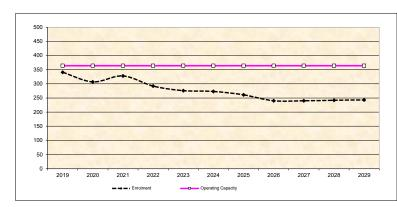
School Enrolment Projections and Planning Update:

The following tables illustrate the enrolment projections (with current/approved ministry capacity) for the elementary and secondary schools serving the proposed development.

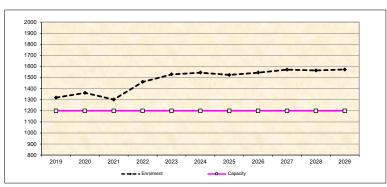
Chantrell Creek Elementary enrollment projections are showing decline in enrolment over the next 10 years. There are no current plans to expand the existing school.

Grandview Heights Secondary opened September 2021; resulting in, significant boundary changes in the South Surrey, White Rock Education Region. All boundary changes are now in effect. As for Elgin Park Secondary, enrolment is expected to modestly grow over the next 10-years as the new boundary changes are intended to move enrolment growth westward towards Elgin Park providing enrolment relief to Semiahmoo and Earl Marriott secondary schools. There are no current plans to expand the Elgin Park Secondary.

Chantrell Creek Elementary



Elgin Park Secondary



^{*} Nominal Capacity is estimated by multiplying the number of enrolling spaces by 25 students.

Maximum operating capacity is estimated by multipying the number of enrolling spaces by 27 students.

BUILDING GUIDELINES SUMMARY

Surrey Project #: 7921-0333-00

Project Location: 2451 141 Street, Surrey, BC

Design Consultant: Simplex Consultants Ltd., (Tejeshwar Singh, b.t.arch, AScT, CRD,

at.aibc)

This building scheme draft is proposed for the above noted project and has been filed with the *City* Clerk. Below is the Residential Character Study and the Design Guidelines summary which highlights the important features and forms the basis of the draft Building Scheme.

1. Residential Character

1.1 General Description of the Existing and/or Emerging Residential Character of the Subject Site:

The area surrounding the subject property consists of a mixture of large estates, some that are approximately 10-15 years ago along with some that are newly constructed. The style of the homes in the area "traditional west coast" and "west coast modern" which range from 8000sf up to 10,000 sf.

Homes in the neighborhood include the following:

• The majority of homes are large estates which are approximately 1-15 years old "west coast modern" and "traditional west coast" style homes with mid-scale massing characteristics. These homes have various roof pitches from 4:12 roofs up to 12:12 slope roofs with one to two street facing feature projections. Roof surfaces are either "shake profile" concrete tiles or asphalt shingles and the cladding is primarily stucco or hardi with stone or brick accents.

1.2 Features of the Existing and Surrounding Dwelling Homes Significant to the Proposed Building Scheme:

- 1) Context styles of homes for the proposed building scheme are "West Coast Modern".
- 2) All context homes are 2 or 3 storey homes.
- 3) Front entrances are 1 storey in height.
- 4) Massing: Old homes are mostly west coast modern context.
- 5) Exterior cladding: variation of wall cladding materials allows for a wide range of selection for cladding.
- 6) Roof surface: variation of roofing materials allows for a wide range of selection for roofing.

7) The minimum roof can be 4:12 and maximum pitch 12:12.

Dwelling Types/Locations: 2 or 3 storey split levels.

Exterior Treatment Context homes are clad in stucco,

/Materials: and have a stone or brick accent veneer.

Roof Pitch and Materials: A variety of roofing products have been used, and a variety

could be permitted.

Window/Door Details: Rectangle or arched.

Streetscape: The neighborhood is fairly new with a similar character within each

dwelling. Homes include West Coast Modern style 2 and 3 storey homes that meet modern massing design, modern trim and detailing standards, and modern roofing and construction materials standards. Landscapes range from "modest old urban" to "moderate modern"

urban".

2. Proposed Design Guidelines

2.1 Proposed Design Solutions:

Dwelling Types/Location: 2 storey or 3 storey split levels.

Interfacing Treatment with existing dwellings

Strong relationship with neighboring "context homes" including new homes will be of a similar home type and size. Similar massing characteristics, roof types, roof pitches, roofing materials, and siding materials.

Restrictions on Dwellings No basement entry homes.

Exterior Materials: Stucco, Hardiplank, Brick, and Stone.

Colours: "Natural" colours such as browns, greens, clays, and

other earth-tones, and "Neutral" colors such as grey, white, and cream are permitted. "Primary" colors in subdued tones such as navy blue, or forest green can be considered as approved by the consultant. Colours such as pink, rose, peach, salmon are not permitted.

Roof Pitch: Minimum roof can be 4:12 and maximum 12:12.

Roof Materials: Shake profile concrete roof tiles, and shake profile asphalt

shingles with a raised ridge caps are permitted in Grey,

Brown, or Black.

In-ground basements: Permitted subject to determination that service invert

locations are sufficiently below grade. Basements will appear

underground from the front.

Landscaping: Landscaping: Moderate modem urban standard: Tree

planting as specified on Tree Replacement Plan plus minimum 40 shrubs of a minimum 5 gallon pot size. Sod from street to face of home. Driveways: exposed aggregate, interlocking masonry pavers, stamped concrete, or

"broom" or "brush-finished" concrete.

Tree Planting Deposit: \$1,000 (to developer)

- 50% will be refunded after inspection by developer

- Remaining 50% one year after completion of

construction

Compliance Deposit: \$5,000 (to developer)

Summary prepared and submitted by:Simplex Consultants Ltd.

Date: February 26, 2022

Reviewed and Approved by:Tejeshwar Singh, b.t.arch, AScT, CRD, at.aibc

Date: February 26, 2022

4.0 Tree Preservation Summary

Table 2: City of Surrey tree preservation summary table for on-site and off-site trees, including the number of replacement trees proposed.

Surrey Project Number

Site Address 2451 141 Street

Registered Arborist Morgan Sullivan

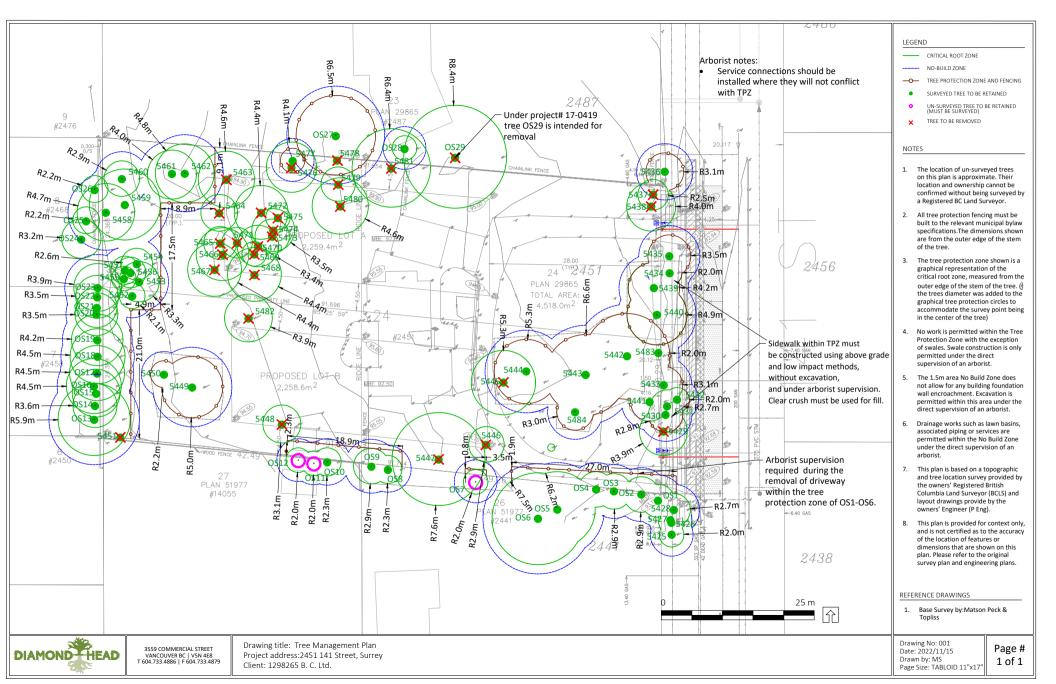
On-Site Trees	Number of Trees
Protected Trees Identified	60
(On-site and shared trees, including trees within boulevards and proposed streets and lanes, but excluding trees in proposed open space or riparian areas)	
Protected Trees to be Removed	27
Protected Trees to be Retained	33
(excluding trees within proposed open space or riparian areas)	
Total Replacement Trees Required:	54
- Alder & Cottonwood Trees Requiring 1 to 1 Replacement Ratio	54
0 X one (1) = 0	
- All other Trees Requiring 2 to 1 Replacement Ratio	
27 X two (2) = 54	
Replacement Trees Proposed	0
Replacement Trees in Deficit	To be determined
Protected Trees to be Retained in Proposed Open Space / Riparian Areas	0

Off-Site Trees	Number of Trees
Protected Off-Site Trees to be Removed	1
Total Replacement Trees Required: - Alder & Cottonwood Trees Requiring 1 to 1 Replacement Ratio	2
X one (1) = 0 - All other Trees Requiring 2 to 1 Replacement Ratio 1 X two (2) = 2	
Replacement Trees Proposed	0
Replacement Trees in Deficit	To be determined

Summary, report and plan prepared and submitted by

November 15, 2022

Signature of Arborist Date



CITY OF SURREY

(the "City")

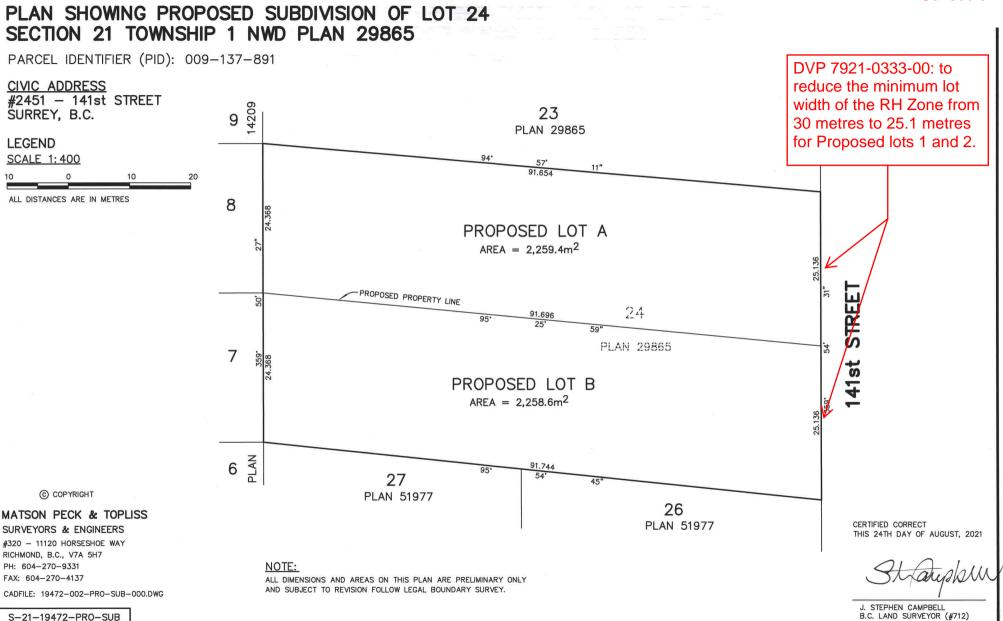
DEVELOPMENT VARIANCE PERMIT

NO · 7021-0222-00

Issued	То:	140 7921-0333-00		
Addres	ss of O	wner:		
1.	statut	levelopment variance permit is issued subject to compliance by the Owner with all es, by-laws, orders, regulations or agreements, except as specifically varied by this opment variance permit.		
2.	witho	is development variance permit applies to that real property including land with or thout improvements located within the City of Surrey, with the legal description and ric address as follows:		
	LOT	Parcel Identifier: 009-137-891 24 SECTION 21 TOWNSHIP 1 NEW WESTMINSTER DISTRICT PLAN 29865 2451 141 Street		
		(the "Land")		
3.	(a)	As the legal description of the Land is to change, the City Clerk is directed to insert the new legal description for the Land once titles have been issued, as follows:		
		Parcel Identifier:		
	(b)	If the civic address changes, the City Clerk is directed to insert the new civic addresses for the Land, as follows:		
4	Surray	Zoning By-law 1002. No. 12000, as amended is varied as follows:		

- Surrey Zoning By-law, 1993, No. 12000, as amended is varied as follows:
 - o to reduce the minimum lot width of the RH Zone from 30 metres to 25.1 metres for Proposed lots 1 and 2.

5.	This development variance permit applies to only the <u>portion of the Land</u> shown on Schedule A which is attached hereto and forms part of this development variance permit.			
6.	The Land shall be developed strictly in accordance with the terms and conditions and provisions of this development variance permit.			
7-	This development variance permit shall lapse unless the subdivision, as conceptually shown on Schedule A which is attached hereto and forms part of this development variance permit, is registered in the New Westminster Land Title Office within three (3) years after the date this development variance permit is issued.			
8.	The terms of this development variance permit or any amendment to it, are binding on all persons who acquire an interest in the Land.			
9.	This development variance permit is not a building permit.			
	ORIZING RESOLUTION PASSED BY THE CO D THIS DAY OF , 20 .	UNCIL, THE DAY OF , 20 .		
		Mayor – Brenda Locke		
		City Clerk – Jennifer Ficocelli		



City of Surrey Mapping Online System

